



Kingston Storm and Flood Emergency Plan

A Sub-Plan of the Municipal Emergency Management Plan

For City of Kingston Council
And
VICSES Units Chelsea and Moorabbin

Version 6 September 2017







Table of Contents

DISTRIB	UTION LISTV
DOCUME	ENT TRANSMITTAL FORM / AMENDMENT CERTIFICATEVI
LIST OF	ABBREVIATIONS & ACRONYMSVII
PART 1.	INTRODUCTION 1
1.1	MUNICIPAL ENDORSEMENT
1.2	THE MUNICIPALITY
1.3	PURPOSE AND SCOPE OF THIS FLOOD EMERGENCY PLAN
1.4	MUNICIPAL FLOOD PLANNING COMMITTEE (MFPC)
1.5	RESPONSIBILITY FOR PLANNING, REVIEW & MAINTENANCE OF THIS PLAN
1.6	ENDORSEMENT OF THE PLAN 3
PART 2.	PREVENTION / PREPAREDNESS ARRANGEMENTS 4
2.1	COMMUNITY AWARENESS FOR ALL TYPES OF FLOODING
2.2	STRUCTURAL FLOOD MITIGATION MEASURES
2.3	NON-STRUCTURAL FLOOD MITIGATION MEASURES
2.3.1	Exercising the Plan4
2.3.2	Plood Warning4
2.3.3	B Flood Wardens4
PART 3.	RESPONSE ARRANGEMENTS5
3.1	Introduction
3.1.1	Activation of Response5
3.1.2	Responsibilities
3.1.3	Municipal Emergency Coordination Centre (MECC)5
3.1.4	Escalation5
3.2	STRATEGIC CONTROL PRIORITIES
3.3	COMMAND, CONTROL & COORDINATION
3.3.1	Control6
3.3.2	Incident Controller (IC)
3.3.3	3 Incident Control Centre (ICC)
3.3.4	Divisions and Sectors
3.3.5	5 Incident Management Team (IMT)7
3.3.6	S Emergency Management Team (EMT)7

	3.3.7	On Receipt of a Flood Watch / Severe Weather Warning	8
	3.3.8	On Receipt of the First and Subsequent Flood Warnings	8
3	.4	COMMUNITY INFORMATION AND WARNINGS	9
3	.5	Media Communication	10
3	.6	RAPID IMPACT ASSESSMENT	10
3	.7	PRELIMINARY DEPLOYMENTS	10
3	.8	RESPONSE TO FLASH FLOODING	10
3	.9	EVACUATION	11
3	.10	FLOOD RESCUE	11
3	.11	AIRCRAFT MANAGEMENT	11
3	.12	RESUPPLY	12
3	.13	ESSENTIAL COMMUNITY INFRASTRUCTURE AND PROPERTY PROTECTION	12
3	.14	DISRUPTION TO SERVICES	12
3	.15	ROAD CLOSURES	13
3	.16	DAM FAILURE	13
3	.17	Waste Water related Public Health Issues and Critical Sewerage Assets	13
3	.18	AFTER ACTION REVIEW	13
PAF	RT 4.	EMERGENCY RELIEF AND RECOVERY ARRANGEMENTS	14
4	.1	GENERAL	14
4	.2	EMERGENCY RELIEF	14
4	.3	ANIMAL WELFARE	14
4	.4	TRANSITION FROM RESPONSE TO RECOVERY	14
APF	PEND	IX A - FLOOD THREATS FOR CITY OF KINGSTON	15
APF	PEND	IX B - TYPICAL FLOOD PEAK TRAVEL TIMES	26
APF	PEND	IX C1 – MOORABBIN MAIN DRAIN FLOOD EMERGENCY PLAN	27
APF	PEND	IX C2 – HEATHERTON MAIN DRAIN FLOOD EMERGENCY PLAN	36
APF	PEND	IX C3 – PARKERS ROAD MAIN DRAIN FLOOD EMERGENCY PLAN	67
APF	PEND	IX C4 – MORDIALLOC SETTLEMENT DRAIN FLOOD EMERGENCY PLAN	93
APF	PEND	IX C5 – MORDIALLOC CREEK, WATERWAYS & DINGLEY DRAIN FLOOD EMERGENCY PLAN	117
APF	PEND	IX C6 – CENTRE SWAMP DRAIN FLOOD EMERGENCY PLAN	129
APF	PEND	IX C7 – PATTERSON LAKES FLOOD EMERGENCY PLAN	146
APF	PEND	IX D - FLOOD EVACUATION ARRANGEMENTS	165

APPENDIX E - FLOOD WARNING SYSTEMS		
APPENDIX F - MAPS	170	
CITY OF KINGSTON MUNICIPAL MAPS (SOURCED MELBOURNE WATER GIS)	171	
FLOOD EXTENT MAPS (SOURCED MELBOURNE WATER GIS)	173	
APPENDIX G - CATCHMENT SCHEMATICS	191	

Distribution List

Copy No.	Issue To:	Date	
NO.	Name	Organisation	
Original	MEMP Committee Executive Officer	Kingston City Council	
1	Council Office Copy	Kingston City Council	
2	MEMP Committee Chairman	Kingston City Council	
3	MERO	Kingston City Council	
4	Deputy MERO	Kingston City Council	
5	MRM	Kingston City Council	
6	MERC	Victoria Police	
7	RERC	Victoria Police	
8	REMI	Victoria Police	
9	Deputy MERC	Victoria Police	
10	ROEM	VICSES Central RHQ	
11	Controller	VICSES Chelsea Unit	
12	Controller	VICSES Moorabbin Unit	
13	Team leader Hydrology & Flood Warnings	Melbourne Water	
14	Flood Warning Manager	Bureau of Meteorology (Flood warning)	
15	Regional Emergency Management Officer	VicRoads	
16	MFESB Commander	Southern Zone	
17	Operations Officer	CFA - District 8 Headquarters	
18	EM Unit	Ambulance Victoria	
19	Emergency Management Officer	Dept. of Education (DEECD)	
20	Emergency Management Coordinator	Dept. of Human Services	
21	ICCs – Mulgrave, Sunshine	VICSES	

Document Transmittal Form / Amendment Certificate

This Municipal Flood Emergency Plan (MFEP) will be amended, maintained and distributed as required by VICSES in consultation with City of Kingston.

Suggestions for amendments to this Plan should be forwarded to VICSES Regional Office Unit 6, 3-5 Gilda Court Mulgrave Vic 3170.

Amendments listed below have been included in this Plan and promulgated to all registered copyholders.

Amendment Number	Date of Amendment	Amendment Entered By	Summary of Amendment
1 st Draft			
Version 1	1/8/2011		Template Update
Version 2	20/8/2012		Maps and Command & Control Updated
Final Version	1/5/2013		Final Version
Version 4	07/07/2014	Ross Butler	Appendix A, B, C, F & G Updated
Version 5	28/10/2014	Ross Butler	Mapping Updated following Melb Water modelling revision
Version 6	Sept 2017	Ross Butler	Appendix A, B, C, F & G Updated

This Plan will be maintained on the City of Kingston Website as a sub plan of the MEMP.

List of Abbreviations & Acronyms

The following abbreviations and acronyms are used in the Plan:

AEP	Annual Exceedance Probability
AHD	Australian Height Datum (the height of a location above mean sea level in metres)
AIIMS	Australasian Inter-service Incident Management System
AoCC	Area of Operations Control Centre / Command Centre
ARI	Average Recurrence Interval
ARMCANZ	Agricultural & Resource Management Council of Australia & New Zealand
AV	Ambulance Victoria
BoM	Bureau of Meteorology
CEO	Chief Executive Officer
CERM	Community Emergency Risk Management
CFA	Country Fire Authority
СМА	Catchment Management Authority
RERC	Regional Emergency Response Coordinator
RERCC	Regional Emergency Response Coordination Centre
DHHS	Department of Health and Human Services
DEDJTR	Department of Economic Development, Jobs, Transport and Resource
Dol	Department of Infrastructure
DELWP	Department of Environment, Land, Water and Planning
EMMV	Emergency Management Manual Victoria
EMT	Emergency Management Team
EO	Executive Officer
FO	Floodway Overlay
FWS	Flood Warning System
FZ	Floodway Zone
IC	Incident Controller
ICC	Incident Control Centre
IMT	Incident Management Team
IMS	Incident Management System
EMLO	Emergency Management Liaison Officer
LSIO	Land Subject to Inundation Overlay
MECC	Municipal Emergency Coordination Centre
MEMP	Municipal Emergency Management Plan
MEMPC	Municipal Emergency Management Planning Committee
MERC	Municipal Emergency Response Coordinator
MERO	Municipal Emergency Resource Officer
MFB	Metropolitan Fire and Emergency Services Board
MRM	Municipal Recovery Manager
PMF	Probable Maximum Flood
RCC	Regional Control Centre
RDO	Regional Duty Officer
SBO	Special Building Overlay
SCC	State Control Centre
SEWS	Standard Emergency Warning System
SHERP	State Health Emergency Response Plan
SOP	Standard Operating Procedure
VicPol	Victoria Police
VICSES	Victoria State Emergency Service

Part 1. INTRODUCTION

1.1 Municipal Endorsement

This Municipal Flood Emergency Plan (MFEP) has been prepared by Kingston City Council and with the authority of the MEMPC pursuant to Section 20 of the Emergency Management Act 1986 (as amended).

This MFEP is a sub plan to the City of Kingston Municipal Emergency Management Plan (MEMP), is consistent with the Emergency Management Manual Victoria (EMMV) and the Victoria Flood Management Strategy (DNRE, 1998a), and takes into account the outcomes of the Community Emergency Risk Management (CERM) process undertaken by the Municipal Emergency Management Planning Committee (MEMPC).

The Municipal Flood Emergency Plan is consistent with the Regional Flood Emergency Plan and the State Flood Emergency Plan.

This Municipal Flood Emergency Plan is a result of the cooperative efforts of the City of Kingston Flood Planning Committee (MFPC) and its member agencies.

This Plan is endorsed by the City of Kingston MEMPC as a sub-plan to the MEMP.

Endorsement

Peter Bain	Date
MERO – Kingston City Council	
Ray Jasper	Date
Regional Manager – VICSES Central Region	2 3.13

1.2 The Municipality

An outline of City of Kingston in terms of its location, demography and other general matters is provided in the MEMP. An outline of the flood threat is provided in Appendix A of this Plan.

1.3 Purpose and Scope of this Flood Emergency Plan

The purpose of this MFEP is to detail arrangements agreed for the planning, preparedness/prevention, response and recovery from flood incidents within City of Kingston.

As such, the scope of the Plan is to:

- Identify the Flood Risk to City of Kingston;
- Support the implementation of measures to minimise the causes and impacts of flood incidents within City of Kingston;
- Detail Response and Recovery arrangements including preparedness, Incident Management, Command and Control;
- Identify linkages with Local, Regional and State emergency and wider planning arrangements with specific emphasis on those relevant to flood.

1.4 Municipal Flood Planning Committee (MFPC)

Membership of the City of Kingston Flood Planning Committee (MFPC) will comprise of the following representatives from the following agencies and organisations:

- VICSES (i.e. Unit Controller & Regional Officer Emergency Management)
- City of Kingston,
- Victoria Police (i.e. Municipal Emergency Response Co-ordinator) (MERC),
- Catchment Management Authority,
- Department of Health (DH) as required,
- Department of Human Services (DHS) as required,
- Department of Sustainability and Environment (DSE) as required,
- Water Authorities as required,
- Bureau of Meteorology as required,
- Local community representatives and
- Other agencies as required

1.5 Responsibility for Planning, Review & Maintenance of this Plan

This Municipal Flood Emergency Plan must be maintained in order to remain effective.

VICSES through the Flood Planning Committee has responsibility for preparing, reviewing, maintaining and distributing this plan.

The MFPC will meet at least once per year.

The plans should be reviewed:

- Following any new flood study;
- Change in non-structural and/or structural flood mitigation measures;

- After the occurrence of a significant flood event within the Municipality to review and where necessary amend arrangements and information contained in this Plan.

1.6 Endorsement of the Plan

The MFEP will be circulated to MFPC members (if formed – else the MEMPC) to seeking acceptance of the draft plan.

Upon acceptance, the plan is forwarded to the MEMPC for endorsement with the recommendation to include the MFEP as a sub-plan of the MEMPlan.

Part 2. PREVENTION / PREPAREDNESS ARRANGEMENTS

2.1 Community Awareness for all Types of Flooding

Details of this MFEP will be released to the community through local media, the FloodSafe program, websites (VICSES and the Municipality) upon formal adoption by City of Kingston.

VICSES with the support of City of Kingston and Melbourne Water will coordinate community education programs for flooding within the council area. E.g. FloodSafe / StormSafe.

A Community Education Plan (CEP) to support this plan will be developed in conjunction with VICSES local Units. VICSES local units will lead the delivery of the CEP with support from Kingston City Council and VICSES Regions.

2.2 Structural Flood Mitigation Measures

The following summary of structural flood mitigation measures exist within the Council area:

Levees within the City of Kingston are:

Located along both sides of the Patterson River at a height of 6 metres Wells Road end and 4 metres at the bay end.

The Railway Line forms a levee from Mordialloc to Carrum at a height of 7 metres.

The Wells Road Levee at a height of 1.55 metres extends from Mordialloc to Patterson lakes.

- Retarding Basins within the City of Kingston are located in the suburbs of Moorabbin, Bonbeach, Clayton South, Heatherton, Highett, Mentone and Mordialloc.
- Flood gates are located at Patterson Lakes Inner Harbour Marina, Patterson Lakes Marina and the Patterson Lakes Whalers Cove Marina.

Refer to appendix C for detailed information of structural flood mitigation measures.

2.3 Non-structural Flood Mitigation Measures

2.3.1 Exercising the Plan

Arrangements for exercising this Plan will be at the discretion of the MEMPC. This Plan should be regularly exercised, preferably on an annual basis. Refer to section 4.7 of the EMMV for guidance.

2.3.2 Flood Warning

Arrangements for flood warning are contained within the State Flood Emergency Plan and the EMMV (Part 3.7) and on the BoM website.

Specific details of local flood warning system arrangements are provided in appendix E.

2.3.3 Flood Wardens

Flood Wardens provide a means of gathering information in real time on flood behaviour along a stream system, and a network for the distribution of community information and warnings to the community along the stream system.

The following arrangements for Flood Wardens have been established:

No Flood wardens have been established in the City of Kingston.

Part 3. RESPONSE ARRANGEMENTS

3.1 Introduction

3.1.1 Activation of Response

Flood response arrangements may be activated by the Regional Duty Officer (RDO) VICSES Metro Region or Incident Controller.

The Incident Controller/RDO VICSES will activate agencies as required and documented in the State Flood Emergency Plan.

3.1.2 Responsibilities

There are a number of agencies with specific roles that will act in support of VICSES and provide support to the community in the event of a serious flood within City of Kingston. These agencies will be engaged through the EMT.

The general roles and responsibilities of supporting agencies are as agreed within the City of Kingston MEMP, EMMV (Part 7 'Emergency Management Agency Roles'), State Flood Emergency Plan and Regional Flood Emergency Plan.

3.1.3 Municipal Emergency Coordination Centre (MECC)

Liaison with the MECC will be through the established Division/Sector Command and through Municipal involvement in the Incident EMT, in particular the Municipal Emergency Response Coordinator (MERC). The VICSES RDO / ICC will liaise with the MECC directly if no Division/Sector Command is established.

The function, location, establishment and operation of the MECC will be as detailed in the City of Kingston MEMP.

3.1.4 Escalation

Most flood incidents are of local concern and an appropriate response can usually be coordinated using local resources. However, when these resources are exhausted, the State's arrangements provide for further resources to be made available, firstly from neighbouring Municipalities (on a regional basis) and then on a State-wide basis.

Resourcing and event escalation arrangements are described in the EMMV ('State Emergency Response Plan' – section 3.5).

3.2 Strategic Control Priorities

To provide guidance to the Incident Management Team (IMT), the following strategic control priorities shall form the basis of incident action planning processes:

- 1. Protection and preservation of life is paramount this includes:
 - a. Safety of emergency services personnel, and;
 - b. Safety of community members including vulnerable community members and visitors/tourist located within the incident area.
- Issuing of community information and community warnings detailing incident information that is timely, relevant and tailored to assist community members make informed decisions about their safety.;
- Protection of critical infrastructure and community assets that supports community resilience;
- 4. Protection of residential property as a place of primary residence;
- 5. Protection of assets supporting individual livelihoods and economic production that supports individual and community financial sustainability
- 6. Protection of environmental and conservation values that considers the cultural, biodiversity, and social values of the environment;

Circumstances may arise where the Incident Controller is required to vary these priorities, with the exception being that the protection of life should remain the highest. This shall be done in consultation with the State Controller and relevant stakeholders based on sound incident predictions and risk assessments.

3.3 Command, Control & Coordination

The Command, Control and Coordination arrangements in this Municipal Flood Emergency Plan must be consistent with those detailed in State and Regional Flood Emergency Plans. For further information, refer to sections 3.4, 3.5 & 3.6 of the EMMV.

The specific details of the Command, Control and Coordination arrangements for this plan are to be provided in Appendix C.

3.3.1 Control

Functions 5(a) and 5(c) at Part 2 of the Victoria State Emergency Service Act 1986 (as amended) detail the authority for VICSES to plan for and respond to flood.

Part 7.1 of the EMMV prepared under the *Emergency Management Act 1986 (as amended)*, identifies VICSES as the Control Agency for flood. It identifies DSE as the Control Agency responsible for "dam safety, water and sewerage asset related incidents" and other emergencies

All flood response activities within City of Kingston including those arising from a dam failure or retarding basin / levee bank failure incident will therefore be under the control of the appointed Incident Controller, or his / her delegated representative.

3.3.2 Incident Controller (IC)

An Incident Controller (IC) will be appointed by the VICSES (as the Control Agency) to command and control available resources in response to a flood event on the advice of the Bureau of Meteorology (or other reliable source) that a flood event will occur or is occurring. The Incident Controller responsibilities are as defined in Part 3.5 of the EMMV

3.3.3 Incident Control Centre (ICC)

As required, the Incident Controller will establish an Incident Control Centre (ICC) from which to initiate incident response command and control functions. The decision as to if and when the ICC should be activated, rests with the Control Agency (i.e. VICSES).

Pre-determined Incident Control Centre locations are

- Mulgrave ICC
- Sunshine ICC

3.3.4 Divisions and Sectors

To ensure that effective Command and Control are in place, the Incident Controller may establish Divisions and Sectors depending upon the complexity of the event and resource capacities.

The following Sectors may be established to assist with the management of flooding within the Municipality:

Chelsea Unit: Bonbeach Reserve Scotch Parade Bonbeach

Currently the following locations have been identified as possible Divisional Command Points for events within the City of Monash Municipality.

Knox SES LHQ Lewis Road, Knox

Boronia CFA 300 Boronia Road, Boronia

Glen Eira SES 92 Bignell Road, Bentleigh East

Note: Another project is running concurrently that seeks to identify suitable locations in to the future for Division Command locations & Sector Command location points, which may see this location change.

3.3.5 Incident Management Team (IMT)

The Incident Controller will form an Incident Management Team (IMT).

Refer to 3.5 of the EMMV for guidance on IMTs and Incident Management Systems (IMSs).

3.3.6 Emergency Management Team (EMT)

The Incident Controller will establish a multi-agency Emergency Management Team (EMT) to assist the flood response. The EMT will consist of key personnel (with appropriate authority) from stakeholder agencies and relevant organisations who need to be informed of strategic issues related to incident control and who are able to provide high level strategic guidance and policy advice to the Incident Controller for consideration in developing incident management strategies.

City of Kingston Flood Emergency Plan – A Sub-Plan of the MEMP Version 6 September 2017

Organisations, including City of Kingston, required within the EMT will provide an Emergency Management Liaison Officer (EMLO) to the ICC if and as required as well as other staff and / or resources identified as being necessary, within the capacity of the organisation.

Refer to 3.5 of the EMMV for guidance on EMTs.

3.3.7 On Receipt of a Flood Watch / Severe Weather Warning

Incident Controller or VICSES RDO (until an incident controller is appointed) will undertake actions as defined within the flood intelligence cards (appendix C). General considerations by the Incident Controller/VICSES RDO will be as follows:

- Review flood intelligence to assess likely flood consequences
- Monitor weather and flood information www.bom.gov.au
- Assess Command and Control requirements.
- Review local resources and consider needs for further resources regarding personnel, property protection, flood rescue and air support
- Notify and brief appropriate officers. This includes Regional Control Centre (RCC) (if established), State Control Centre (SCC) (if established), Council, other emergency services through the EMT.
- Assess ICC readiness (including staffing of IMT and EMT) and open if required
- Ensure flood bulletins and community information are prepared and issued to the community
- Monitor watercourses and undertake reconnaissance of low-lying areas
- Develop media and community information management strategy
- Ensure flood mitigation works are being checked by owners
- Develop and issue incident action plan, if required
- Develop and issue situation report, if required

3.3.8 On Receipt of the First and Subsequent Flood Warnings

Incident Controller/VICSES RDO (until an incident controller is appointed) will undertake actions as defined within the flood intelligence cards (appendix C). General considerations by the Incident Controller/VICSES RDO will be as follows:

- Develop an appreciation of current flood levels and predicted levels. Are floodwaters, rising, peaking or falling?
- Review flood intelligence to assess likely flood consequences. Consider:
 - What areas may be at risk of inundation
 - What areas maybe at risk of isolation
 - What areas maybe at risk of indirect affects as a consequence of power, gas, water, telephone, sewerage, health, transport or emergency service infrastructure interruption
 - The characteristics of the populations at risk
- Determine what the at-risk community need to know and do as the flood develops.
- Warn the at-risk community including ensuring that an appropriate warning and community information strategy is implemented including details of:

- The current flood situation
- Flood predictions
- What the consequences of predicted levels may be
- Public safety advice
- Who to contact for further information
- Who to contact for emergency assistance
- Liaise with relevant asset owners as appropriate (i.e. water and power utilities)
- Implement response strategies as required based upon flood consequence assessment.
- Continue to monitor the flood situation www.bom.gov.au/vic/flood/
- Continue to conduct reconnaissance of low-lying areas

3.4 Community Information and Warnings

Guidelines for the distribution of community information and warnings are contained in the State Flood Emergency Plan.

Community information and warnings communication methods available include:

- Emergency Alert;
- Phone messages (including SMS);
- Radio and Television;
- Two-way radio;
- Mobile and fixed public address systems;
- Sirens;
- Verbal Messages (i.e. Doorknocking);
- Agency Websites;
- VICSES Flood Storm Information Line;
- Variable Message Signs (i.e. road signs);
- Community meetings;
- Newspapers;
- Email;
- Telephone trees;
- Community Flood Wardens;
- Fax Stream:
- Newsletters;
- Letter drops;
- Social media and/or social networking sites (i.e. twitter and/or facebook).

Refer to Appendix C and E for the specific details of how community information and warnings are to be provided.

The release of flood bulletins and information with regard to response activities at the time of a flood event is the responsibility of VICSES, as the Control Agency.

Council has the responsibility to assist VICSES to warn individuals within the community including activation of flood warning systems, where they exist. Responsibility for public information, including media briefings, rest with VICSES as the Control Agency.

Other agencies such as CFA, DSE and VICPOL may be requested to assist VICSES with the communication of community flood warnings.

In cases where severe flash flooding is predicted, dam failure is likely or flooding necessitating evacuation of communities is predicted, the Incident Controller may consider the use of the Emergency Alert System and Standard Emergency Warning System (SEWS).

DH will coordinate information regarding public health and safety precautions.

3.5 Media Communication

The Incident Controller through the Information Unit established at the ICC will manage Media communication. If the ICC is not established the RDO will manage all media communication.

3.6 Rapid impact assessment

A rapid impact assessment can be conducted in accordance with part 3 of the EMMV to assess and record the extent and nature of damage caused by flooding. This information may then be used to provide the basis for further needs assessment and recovery planning by DHS and recovery agencies.

3.7 Preliminary Deployments

When flooding is expected to be severe enough to cut access to towns, suburbs and/or communities the Incident Controller will consult with relevant agencies to ensure that resources are in place if required to provide emergency response. These resources might include emergency service personnel, food items and non-food items such as medical supplies, shelter, assembly areas, relief centres etc.

3.8 Response to Flash Flooding

Emergency management response to flash flooding should be consistent with the guideline for the emergency management of flash flooding contained within the State Flood Emergency Plan

When conducting pre-event planning for flash floods the following steps should be followed, and in the order as given:

- 1. Determine if there are barriers to evacuation by considering warning time, safe routes, resources available and etc:
- 2. If evacuation is possible, then evacuation should be the adopted strategy and it must be supported by a public information capability and a rescue contingency plan;
- 3. Where its is likely people will become trapped by floodwaters due to limited evacuation options safety advice needs to be provided to people at risk advising them not to attempt to flee by entering floodwater if they become trapped, and that it may be safer to seek the highest point within the building and to telephone 000 if they require rescue. This advice needs to be provided even when evacuation may be possible, due the likelihood that not all community members will evacuate.
- 4. For buildings known to be structurally un-suitable an earlier evacuation trigger will need to be established (return to step 1 of this cycle).

5. If an earlier evacuation is not possible then specific preparations must be made to rescue occupants trapped in structurally unsuitable buildings either pre-emptively or as those people call for help.

During a flash flood it will often be difficult, due the rapid development of flooding, to establish evacuation (relief) centres ahead of actually triggering the evacuation as is normal practice but this is insufficient justification for not adopting evacuation.

Refer to appendix C for response arrangements for flash flood events. Refer VicRoads Website for road closures http://alerts.vicroads.vic.gov.au

3.9 Evacuation

The decision to recommend or warn people to prepare to evacuate or to evacuate immediately rests with the Incident Controller.

Once the decision is made VicPol are responsible for the management of the evacuation process where possible. VICSES and other agencies will assist where practical. VICSES is responsible for the development and communication of evacuation warnings.

VicPol and/or Australian Red Cross may take on the responsibility of registering people affected by a flood emergency including those who have been evacuated.

Refer to section 3.8 of the EMMV and the Evacuation Guidelines for guidance of evacuations for flood emergencies.

Refer to Appendix C of this Plan for detailed evacuation arrangements for City of Kingston.

3.10 Flood Rescue

VicPol as the designated Control Agency for water rescue, coordinates rescues undertaken during flood events.

In order to activate water rescue services, VicSES as a Control Agency for overall flood response, will identify areas at risk of requiring rescue and notify the Officer in Charge of the Water Police Search and Rescue Squad to request pre-deployment of rescue resources to those areas.

In conducting rescues VicPol may require the assistance of appropriately trained and equipped personnel. In these circumstances, appropriately trained and equipped VicSES units or other agencies may carry out rescues.

Rescue operations may be undertaken where voluntary evacuation is not possible, has failed or is considered too dangerous for an at-risk person or community. An assessment of available flood rescue resources (if not already done prior to the event) should be undertaken prior to the commencement of Rescue operations.

3.11 Aircraft Management

Aircraft can be used for a variety of purposes during flood operations including evacuation, resupply, reconnaissance, intelligence gathering and emergency travel.

Air support operations will be conducted under the control of the Incident Controller.

The Incident Controller may request aircraft support through the State Air Desk located at the State Control Centre will establish priorities.

Suitable airbase facilities are located at:

Moorabbin Airport

3.12 Resupply

Communities, neighbourhoods or households can become isolated during floods as a consequence of road closures or damage to roads, bridges and causeways. Under such circumstances, the need may arise to resupply isolated communities/properties with essential items.

When predictions/intelligence indicates that communities, neighbourhoods and/or households may become isolated, VICSES will advise businesses and/or households that they should stock up on essential items.

After the impact, VICSES can support isolated communities through assisting with the transport of essential items to isolated communities and assisting with logistics functions.

Resupply operations are to be included as part of the emergency relief arrangements with VICSES working with the relief agencies to service communities that are isolated.

3.13 Essential Community Infrastructure and Property Protection

Essential Community Infrastructure and Property (e.g. residences, businesses, roads, power supply etc.) may be affected in the event of a flood.

The Kingston City Council maintains no stock of sandbags; supplies are available through the VICSES Regional Headquarters. The Incident Controller will determine the priorities related the use of sandbags, which will be consistent with the strategic priorities.

If VICSES sandbags are becoming limited in supply, then priority will be given to protection of Essential Community Infrastructure. Other high priorities may include for example the protection of historical buildings.

Property may be protected by:

- Sandbagging to minimise entry of water into buildings
- Encouraging businesses and households to lift or move contents
- Construction of temporary levees in consultation with the CMA, LGA and VICPOL and within appropriate approval frameworks.

The Incident Controller will ensure that owners of Essential Community Infrastructure are kept advised of the flood situation. Essential Community Infrastructure providers must keep the Incident Controller informed of their status and ongoing ability to provide services.

Refer to Appendix C for further specific details of essential infrastructure requiring protection. Sandbag collection points will only be established as needed.

The Incident Controller will ensure that owners of Essential Community Infrastructure are kept advised of the flood situation. Essential Community Infrastructure providers must keep the Incident Controller informed of their status and ongoing ability to provide services.

Refer to Appendix C for further specific details of essential infrastructure requiring protection and location of sandbag collection point(s).

3.14 Disruption to Services

Disruption to services other than essential community infrastructure and property can occur in flood events. Refer to appendix C for specific details of likely disruption to services and proposed arrangements to respond to service disruptions in City of Kingston.

3.15 Road Closures

City of Kingston and VicRoads will carry out their formal functions of road closures including observation and placement of warning signs, road blocks etc. to its designated local and regional roads, bridges, walking and bike trails. The City of Kingston staff may also liaise with and advise VicRoads as to the need or advisability of erecting warning signs and / or of closing roads and bridges under its jurisdiction. VicRoads are responsible for designated main roads and highways and Council's are responsible for the designated local and regional road network.

VICROADS and [Enter Municipality Name] will communicate community information regarding road closures.

3.16 Dam Failure

DSE is the Control Agency for dam safety incidents (e.g. breach, failure or potential breach / failure of a dam), however VICSES is the Control Agency for any flooding that may result.

There are no major dams within the City of Kingston with the potential to cause structural and community damage.

3.17 Waste Water related Public Health Issues and Critical Sewerage Assets

Inundation of critical sewerage assets including septic tanks and sewerage pump stations may result in water quality problems within the Municipality. Where this is likely to occur or has occurred the responsibility agency for the critical sewerage asset should undertake the following:

- Advise VICSES of the security of critical sewerage assets to assist preparedness and response activities in the event of flood;
- Maintain or improve the security of critical sewerage assets;
- Check and correct where possible the operation of critical sewerage assets in times of flood;
- Advise the ICC in the event of inundation of critical sewerage assets.

It is the responsibility of the City of Kingston Environmental Health Officer to inspect and report to the MERO and the ICC on any water quality issues relating to flooding.

3.18 After Action Review

VICSES will coordinate the after action review arrangements of flood operations as soon as practical following an event.

All agencies involved in the flood incident should be represented at the after action review.

Part 4. EMERGENCY RELIEF AND RECOVERY ARRANGEMENTS

4.1 General

Arrangements for recovery from a flood incident within City of Kingston are detailed in the City of Kingston MEMP and the City of Kingston Municipal Emergency Recovery Manual.

4.2 Emergency Relief

The decision to recommend the opening of an emergency relief centre rests with the Incident Controller. Incident Controllers are responsible for ensuring that relief arrangements have been considered and implemented where required under the State Emergency Relief and Recovery Plan (Part 4 of the EMMV).

The range and type of emergency relief services to be provided in response to a flood event will be dependent upon the size, impact, and scale of the flood. Refer to 4.4 of the EMMV for details of the range of emergency relief services that may be provided.

Suitable relief facilities identified for use during floods are detailed in the MEMPlan as well as details for relief arrangements.

4.3 Animal Welfare

Matters relating to the welfare of livestock, companion animals and wildlife (including feeding and rescue) are to be referred to DPI.

Requests for emergency supply and/or delivery of fodder to stranded livestock or for livestock rescue are passed to DPI.

Matters relating to the welfare of wildlife are to be referred to DSE.

4.4 Transition from Response to Recovery

VICSES as the Control Agency is responsible for ensuring effective transition from response to recovery. This transition will be conducted in accordance with existing arrangements as detailed in Part 3 Section 3.10 of the EMMV.

APPENDIX A - FLOOD THREATS FOR CITY OF KINGSTON

GENERAL

The City of Kingston is located in the south east of Melbourne on Port Phillip Bay. The municipality covers an area of 9,131 hectares (91km2) with 13 kilometres of coastline between Mentone and Carrum (see map B in **Appendix F**).

Kingston's suburbs include Aspendale, Aspendale Gardens, Bonbeach, Braeside, Carrum, Chelsea, Chelsea Heights, Cheltenham, Clarinda, Clayton South, Dingley Village, Edithvale, Heatherton, Highett, Mentone, Moorabbin, Mordialloc, Oakleigh South, Parkdale, Patterson Lakes and Waterways. The City of Kingston borders the Cities of Glen Eira and Monash to the north, the City of Greater Dandenong to the east, City of Frankston to the south and City of Bayside to the west.¹

The City of Kingston is one of the largest and most physically diverse municipalities in metropolitan Melbourne. It has substantial residential areas with vibrant activity centres, and also agricultural and non-urban areas that are part of a south eastern regional wedge of non-urban land including quarries, landfill sites, and market gardens. Across the City of Kingston, there are significant areas of open space including the foreshore, waterways, wetlands, golf courses, and range of parks and reserves, some containing significant flora and fauna.

The City of Kingston is an important manufacturing and commercial centre with over 8,000 businesses employing approximately 65,000 people. Kingston has a major retail centre at Cheltenham, a major aquatic centre in Highett, and an airport at Moorabbin.

Kingston City Council shares flood management responsibilities with Melbourne Water. Flooding is a significant issue for the community and creates challenges for both Council and Melbourne Water. Many of Kingston's low laying bayside suburbs experience localised shallow flooding during minor storm events. Kingston is somewhat unique in that it is reliant on a significant number of stormwater pumping stations as part of the drainage network.

RIVERINE FLOODING

Large severe floods within the Municipality generally occur as a result of a moist warm airflow from northern Australia bringing moderate to heavy rainfall over a period of 12 hours or more following a prolonged period of general rainfall. The period of general rainfall "wets up" the catchments and (partially) fills both the on-stream dams and the natural floodplain storage. These combine to increase the runoff generated during the subsequent period of heavy rainfall.

Large but less severe floods result from sequences of cold fronts during winter and spring that progressively wet up the catchments and fill the on-stream dams and the natural floodplain storage. Prolonged moderate to heavy rain leads to major flooding.

¹ (Kingston Flood Management Plan, January 2016)

FLASH FLOODING & OVERLAND FLOWS

Short Duration, high intensity rainfall (usually associated with thunderstorms) can also cause localised flooding within the municipality along overland flow paths when the local urban drainage system surcharges. Such events, which are mainly confined to the summer months, do not generally create widespread flooding since they only last for a short time and affect limited areas. Flooding from these storms occurs with little warning and localised damage can be severe.

High intensity rainfall such as associated with thunderstorms giving average rainfall rates of more than 20mm/hour for an hour or more is likely to lead to flash flooding and / or overland flows, across the urbanised parts of the municipality.

Blocked or capacity impaired stormwater drains can also lead to overland flows and associated flooding: the drain surcharges and excess water flows above ground.

TIDAL FLOODING & STORM SURGES

Moderate to heavy rainfall, coupled with a high or incoming tide from Port Phillip Bay can exacerbate flooding within the municipality or create areas of flooding in and around the drainage network. Due to the proximity of the Municipality to Port Phillip Bay and its flat terrain, tidal flows from Port Phillip Bay may reduce the capacity of the stormwater drains to discharge runoff back into the bay, while extreme storm events can cause backflow to the point where water surcharges back above ground around the drainage pits and channels.

Patterson Lakes and Carrum are protected from Tidal Flooding and Storm Surges by way of three Tidal Gates located along the southern bank of Patterson River. For details on these tidal gates, refer to the tidal gates table under 'Flood Mitigation Systems' within this Appendix (A).

Areas of risk from tidal flooding and storm surges are:

- Patterson Lakes and Carrum if any of the three tidal gates along Patterson River were to fail
- Mordialloc Creek Marina with access to Lambert Island potentially cut via footbridge
- J. Grut Reserve in Mordialloc
- Wetlands in Braeside and Waterways north of Mordialloc Creek
- Beaches between Mentone in Beaumaris Bay to Carrum at Eel Race Road

With elevated levels likely during a storm surge event in Mordialloc Creek and Patterson River, this may impact on the ability of drainage systems such as the Centre Swamp Drain, Heatherton Drain, Mordialloc Settlement Drain, Braeside West Drain & Whatley's Drain to discharge stormwater into the two waterways. Consideration should be given also to the four pumping stations located along Mordialloc Creek and Patterson River during storm surge events.

DESCRIPTION OF MAJOR WATERWAYS & DRAINS

The City of Kingston is located in the Dandenong catchment with major waterways being the Mordialloc Creek and Patterson River (See Catchment Schematics in **Appendix G**). Once the natural northern outlet of the Carrum Carrum Swamp, Mordialloc Creek is now fed by a diversion on lower Dandenong Creek and underground drains entering from the north (Melbourne Water, 2004).

The Carrum Swamplands were drained in the late 1800s with the construction of the Patterson River that runs through the southern part of the City of Kingston. The lower Patterson River was further

modified in the 1970s and 1980s with the creation of the Patterson Lakes, a system of artificial tidal canals and enclosed lakes.

List of Melbourne Water Drains & Waterways within the City of Kingston

Melbourne Water Drains & Waterways	Suburb/s	Melbourne Water Drains & Waterways	Suburb/s
Argus Street Drain	Cheltenham	Marina Road Drain	Mentone
Ashmore Avenue Drain	Mordialloc	McKay Street Drain	Parkdale
Bourke Road Drain	Clayton South & Clarinda	Meek Street Drain	Moorabbin
Bowen Road Drain	Aspendale Gardens	Moorabbin Airport Drain	Mordialloc
Braeside South Drain	Braeside	Moorabbin East Drain	Moorabbin
Braeside West Drain	Braeside & Dingley Village	Moorabbin Main Drain	Moorabbin
Carrol Road Main Drain	Oakleigh South & Clarinda	Mordialloc Creek	Aspendale, Aspendale Gardens, Waterways & Mordialloc
Carrum Lowlands Drain	Bonbeach	Mordialloc Settlement Drain	Moorabbin Airport, Mordialloc & Braeside
Centre Swamp Drain	Aspendale, Aspendale Gardens, Edithvale, Chelsea, Chelsea Heights & Bonbeach	Oak Grove Drain	Cheltenham
Clarinda Main Drain	Clarinda	Old Dandenong Road Drain	Dingley Village
Clayton Drain	Clayton South	Parkers Road Drain	Cheltenham, Mentone & Parkdale
Clayton South Drain	Clayton South, Clarinda & Heatherton	Patterson Lakes South Project	Patterson Lakes
Dingley Drain	Dingley Village & Braeside	Patterson River	Patterson Lakes, Carrum, Chelsea Heights & Bonbeach
Dunlop's Drain	Clayton South	Springs Drain	Chelsea Heights
East Boundary Road Drain	Moorabbin	Springs Road Drain	Clayton South
East Oakleigh Drain	Clayton South	Swamp Road Drain	Moorabbin & Cheltenham
Gartsides Drain	Dingley Village	Victor Road Drain	Oakleigh South
Gartsides North Drain	Dingley Village	Westall Drain	Clayton South
Gartsides South Drain	Dingley Village	Whatleys Drain	Carrum
Heatherton Main Drain	Mordialloc, Parkdale, Cheltenham, Heatherton & Moorabbin	White Street Drain	Mordialloc

Table A1 – Melbourne Water Drains and Waterways within or bordering the City of Kingston

FLOOD MITIGATION SYSTEMS

Flood mitigation has predominantly been developed in the form of 15 Retarding Basins, 8 Pumping Stations, 5 Levees & 3 Tidal Gates. These flood mitigation systems are as follows in the tables below. To view their locations and connecting waterway/drainage systems, see mapping in **Appendix F**.

RETARDING BASINS

Retarding Basin	On Drain/ Waterway	Area	Storage Capacity	Spillway Crest Level	Full Supply Level	Embankment Crest Level	ANCOLD Hazard Rating	Properties In Flow Path (dam breach)	Melway Reference
Argus Street (MW)	Heatherton Drain	48,720m ²	200ML	28.8m AHD	29.0m AHD	29.7m AHD	High A	21	78 B12
Browns Reserve (MW)	Centre Swamp Drain	22,680m ²	~100ML	N/A	Unavailable	2.3m AHD	Very Low	0	92 J2
Clayton (MW)	Clayton Drain	57,120m ²	93.5ML	42.8m AHD	43.4m AHD	43.4m AHD	Low	3	79 A5
Kingswood Golf Course (MW)	Gartsides North Drain	17,150m ²	22ML	N/A	Unavailable	24.0m AHD	Very Low	0	88 E3
Moorabbin Airport (PVT)	Mordialloc Settlement	111,400m ²	Unavailable	Unavailable	Unavailable	10.58m AHD	High C	Unavailable	87 K6
South Road (MW)	Heatherton Drain	86,160m ²	748ML	41.6m AHD	41.8m AHD	N/A	Very Low	0	78 D7
Southern Road (MW)	Heatherton Drain	41,272m ²	133ML	15.0m AHD	15.3m AHD	15.5m AHD	High C	12	87 F5
Sunmore Close (MW)	Local Drainage	4,270m ²	3.2ML	38.6m AHD	38.8m AHD	38.9m AHD	Very Low	0	78 D8

Table A2 – Melbourne Water Retarding Basins within the City of Kingston

Kingston City Council Retarding Basin	Location	Area	Melway Reference
Augusta Square	Augusta Square, Heatherton	4,000m ²	78D12
Barkers Street	Barkers Street Reserve, Heatherton	3,000m ²	78E8
Bear Street	Bear Street, Mordialloc	1,200m ²	87G12
Glenelg Drive	Mentone Racecourse Reserve, Mentone	4,000m²	87D5
Hall Mark Road	Doug Denyer Reserve, Mordialloc	35,000m ²	87H12
Oakmont Crescent	Oakmont Crescent, Heatherton	2,000m²	78C12
St Georges Crescent	St Georges Crescent, Heatherton	4,500m²	78D12
Sunningdale Way	The Heath Common, Heatherton	5,500m ²	78E11

Table A3 – Kingston City Council Retarding Basins

PUMPING STATIONS

Melbourne Water Pumping Station	On Drain / Waterway	Location	No. of Pumps	Capacity	Trigger Levels (Start and Stop)	Melway Reference
Browns Reserve	Centre Swamp Drain Edithvale Road to Mordialloc Creek	Browns Reserve near convergence with Mordialloc Creek in Aspendale	3	Pump 1(A): 5ML/day (Auto) Pump 2(B): 125ML/day (Auto) Pump 3(C): 250ML/day (Manual)	Pump 1: -2.13m AHD to -1.53m AHD Pump 2: -1.53m AHD to -0.63m AHD Pump 3: -0.48m AHD to -2.77m AHD	92H2
Edithvale Wetlands	Centre Swamp Drain, Edithvale Wetlands (Environmental)	Edithvale Road, Edithvale	1	Unavailable	Unavailable	93D8
Centre Swamp Drain	Centre Swamp Drain, Wetlands over Levee to Patterson River	Wannarkladdin Wetlands, Bonbeach at convergence with Patterson River	5	Minor Pumps 1-2: 11ML/day Main Pumps 1-3: 90ML/day Total: 268ML/day	Unknown. Failure may result in major flooding impacting ~1000 properties	97G4
Gladesville Boulevard	Patterson Lakes South Project	Gladesville Boulevard, Patterson Lakes	2	Pump 1: 40ML/day Pump 2: 6.3ML/day	Pump 1: -1.88m AHD to -2.77m AHD Pump 2: -1.24m AHD to -2.77m AHD	97H4
McLeod Road	Patterson Lakes South Project	McLeod Road, Patterson Lakes	2	Unavailable	Pump 1: -1.32m AHD to -1.82m AHD Pump 2: -0.87m AHD to -1.42m AHD	97J6
Whatleys Drain	Whatleys Drain	Launching Way, Carrum at convergence with Patterson River	2	Unavailable	Pump 1: -1.38m AHD to -1.68m AHD Pump 2: -1.13m AHD to -1.68m AHD	97D6
Wadsleys Drain	Wadsleys Drain	Melbourne Water Eastern Treatment Plant adjacent to Mornington Peninsula Freeway, Carrum Downs	1	Pump 1: 0.5ML/day	Pump 1: 0.60m AHD to 0.20m AHD	97K9
Kananook Creek	Patterson Lakes South Project (Environmental)	Palm Beach Drive, Patterson Lakes adjacent to Eel Race Drain	2	Pump 1: 98ML/day Pump 2: 50ML/day	Pump 1: 0.65m AHD to 0.70m AHD Pump 2: 0.85m AHD to 0.90m AHD	97G9

Table A4 – Melbourne Water Pumping Stations within the City of Kingston

PUMPING STATIONS (cont)

Kingston City Council Pumping Station	Suburb	No. of Pumps	Capacity
Bear Street	Mordialloc	2	200L/s
Valetta Street North	Carrum	2	200L/s
Valetta Street South	Carrum	2	200L/s
Fowler Stand Glenola Road	Chelsea	1	200L/s
Millicent Street	Carrum	2	200L/s
Canberra Street	Carrum	2	200L/s
Riversdale Avenue	Carrum	2	1,000L/s
Wells Road	Aspendale	1	200L/s
Nepean Highway	Mordialloc	1	200L/s
The Fairway	Bonbeach	2	200L/s

Table A5 – Kingston City Council Pumping Stations

LEVEES

Melbourne Water Levee	Reach	Side	Levee Height	Levee Length	Expected Level of Protection	ANCOLD Hazard Rating	Houses at risk behind Levee	Melway Reference
Mordialloc Creek	Springvale Road to Browns Reserve Pump Station	South	2m (4.1m AHD) upstream to 1m (2.9m AHD) downstream	2.7km	800mm freeboard in 100yr ARI Event	Significant	13	93G5-92H2
Patterson River	Mornington Peninsula Freeway to Seawall	North	4.0m (5.4m AHD) upstream to (2.73m AHD) downstream	2.8km	1m freeboard in 100yr ARI Event	High A	407	97J3-97C7
Patterson River	Mornington Peninsula Freeway to Railway	South	4.0m (5.4m AHD) upstream to 2.73m AHD downstream	2.7km	1m freeboard in 100yr ARI Event	High A	445	97J3-97D7
Wadsley Drain	Wadsley Road to Eel Race Drain	West	1.26m	0.9km	100yr ARI Event (freeboard unknown)	Very Low	0	97K7- 97K10
Eel Race Drain	Mornington Peninsula Freeway to Footbridge	North	2.0m	1.3km	>100yr ARI Event. 100yr ARI flows will begin to top the lower southern levee bank into Seaford Wetlands	High A	135	97J9-97F9

Table A6 – Levees within the City of Kingston

TIDAL GATES

On Drain / Waterway	Location	To Be Closed at Level against Gauge	Melway Reference
Patterson River	Marina Drive, Patterson Lakes at mouth of Inner Harbour Marina	Patterson Lakes: 0.73m (0.73m AHD)	97 H5
Patterson River	North Shore Drive, Patterson Lakes at mouth of Patterson Lakes Marina	Patterson Lakes: 0.73m (0.73m AHD)	97 G6
Patterson River	Dandenong Creek Trail at the eastern end of the Patterson River Boat Launch Car Park , Patterson Lakes at mouth of the Tidal Canal	Patterson Lakes: 0.73m (0.73m AHD)	97 F6

Table A7 – Tidal Flood Gates within the City of Kingston

SEWERAGE INFRASTRUCTURE

Sewerage Infrastructure of note during a severe flood event located within the City of Kingston are contained within the following two tables. To view their locations, view mapping in **Appendix F**.

SEWER PUMPING STATIONS

Melbourne Water Sewerage Pumping Station On Drain / Waterway		Location	Melway Reference
Mordialloc No1 Pumping Station	Local Drainage	Intersection of Chute Street Bear Street, Mordialloc	87G12
Mordialloc No2 Pumping Station	Heatherton Drain	South side of Cedric Street near Chute Street, Mordialloc	87G10
Mordialloc Wet Weather Pumping Station	Dingley Drain	Braeside Park along the Howard Road Trail, Braeside	88D11
Bondi Road Pumping Station	Local Drainage	South side of Bondi Road, Bonbeach	97E3

Table A8 – Sewer Pumping Stations within or close to the City of Kingston

SEWER EMERGENCY RELIEF POINTS

On Drain / Waterway	On Drain / Waterway Location	
Mordialloc Settlement Drain	North side of Lower Dandenong Road near Boundary Road, Moorabbin Airport	87K7
Heatherton Drain	South side of Cedric Street near Chute Street, Mordialloc	87G10
Heatherton Drain	North side of White Street at Manikato Avenue, Mordialloc	87G11

Table A9 – Sewer Emergency Relief Points within or close to the City of Kingston

FLOOD WARNING SYSTEM

Within the City of Kingston, Melbourne Water has five hydrographic monitoring sites along the six major drainage systems in the Municipality. These are table through outlined in the below. These gauges can monitored online Melbourne Water at: http://www.melbournewater.com.au/waterdata/rainfallandriverleveldata/Pages/Rainfall-and-river-level-new.aspx or through the Bureau of Meteorology at: http://www.bom.gov.au/cgi-bin/wrap_fwo.pl?IDV60201.html. To view their locations, see mapping in Appendix F.

Hydrographic Monitoring Station	Station No.	Location	Stream Level & Flow Gauge	Rain Gauge	Tide Gauge	Melway Reference
Braeside	586095	Southern end of Braeside Park, 300m from Governor Road, Braeside		✓		93 F1
Clayton South Drain at Clayton R/Basin	228603A	80m past the end of Merlyn Avenue in the Clayton Retarding Basin, Clayton South	✓	√		79 B5
Dunlops Road Drain at Braeside	228358A	East bank of the channel, north side of the Citrus Street Bridge, Braeside	√			88 A8
Heatherton Main Drain at Mentone	228262A	At the Southern Rd Retarding Basin, end of Craigmore Avenue, Mentone	✓	✓		87 E5
Moorabbin Airport AWS	86087	Moorabbin Airport along Perimeter Road, Moorabbin Airport		✓		87 H5
Patterson River at Patterson Lakes	228383A	Dandenong Creek Trail at the eastern end of the Patterson River Boat Launch Car Park , Patterson Lakes at mouth of the Tidal Canal			~	97 F6

Table A10 – Hydrographic Monitoring Stations within the City of Kingston

Other gauges in adjoining Municipalities that may assist in flood warning are outlined below. To view their locations, see mapping in Appendix F.

Hydrographic Monitoring Station	Station No.	Location	Stream Level & Flow Gauge	Rain Gauge	Tide Gauge	Melway Reference
Dandenong Creek at Keysborough	228356B	East side of the channel, along the Bicycle / Walking Trail under the Eastlink Bridge. 400m south of Arkwright Drive, Dandenong South	✓	✓		94 H5
Eel Race Drain at Seaford North	228371A	Pedestrian Crossing along Riviera Street, Seaford	✓	✓		97 D11
Hampton	586036	Hampton Bowling Club, Fewster Street, Hampton		✓		76 J6
Mile Creek at Springvale West	228362A	West Side of Channel at end of Oakdale Court, Springvale	✓	✓		79 K6
Oakleigh South	586185	South East Water's Moorabbin Reservoir, Warrigal Road, Bentleigh East		✓		78 E1
Sandringham	586184	South East Water's Service Reservoir within the Bayside Waste & Recycling Centre, Talinga Road, Cheltenham		✓		86 D1

Table A11 – Hydrographic Monitoring Stations within adjacent Municipalities to the City of Kingston

The Bureau does not issue formal flood warnings for Mordialloc Creek due to its rapid response to rainfall. This is due to the urban surrounds which quickly direct stormwater into drains and waterways. This results in rapid stream rises during thunderstorms and heavy rainfall creating a short lead time for response.

There is currently one Melbourne Water flood warning gauges on Patterson River that could be used to assist with public safety. This is at Patterson Lakes. A flood class level has been established for this gauge and is outlined below.

Hydrographic Monitoring Station	River / Creek Flood Class Level			
riyurograpine Monitoring Station	Minor	Moderate	Major	
Patterson River at Patterson Lakes	0.75m	Not established	Not established	

Table A12 - Hydrographic Monitoring Stations with established Flood Class Levels for the City of Kingston

At this site on the Patterson River, the Bureau of Meteorology (the Bureau) in consultation with Melbourne Water will issue flood warnings if levels reach those classified above. This warning will be placed on the Bureau's website (http://www.bom.gov.au/vic/warnings/index.shtml). While the City of Kingston monitors these warnings in times of high rainfall, there are no specific guidelines to advise how these situations should be responded to.

HISTORIC FLOODS

Historically, several major floods have affected people living within suburbs that now form the City of Kingston. In December 1934, Chelsea and surrounding areas were severely flooded, and some 1500 people were evacuated from their homes. In October 1937, there was significant flooding in Chelsea, and in July 1952, some 1200 people were evacuated from their homes in the bayside suburbs of Chelsea, Bonbeach, Seaford and Carrum because of severe flooding.

During the 1950s and 1960s, the installation of floodgates and pumps on the Patterson River, and the raising of the height of levee banks, increased protection of Chelsea and surrounding areas from severe flooding. However, flooding still occurs in Kingston's suburbs. For example, in 1993/94 there was significant and widespread flooding in both commercial and residential buildings in Moorabbin and Braeside. In 1997, there was significant flooding in Dingley Village. In November 2003, thunderstorms resulted in localised flash flooding across the Melbourne metropolitan area including at Chelsea.

The February 2011 flood event was an extreme event across the majority of the Kingston municipality. The worst affected areas (including a 10km wide band through Beaconsfield and Dandenong South) received 180mm of rain in one hour, equivalent to a 1 in 500 year event. Suburbs within Kingston experienced:

- North Ward: 130mm/hr or a 1 in 50 year storm event;
- Central Ward: 150mm/hr or 1 in 100 year storm event and;
- South Ward: 1 in 50 years towards Edithvale and 1 in 20 years towards Carrum

Most local roads were flooded at the low points to a depth of between 100mm to 500mm. Edithvale Road was severely impacted and was closed for a period of 8 days (Kingston Flood Management Plan Revision, Melbourne Water 2016).

Significant floods or high tides to have occurred within the City of Kingston are contained within the following table.

Event		asin, Clayton 603A)	Dunlops Rd Drain, Braeside (228358A)	Patterson River, Patterson Lakes (228383A)	
270	Rainfall at Gauge	Retarding Basin Level	Channel Level	Tide Level	
Normal Water Level		0.1m	< July 1995: 3.9m > July 1995: 0.15m *	-0.2m to 0.2m (tide influenced gauge)	
Minor		-	-	0.75m	
Moderate		-	-	-	
Major		-	-	-	
1st December 1934	-	-	-	-	
20th October 1937	-	-	-	-	
15 th July 1952	-	-	-	-	
August 1965	-	-	-	-	
21st August 1975	-	-	5.24m	-	
18th September 1975	-	-	5.22m	-	
18 th May 1980	-	-	4.81m	-	
3 rd July 1980	-	-	4.75m	-	
15 th March 1982	-	2.40m	4.14m	-	
28 th November 1983	26mm / 2 hrs	1.84m	5.21m	-	
22 nd November 1988	45mm / 13 hrs	1.86m	4.79m	-	
5 th July 1990	6mm / 4 hrs	0.76m	4.80m	-	
18 th July 1990	50mm / 7 hrs	2.10m	5.42m	-	
23 rd January 1991	44mm / 4 hrs	2.14m	4.93m	-	
24th January 1993	-	2.32m	4.85m	-	

Event		asin, Clayton 603A)	Dunlops Rd Drain, Braeside (228358A)	Patterson River, Patterson Lakes (228383A)
Event	Rainfall at Gauge	Retarding Basin Level	Channel Level	Tide Level
27 th January 1993	41mm / 10 hrs	1.10m	5.22m	-
22 nd February 1993	29mm / 7 hrs	1.42m	4.78m	-
2 nd November 1993	48mm / 4 hrs	2.54m	4.79m	-
14 th December 1993	25mm / 2 hrs then 27mm / 9 hrs	2.68m	4.69m	-
6 th November 1994	10mm / 24 hrs	0.38m	4.04m	1.11m
23 rd June 1996	28mm / 14 hrs	1.04m	0.44m	1.10m
7 th March 1997	25mm / 2 hrs	1.62m	1.09m	0.17m
7 th August 1997	12mm / 4 hrs	1.82m	0.65m	0.55m
22 nd December 2000	66mm / 13 hrs	-	0.98m	0.84m
20 th November 2003	15mm / 1 hr	1.83m	1.16m	0.29m
19 th June 2004	13mm / 12 hrs	0.60m	0.43m	1.19m
14th August 2004	36mm / 17 hrs	1.01m	0.60m	0.78m
3 rd February 2005	124mm / 27 hrs	1.75m	1.01m	1.26m
26 th April 2009	24mm / 24 hrs	0.04m	0.19m	1.26m
25th August 2009	10mm / 12 hrs	0.07m	0.32m	1.12m
30 th October 2010	89mm / 24 hrs	0.22m	1.28m	0.70m
4th February 2011	7mm / 8 hrs	0.35m	1.63m	1.26m
5 th July 2011	3mm / 5 hrs	0.05m	0.32m	1.14m
9 th November 2011	36mm / 7 hrs	-	1.28m	0.54m
26 th November 2011	55mm / 20 hrs	-	1.26m	1.24m
27 th November 2012	30mm / 6 hrs	-	1.36m	0.33m
1 st June 2013	48mm / 16 hrs	1.12m	1.22m	0.82m
19 th July 2013	20mm / 5 hrs then 14mm / 5 hrs	0.97m	1.75m	0.90m
26 th September 2013	22mm / 6 hrs	1.10m	1.27m	1.04m
15 th March 2014	5mm / 1 hr	0.47m	1.47m	0.58m
24 th June 2014	16mm / 8 hrs	0.79m	0.56m	1.43m
31 st July 2014	10mm / 5 hrs	0.59m	0.42m	1.11m
13 th July 2016	3mm / 6 hrs	0.4m	0.26m	1.17m
4 th October 2016	11mm / 5 hrs then 7mm / 12 hrs	0.57m	0.49m	1.12m
29th December 2016	40mm / 2 hrs	1.32m	1.25m	0.61m

Table A13 – Selection of Historical Flood Events along the Mordialloc Settlement & Dunlops Rd Drains and the Patterson River

DAM FAILURE

No dams, either in or upstream of the City of Kingston are expected to affect the Municipality from flooding. See Dam Failure in Section 3 of this plan for more information.

City of Kingston Flood Emergency Plan – A Sub-Plan of the MEMP Version September 2017

^{*} Braeside Level Gauge repositioned in July 1995 resulting in new normal water levels and flood levels.

APPENDIX B - TYPICAL FLOOD PEAK TRAVEL TIMES

In using the information contained in this Appendix, consideration needs to be given to the time of travel of the flood peak. A flood on a 'dry' waterway will generally travel more slowly than a flood on a 'wet' waterway (eg. The first flood after a dry period will travel more slowly than the second flood in a series of floods). Hence, recent flood history, soil moisture and forecast weather conditions all need to be considered when using the following information to direct flood response activities.

Note that flooding will start some time ahead of the time indicated by the following travel times – these are the time between the flood peaks at respective sites.

1. Typical Travel Times

Location From (gauge)	Location To (gauge)	Typical Travel Time	Comments
PATTERSON RIVER			
Rowville	Patterson Lakes	Between 6-18 hours	Minor Flood (this section of river is affected by tidal flows from Port Phillip Bay)
Rowville	Patterson Lakes	Between 2-9 hours	Moderate Flood (this section of river is affected by tidal flows from Port Phillip Bay)
Rowville	Patterson Lakes	Around 4 hours	Major Flood (this section of river is affected by tidal flows from Port Phillip Bay)

Table B1 – Typical Flood Travel Times between gauges on the Patterson River

2. Historical Travel Times

Flood Event	Location From Location To Flood Peak Tra (gauge) Time		Flood Peak Travel Time	Flood Class at Rowville
PATTERSON RIVE	R			
30 th July 1996	Rowville	Patterson Lakes	9 hours	Moderate
13 th November 2004	Rowville	Patterson Lakes	17 hours	Minor
3 rd February 2005	Rowville	Patterson Lakes	4 hours	Major
21st December 2007	Rowville	Patterson Lakes	6 hours	Minor
5 th February 2011	Rowville	Patterson Lakes	2 hours	Moderate
22 nd June 2012	Rowville	Patterson Lakes	10 hours	Minor

Table B2 – Historical Flood Travel Times between gauges on Patterson River

APPENDIX C1 – MOORABBIN MAIN DRAIN FLOOD EMERGENCY PLAN

OVERVIEW OF FLOODING CONSEQUENCES

Moorabbin Main Drain is one drainage system that forms the Elster Creek and Elwood Canal Catchment. Moorabbin Main Drain begins approximately at Wickham Road in Highett near Chesterville Road and flows north westerly through Moorabbin including the G.R. Bricker & Moorabbin Reserves where it crosses into the City of Glen Eira at South Road.

The Drainage system is generally designed to give 10% AEP (10yr ARI) protection across Moorabbin. Events greater than 10% AEP will see overflows across residential roads and properties.

WARNING TIMES

Whilst there are hydrographic/telemetry stations (river gauges) within the catchment, Melbourne Water does not provide any flood warning service at this point, due to the generally short warning times available.

Hydrographic Monitoring Station	Station No.	Location	Stream Level & Flow Gauge	Rain Gauge	Tide Gauge	Melway Reference
Elster Creek at Elsternwick	229660A	Head St & Bridge St pedestrian crossing, Brighton	✓	✓		67 F6
Caulfield South	586115	347 North Road, Caulfield South		✓		68 B8
Hampton	586036	Hampton Bowling Club, Fewster Street, Hampton		✓		76 J6

Table C1.1 - Hydrographic Monitoring Stations within or near the Moorabbin Main Drain & Elster Creek catchment

These Gauges may provide some warning of expected flooding. See the Melbourne Water website for more information on these gauges: http://www.melbournewater.com.au/content/rivers and creeks/rainfall and river level data/rainfall and river level data.asp. It is advised that residents monitor the Bureau of Meteorology's website http://www.bom.gov.au/ and the VicSES website http://www.ses.vic.gov.au/ for any thunderstorm, flood or severe weather warnings present for their area.

AREAS OF FLOOD RISK

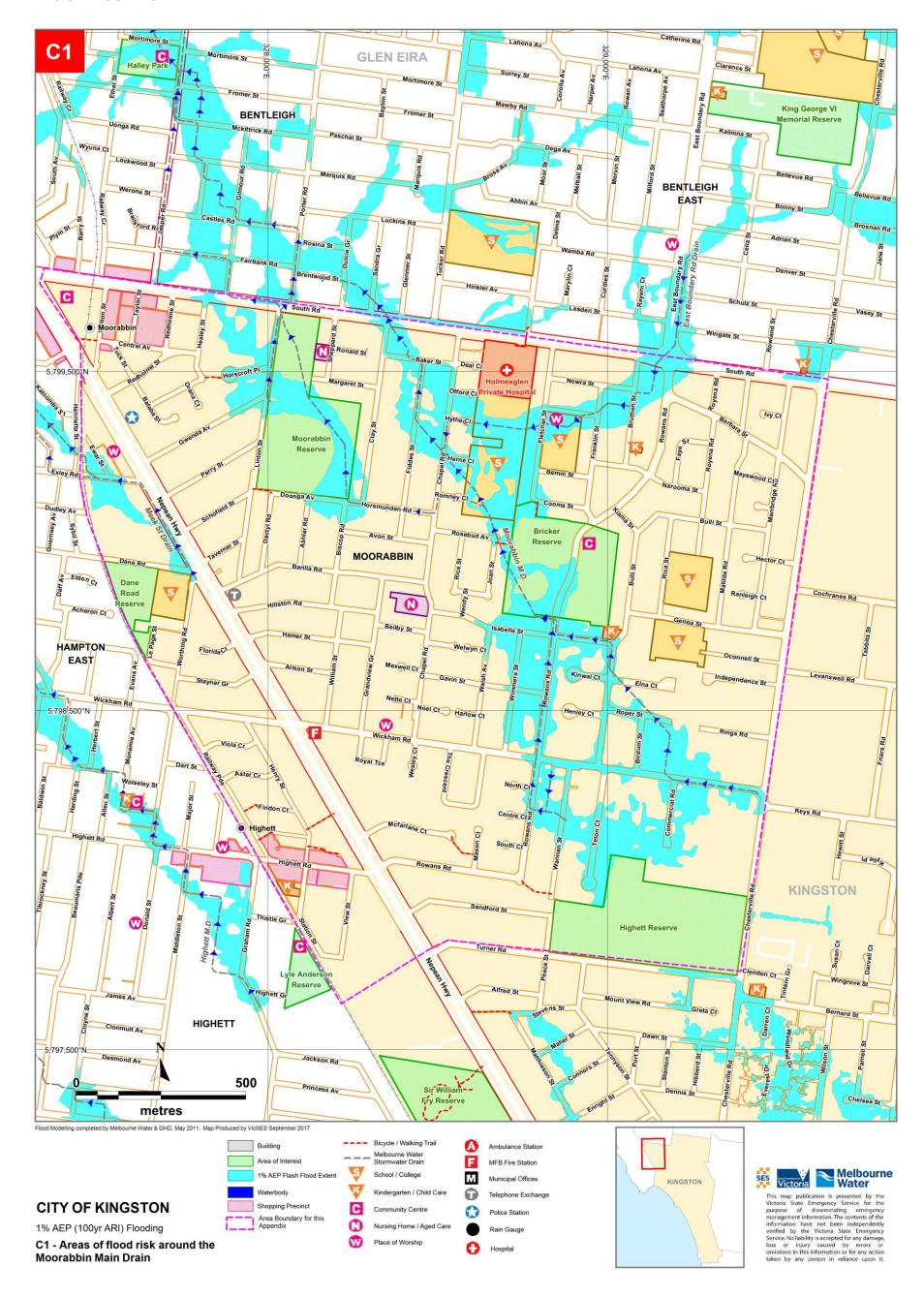


Figure C1 – Areas of flood risk around Moorabbin Drain in the City of Kingston

PROPERTIES AT FLOOD RISK

Properties listed in the table below are at risk from flooding of 300mm depth or more in a 1% AEP flood event. As more intelligence becomes available, this list may change. This table has been populated based on modelling work as part of the Elwood Canal Catchment (Melbourne Water and GHD, May 2011) flood mapping and risk assessment programs.

This Property Flood Risk Table is presented by the Victoria State Emergency Service for the purpose of disseminating emergency management information. The contents of the information have not been independently verified by the Victoria State Emergency Service. No liability is accepted for any damage, loss or injury caused by errors or omissions in this information or for any action taken by any person in reliance upon it.

Properties at risk from Flooding during a 1% AEP event				
Residential Commer		cial Industrial	Rural	Public Use
Street No. at Risk	Street	Suburb	Along Melbourne Water Watercourse	Flood Risk Type
2/24	Ashlar Road	Moorabbin	Moorabbin Main Drain	Flash
5	Baker Street	Moorabbin	Moorabbin Main Drain	Flash
7	Baker Street	Moorabbin	Moorabbin Main Drain	Flash
2/12	Baker Street	Moorabbin	Moorabbin Main Drain	Flash
10	Biscop Road	Moorabbin	Moorabbin Main Drain	Flash
21	Biscop Road	Moorabbin	Moorabbin Main Drain	Flash
23	Biscop Road	Moorabbin	Moorabbin Main Drain	Flash
13	Bruthen Street	Moorabbin	East Boundary Rd Drain	Flash
1/15	Bruthen Street	Moorabbin	East Boundary Rd Drain	Flash
2/15	Bruthen Street	Moorabbin	East Boundary Rd Drain	Flash
17	Bruthen Street	Moorabbin	East Boundary Rd Drain	Flash
18	Bruthen Street	Moorabbin	East Boundary Rd Drain	Flash
20	Bruthen Street	Moorabbin	East Boundary Rd Drain	Flash
22	Bruthen Street	Moorabbin	East Boundary Rd Drain	Flash
24	Bruthen Street	Moorabbin	East Boundary Rd Drain	Flash
26	Bruthen Street	Moorabbin	East Boundary Rd Drain	Flash
26A	Bruthen Street	Moorabbin	East Boundary Rd Drain	Flash
28	Bruthen Street	Moorabbin	East Boundary Rd Drain	Flash
115	Chapel Road	Moorabbin	Moorabbin Main Drain	Flash
117	Chapel Road	Moorabbin	Moorabbin Main Drain	Flash
119	Chapel Road	Moorabbin	Moorabbin Main Drain	Flash
48	Clay Street	Moorabbin	Moorabbin Main Drain	Flash
8	Doonga Avenue	Moorabbin	Moorabbin Main Drain	Flash
22	Fiddes Street	Moorabbin	Moorabbin Main Drain	Flash
44	Fiddes Street	Moorabbin	Moorabbin Main Drain	Flash
2/5	Fletcher Street	Moorabbin	East Boundary Rd Drain	Flash
7	Fletcher Street	Moorabbin	East Boundary Rd Drain	Flash
23	Fletcher Street	Moorabbin	East Boundary Rd Drain	Flash
25	Fletcher Street	Moorabbin	East Boundary Rd Drain	Flash
27	Fletcher Street	Moorabbin	East Boundary Rd Drain	Flash
26	Franklin Street	Moorabbin	East Boundary Rd Drain	Flash
28	Franklin Street	Moorabbin	East Boundary Rd Drain	Flash
1/30	Franklin Street	Moorabbin	East Boundary Rd Drain	Flash
2/30	Franklin Street	Moorabbin	East Boundary Rd Drain	Flash

Resid	ential Comme	ercial Industrial	Rural	Public Use
Street No. at Risk	Street	Suburb	Along Melbourne Water Watercourse	Flood Ris Type
3/30	Franklin Street	Moorabbin	East Boundary Rd Drain	Flash
4/30	Franklin Street	Moorabbin	East Boundary Rd Drain	Flash
32	Franklin Street	Moorabbin	East Boundary Rd Drain	Flash
35	Franklin Street	Moorabbin	East Boundary Rd Drain	Flash
33	Gavin Street	Moorabbin	Moorabbin Main Drain	Flash
34	Gavin Street	Moorabbin	Moorabbin Main Drain	Flash
42	Gwenda Avenue	Moorabbin	Moorabbin Main Drain	Flash
45	Gwenda Avenue	Moorabbin	Moorabbin Main Drain	Flash
13	Isabella Street	Moorabbin	Moorabbin Main Drain	Flash
15	Isabella Street	Moorabbin	Moorabbin Main Drain	Flash
17	Isabella Street	Moorabbin	Moorabbin Main Drain	Flash
19	Isabella Street	Moorabbin	Moorabbin Main Drain	Flash
21	Isabella Street	Moorabbin	Moorabbin Main Drain	Flash
22	Isabella Street	Moorabbin	Moorabbin Main Drain	Flash
23	Isabella Street	Moorabbin	Moorabbin Main Drain	Flash
24	Isabella Street	Moorabbin	Moorabbin Main Drain	Flash
25A	Isabella Street	Moorabbin	Moorabbin Main Drain	Flash
26	Isabella Street	Moorabbin	Moorabbin Main Drain	Flash
28	Isabella Street	Moorabbin	Moorabbin Main Drain	Flash
30	Isabella Street	Moorabbin	Moorabbin Main Drain	Flash
1/31	Isabella Street	Moorabbin	Moorabbin East Drain	Flash
32	Isabella Street	Moorabbin	Moorabbin Main Drain	Flash
33	Isabella Street	Moorabbin	Moorabbin East Drain	Flash
34	Isabella Street	Moorabbin	Moorabbin Main Drain	Flash
20	Joan Street	Moorabbin	Moorabbin Main Drain	Flash
24	Joan Street	Moorabbin	Moorabbin Main Drain	Flash
12	Nowra Street	Moorabbin	East Boundary Rd Drain	Flash
14	Nowra Street	Moorabbin	East Boundary Rd Drain	Flash
16	Nowra Street	Moorabbin	East Boundary Rd Drain	Flash
16A	Nowra Street	Moorabbin	East Boundary Rd Drain	Flash
18	Nowra Street	Moorabbin	East Boundary Rd Drain	Flash
17	Rosebud Avenue	Moorabbin	Moorabbin Main Drain	Flash
19	Rosebud Avenue	Moorabbin	Moorabbin Main Drain	Flash
23	Rosebud Avenue	Moorabbin	Moorabbin Main Drain	Flash
72	Rowans Road	Highett	Moorabbin Main Drain	Flash
79	Rowans Road	Moorabbin	Moorabbin Main Drain	Flash
81	Rowans Road	Moorabbin	Moorabbin Main Drain	Flash
83	Rowans Road	Moorabbin	Moorabbin Main Drain	Flash
85	Rowans Road	Moorabbin	Moorabbin Main Drain	Flash
90	Rowans Road	Moorabbin	Moorabbin Main Drain	Flash
92	Rowans Road	Moorabbin	Moorabbin Main Drain	Flash
94	Rowans Road	Moorabbin	Moorabbin Main Drain	Flash
96	Rowans Road	Moorabbin	Moorabbin Main Drain	Flash
1/97	Rowans Road	Moorabbin	Moorabbin Main Drain	Flash

Reside	ential	Comm	ercial	Industrial	Rural	Public Use
Street No. at Risk		Street		Suburb	Along Melbourne Wa Watercourse	ter Flood Ris Type
2/97	Rowans	Road	Моо	rabbin	Moorabbin Main Drain	Flash
3/97	Rowans	Road	Моо	rabbin	Moorabbin Main Drain	Flash
98	Rowans	Road	Moo	rabbin	Moorabbin Main Drain	Flash
100	Rowans	Road	Моо	rabbin	Moorabbin Main Drain	Flash
102	Rowans	Road	Моо	rabbin	Moorabbin Main Drain	Flash
104	Rowans	Road	Моо	rabbin	Moorabbin Main Drain	Flash
106	Rowans	Road	Moo	rabbin	Moorabbin Main Drain	Flash
108	Rowans	Road	Moo	rabbin	Moorabbin Main Drain	Flash
122	Rowans	Road	Moo	rabbin	Moorabbin Main Drain	Flash
124-126	Rowans	Road	Moo	rabbin	Moorabbin East Drain	Flash
159	Rowans	Road	Moo	rabbin	East Boundary Rd Drain	Flash
161	Rowans	Road	Moo	rabbin	East Boundary Rd Drain	Flash
163	Rowans	Road	Моо	rabbin	East Boundary Rd Drain	Flash
526	South R	oad	Моо	rabbin	East Boundary Rd Drain	Flash
528	South R	oad	Moo	rabbin	East Boundary Rd Drain	Flash
530	South R	oad	Moo	rabbin	East Boundary Rd Drain	Flash
532	South R	oad	Moo	rabbin	East Boundary Rd Drain	Flash
534	South R	oad	Moo	rabbin	East Boundary Rd Drain	Flash
536	South R	oad	Moo	rabbin	East Boundary Rd Drain	Flash
6	Teton Co	ourt	High	ett	Moorabbin Main Drain	Flash
8	Teton Co	ourt	High	ett	Moorabbin Main Drain	Flash
10-12	Teton Co	ourt	High	ett	Moorabbin Main Drain	Flash
13	Teton Co	ourt	High	ett	Moorabbin Main Drain	Flash
14-16	Teton Co	ourt	High	ett	Moorabbin Main Drain	Flash
29-31	Wannan	Street	High		Moorabbin Main Drain	Flash
274-276	Wickhan	n Road	High	ett	Moorabbin East Drain	Flash
283-285	Wickhan	n Road	Moo	rabbin	Moorabbin East Drain	Flash
6	Wimmer			rabbin	Moorabbin Main Drain	Flash
8	Wimmer	a Street	Moo	rabbin	Moorabbin Main Drain	Flash
16	Wimmer	a Street	Moo	rabbin	Moorabbin Main Drain	Flash
18	Wimmer	a Street	Moo	rabbin	Moorabbin Main Drain	Flash
20	Wimmer	a Street	Moo	rabbin	Moorabbin Main Drain	Flash

Table C1.2 - Properties at risk of flooding along the Moorabbin Main Drain catchment in the City of Kingston

ISOLATION

110

No major isolation risks exist for areas around Moorabbin during a 1% AEP (100yr ARI) event. Some localised short-duration isolation may occur due to flash flooding.

ESSENTIAL INFRASTRUCTURE

During an event, see the Public Transport Victoria's Website for details on delays or alterations to services. http://ptv.vic.gov.au/live-travel-updates/. A map of Public Transport routes within Kingston

is available via the website at: https://static.ptv.vic.gov.au/siteassets/Maps/Localities/PDFs/23_Kingston_LAM.pdf

Apart from the roads outlined below, all other essential infrastructure and services areas around Moorabbin are expected to remain unaffected by flooding during a 1% AEP (100yr ARI) event.

ROAD CLOSURES

The following roads are subject to closure during flooding around Moorabbin. Check the VicRoads website for more details: http://alerts.vicroads.vic.gov.au/

VicRoads Roads affected in a 1% AEP event				
South Road, Moorabbin at Rowans Road				
Wickham Road, Highett near Chesterville Road				
Chesterville Road, Moorabbin at Keys Road				

Table C1.3 - VicRoads Possible Road Closures during a flooding event

Kingston City Council Roads affected in a 1% AEP event				
MOORABBIN	Exley Drive			
Bruthen Street	Fletcher Street			
Buchan Street	Herne Close			
Bulli Street	Isabella Street			
Doonga Avenue				

Table C1.4 – Kingston City Council Possible Road Closures during a flooding event

FLOOD MITIGATION

No formal Retarding Basins, Pumping Stations or Levees exist around the Moorabbin Main Drain in Moorabbin.

COMMAND, CONTROL & COORDINATION

VICSES will assume overall control of the response to flood incidents. Other agencies will be requested to support operations as detailed in this Plan. Control and coordination of a flood incident shall be carried out at the lowest effective level and in accordance with the State Emergency Response Plan (EMMV Part 3). During significant events, VICSES will conduct incident management using multi-agency resources.

FLOOD IMPACTS & REQUIRED ACTIONS

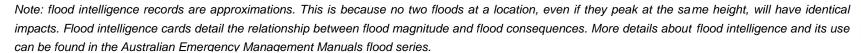
The table below is a breakdown of the number of properties flooded in a 1% AEP (100yr ARI) event. Refer to the following intelligence card/s for Moorabbin for more details.

Land Use Flooded in a 1% AEP Event	Total
Residential	98
Commercial	0
Industrial	12
Public Land	0
Rural	0
Total	110

Table C1.5 – Breakdown of likely land use flooded in the Moorabbin Main Drain Catchment in Kingston during a 1% AEP event

FLOOD INTELLIGENCE CARD - MOORABBIN MAIN DRAIN, MOORABBIN (UNGAUGED)

Version 3 - September 2017





This Flood Intelligence Card publication is presented by the Victoria State Emergency Service for the purpose of disseminating emergency management information. The contents of the information have not been independently verified by the Victoria State Emergency Service. No liability is accepted for any damage, loss or injury caused by errors or omissions in this information or for any action taken by any person in reliance upon it.

CLOSEST RAIN GAUGE	Elster Creek at Elsternwick
LOCATION	Head St & Bridge St pedestrian crossing, Brighton
MELWAY REF:	67 F6

GAUGE NUMBER	229660A
GAUGE TYPE	Rain
TELEMETRIC/MANUAL	Telemetric

Design Rainfall Depths (mm) – Indication of Possible Flooding	Annual Exceedance Probability (% AEP)	Consequence / Impact	Operational Considerations
22mm in 10 mins;	1% AEP (100 year ARI)	Properties Flooded (above 300mm depth) (Properties likely at risk before this Level) 110 Properties in Total	
36mm in 30 mins; 47mm in 1 hour; 59mm in 2 hours; 82mm in 6 hours; or 101mm in 12 hours Note: rainfall depths are a very rough method of estimating flood events and have been used due to the ungagged nature of the catchment. This should be used as a quide only.		East Boundary Rd Drain 13, 1/15, 2/15, 17, 18, 20, 22, 24, 26, 26A & 28 Bruthen Street, Moorabbin 2/5, 7, 23, 25 & 27 Fletcher Street, Moorabbin 26, 28, 1/30, 2/30, 3/30, 4/30, 32 & 35 Franklin Street, Moorabbin 12, 14, 16, 16A & 18 Nowra Street, Moorabbin 526, 528, 530, 532, 534 & 536 South Road, Moorabbin Moorabbin East Drain 274-276 & 283-285 Wickham Road, Highett Moorabbin Main Drain 2/24 Ashlar Road, Moorabbin 5, 7 & 2/12 Baker Street, Moorabbin 10, 21 & 23 Biscop Road, Moorabbin	
galac only.		115, 117 & 119 Chapel Road, Moorabbin48 Clay Street, Moorabbin	

Design Rainfall Depths (mm) – Indication of Possible Flooding	Annual Exceedance Probability (% AEP)	Consequence / Impact	Operational Considerations
		 8 Doonga Avenue, Moorabbin 22 & 44 Fiddes Street, Moorabbin 33 & 34 Gavin Street, Moorabbin 42 & 45 Gwenda Avenue, Moorabbin 13, 15, 17, 19, 21, 22, 23, 24, 25A, 26, 28, 30, 1/31, 32, 33 & 34 Isabella Street, Moorabbin 20 & 24 Joan Street, Moorabbin 17, 19 & 23 Rosebud Avenue, Moorabbin 72, 79, 81, 83, 85, 90, 92, 94, 96, 1/97, 2/97, 3/97, 98, 100, 102, 104, 106, 108, 122, 124-126, 159, 161 & 163 Rowans Road, Highett 6, 8, 10-12, 13 & 14-16 Teton Court, Highett 29-31 Wannan Street, Highett 6, 8, 16, 18 & 20 Wimmera Street, Moorabbin Community Infrastructure Flooded Holmesglen Institute of TAFE, Moorabbin Campus on South Road, Moorabbin internal car-park flooded Water Over Road (above 300mm depth) Chesterville Road, Moorabbin at Keys Road Intersection Wickham Road, Highett near Chesterville Road Bulli Street, Moorabbin near Isabella Street Isabella Street, Moorabbin with significant levels Doonga Avenue, Moorabbin Herne Close, Moorabbin Fletcher Street, Moorabbin Buchan Street, Moorabbin Bruthen Street, Moorabbin Bruthen Street, Moorabbin Bruthen Street, Moorabbin South Road, Moorabbin at Rowans Road Exley Drive, Moorabbin 	

Table C1.6 – Breakdown of possible consequences at various rainfall intensities around Moorabbin with operational considerations

APPENDIX C2 – HEATHERTON MAIN DRAIN FLOOD EMERGENCY PLAN

OVERVIEW OF FLOODING CONSEQUENCES

Heatherton Main Drain, with a long catchment area spanning half the length of the City of Kingston begins in Bentleigh East in the City of Glen Eira. The Drain enters the Municipality at the intersection of Warrigal & South Roads where it enters the South Road Retarding Basin. This large retarding basin mitigates flooding along a stretch of the drainage network to the south along Warrigal Road.

Heatherton Main Drain has a number of connecting drains including the Swamp Road and Argus Street Drains. Cochranes Road in Moorabbin is an area of risk along the Swamp Road Drain. At the join of the Argus Street Drain and Heatherton Drain is the Argus Street Retarding Basin. If the Retarding Basin has reached capacity, floodwaters will flow overland across Centre Dandenong Road to the southeast where the Southern Road Retarding Basin is located. From this point the impact to residential properties increases. The drain continues south before joining Mordialloc Creek in Mordialloc. The lower region of Mordialloc contains a light industrial zone with a number of businesses at risk in this relatively flat area.

A river level gauge is located at the Southern Road Retarding Basin and may give an indication of the impacts experienced. It is not used for flood warning because of the way the catchment responds to flash flooding.

WARNING TIMES

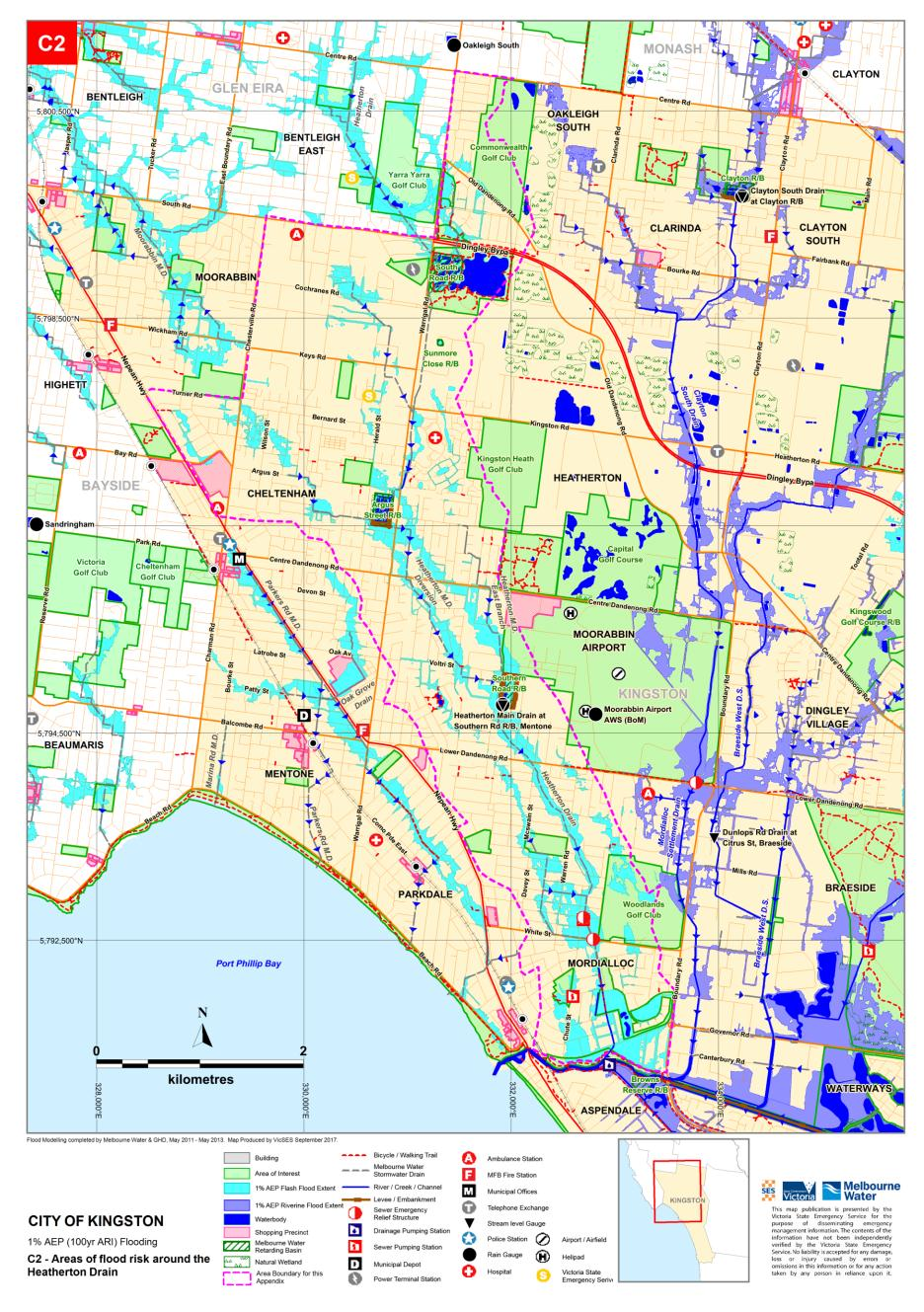
Whilst there are hydrographic/telemetry stations (river gauges) within the municipality, Melbourne Water does not provide any flood warning service at this point, due to the generally short warning times available.

Hydrographic Monitoring Station	Station No.	Location	Stream Level & Flow Gauge	Rain Gauge	Tide Gauge	Melway Reference
Heatherton Main Drain at Mentone	228262A	At the Southern Rd Retarding Basin, end of Craigmore Avenue, Mentone	✓	✓		87 E5
Oakleigh South	586185	South East Water's Moorabbin Reservoir, Warrigal Road, Bentleigh East		✓		78 E1

Table C2.1 – Hydrographic Monitoring Stations within the Heatherton Main Drain catchment

These Gauges may provide some warning of expected flooding. See the Melbourne Water website for more information on these gauges: http://www.melbournewater.com.au/waterdata/rainfallandriverleveldata/Pages/Rainfall-and-river-level-new.aspx. It is advised that residents monitor the Bureau of Meteorology's website http://www.bom.gov.au/ and the VicEmergency website https://emergency.vic.gov.au/ or VicSES website https://e

AREAS AT FLOOD RISK



 $\label{eq:Figure C2-Areas} \textbf{Figure C2-Areas of flood risk around Heatherton Drain in the City of Kingston}$

PROPERTIES AT FLOOD RISK

Properties listed in the table below are at risk from flooding around the Heatherton Main Drain. As more intelligence becomes available, this list may change. This table has been populated based on modelling work as part of the Mordialloc Settlement Drain (Melbourne Water and GHD, May 2013) flood mapping and risk assessment programs.

This Property Flood Risk Table is presented by the Victoria State Emergency Service for the purpose of disseminating emergency management information. The contents of the information have not been independently verified by the Victoria State Emergency Service. No liability is accepted for any damage, loss or injury caused by errors or omissions in this information or for any action taken by any person in reliance upon it.

Properties	at risk from	Flooding over 300	mm depth during a 1% Al	EP event	
Reside	ential	Commercial	Industrial	Rural	Public Use
Street No. at Risk		Street	Suburb	Along Melbourne Water Watercourse	Flood Risk Type
1	Abercromb	oie Street	Oakleigh South	Victor Rd Drain	Flash
2	Abercromb	oie Street	Oakleigh South	Victor Rd Drain	Flash
9	Alex Aven	ue	Moorabbin	Swamp Rd Drain	Flash
11	Alex Aven	ue	Moorabbin	Swamp Rd Drain	Flash
3/11	Alma Road	d	Parkdale	Heatherton Main Drain	Flash
15	Alma Road	d	Parkdale	Heatherton Main Drain	Flash
1	Axford Cre	escent	Oakleigh South	Victor Rd Drain	Flash
3	Axford Cre	escent	Oakleigh South	Victor Rd Drain	Flash
30	Balmoral [Orive	Parkdale	Heatherton Main Drain	Flash
32	Balmoral [Orive	Parkdale	Heatherton Main Drain	Flash
34	Balmoral [Orive	Parkdale	Heatherton Main Drain	Flash
10/111	Barkly Stre	eet	Mordialloc	Heatherton Main Drain	Flash
11/111	Barkly Stre	eet	Mordialloc	Heatherton Main Drain	Flash
1	Beach Ave	enue	Mordialloc	Heatherton Main Drain	Flash
3	Beach Ave	enue	Mordialloc	Heatherton Main Drain	Flash
18-20	Beach Ave	enue	Mordialloc	Heatherton Main Drain	Flash
22	Beach Ave	enue	Mordialloc	Heatherton Main Drain	Flash
23	Bear Stree	et	Mordialloc	Heatherton Main Drain	Flash
7/24	Bear Stree	et	Mordialloc	Heatherton Main Drain	Flash
8/24	Bear Stree	et	Mordialloc	Heatherton Main Drain	Flash
9/24	Bear Stree	et	Mordialloc	Heatherton Main Drain	Flash
10/24	Bear Stree	et	Mordialloc	Heatherton Main Drain	Flash
11/24	Bear Stree	et	Mordialloc	Heatherton Main Drain	Flash
12/24	Bear Stree	et	Mordialloc	Heatherton Main Drain	Flash
25	Bear Stree	et	Mordialloc	Heatherton Main Drain	Flash
30	Bear Stree	et	Mordialloc	Heatherton Main Drain	Flash
56	Bear Stree	et	Mordialloc	Heatherton Main Drain	Flash
1/61	Bear Stree	et	Mordialloc	Heatherton Main Drain	Flash
2/61	Bear Stree	et	Mordialloc	Heatherton Main Drain	Flash
3/61	Bear Stree	et	Mordialloc	Heatherton Main Drain	Flash
4/61	Bear Stree	et	Mordialloc	Heatherton Main Drain	Flash
5/61	Bear Stree	et	Mordialloc	Heatherton Main Drain	Flash
63	Bear Stree	et	Mordialloc	Heatherton Main Drain	Flash

Properties at risk from Flooding over 300mm depth during a 1% AEP event						
Reside	ential Commercial	Industrial	Rural	Public Use		
Street No. at Risk	Street	Suburb	Along Melbourne Water Watercourse	Flood Risk Type		
2/3	Belle Crescent	Mordialloc	Heatherton Main Drain	Flash		
5	Belle Crescent	Mordialloc	Heatherton Main Drain	Flash		
1/7	Belle Crescent	Mordialloc	Heatherton Main Drain	Flash		
2/7	Belle Crescent	Mordialloc	Heatherton Main Drain	Flash		
9A	Belle Crescent	Mordialloc	Heatherton Main Drain	Flash		
9B	Belle Crescent	Mordialloc	Heatherton Main Drain	Flash		
1/17	Belle Crescent	Mordialloc	Heatherton Main Drain	Flash		
2/17	Belle Crescent	Mordialloc	Heatherton Main Drain	Flash		
19	Belle Crescent	Mordialloc	Heatherton Main Drain	Flash		
4/19	Belle Crescent	Mordialloc	Heatherton Main Drain	Flash		
2/21	Belle Crescent	Mordialloc	Heatherton Main Drain	Flash		
2	Bernard Street	Cheltenham	Argus St Drain	Flash		
4	Bernard Street	Cheltenham	Argus St Drain	Flash		
1	Bertram Street	Mordialloc	Heatherton Main Drain	Flash		
2	Bertram Street	Mordialloc	Heatherton Main Drain	Flash		
3	Bertram Street	Mordialloc	Heatherton Main Drain	Flash		
4	Bertram Street	Mordialloc	Heatherton Main Drain	Flash		
5	Bertram Street	Mordialloc	Heatherton Main Drain	Flash		
6	Bertram Street	Mordialloc	Heatherton Main Drain	Flash		
7	Bertram Street	Mordialloc	Heatherton Main Drain	Flash		
8	Bertram Street	Mordialloc	Heatherton Main Drain	Flash		
9	Bertram Street	Mordialloc	Heatherton Main Drain	Flash		
10	Bertram Street	Mordialloc	Heatherton Main Drain	Flash		
86	Blackwood Avenue	Mentone	Heatherton Main Drain	Flash		
88	Blackwood Avenue	Mentone	Heatherton Main Drain	Flash		
11	Boundary Road	Mordialloc	Heatherton Main Drain	Flash		
13	Boundary Road	Mordialloc	Heatherton Main Drain	Flash		
15	Boundary Road	Mordialloc	Heatherton Main Drain	Flash		
17	Boundary Road	Mordialloc	Heatherton Main Drain	Flash		
3A	Bradshaw Street	Mordialloc	Heatherton Main Drain	Flash		
5	Bradshaw Street	Mordialloc	Heatherton Main Drain	Flash		
7	Bradshaw Street	Mordialloc	Heatherton Main Drain	Flash		
1/9	Bradshaw Street	Mordialloc	Heatherton Main Drain	Flash		
2/9	Bradshaw Street	Mordialloc	Heatherton Main Drain	Flash		
3/9	Bradshaw Street	Mordialloc	Heatherton Main Drain	Flash		
4/9	Bradshaw Street	Mordialloc	Heatherton Main Drain	Flash		
5/9	Bradshaw Street	Mordialloc	Heatherton Main Drain	Flash		
6/9	Bradshaw Street	Mordialloc	Heatherton Main Drain	Flash		
7/9	Bradshaw Street	Mordialloc	Heatherton Main Drain	Flash		
8/9	Bradshaw Street	Mordialloc	Heatherton Main Drain	Flash		
9/9	Bradshaw Street	Mordialloc	Heatherton Main Drain	Flash		
10/9	Bradshaw Street	Mordialloc	Heatherton Main Drain	Flash		

Properties at risk from Flooding over 300mm depth during a 1% AEP event				
Resid	ential Commercial	Industrial	Rural	Public Use
Street No. at Risk	Street	Suburb	Along Melbourne Water Watercourse	Flood Risk Type
11/9	Bradshaw Street	Mordialloc	Heatherton Main Drain	Flash
12/9	Bradshaw Street	Mordialloc	Heatherton Main Drain	Flash
13/9	Bradshaw Street	Mordialloc	Heatherton Main Drain	Flash
14/9	Bradshaw Street	Mordialloc	Heatherton Main Drain	Flash
15/9	Bradshaw Street	Mordialloc	Heatherton Main Drain	Flash
11	Bradshaw Street	Mordialloc	Heatherton Main Drain	Flash
13	Bradshaw Street	Mordialloc	Heatherton Main Drain	Flash
15	Bradshaw Street	Mordialloc	Heatherton Main Drain	Flash
17	Bradshaw Street	Mordialloc	Heatherton Main Drain	Flash
19	Bradshaw Street	Mordialloc	Heatherton Main Drain	Flash
21	Bradshaw Street	Mordialloc	Heatherton Main Drain	Flash
23	Bradshaw Street	Mordialloc	Heatherton Main Drain	Flash
36	Brampton Street	Cheltenham	Heatherton Main Drain	Flash
37	Brampton Street	Cheltenham	Heatherton Main Drain	Flash
38	Brampton Street	Cheltenham	Heatherton Main Drain	Flash
38A	Brampton Street	Cheltenham	Heatherton Main Drain	Flash
42	Brampton Street	Cheltenham	Heatherton Main Drain	Flash
2	Brisbane Terrace	Parkdale	Heatherton Main Drain	Flash
46	Brownfield Street	Mordialloc	Heatherton Main Drain	Flash
46A	Brownfield Street	Mordialloc	Heatherton Main Drain	Flash
46B	Brownfield Street	Mordialloc	Heatherton Main Drain	Flash
48	Brownfield Street	Mordialloc	Heatherton Main Drain	Flash
59	Brownfield Street	Mordialloc	Heatherton Main Drain	Flash
61	Brownfield Street	Mordialloc	Heatherton Main Drain	Flash
63	Brownfield Street	Mordialloc	Heatherton Main Drain	Flash
15	Cedar Street	Mentone	Heatherton Main Drain	Flash
1/20	Cedric Street	Parkdale	McKay St Drain	Flash
2/20	Cedric Street	Parkdale	McKay St Drain	Flash
3/20	Cedric Street	Parkdale	McKay St Drain	Flash
4/20	Cedric Street	Parkdale	McKay St Drain	Flash
22	Cedric Street	Parkdale	McKay St Drain	Flash
45	Cedric Street	Mordialloc	Heatherton Main Drain	Flash
47	Cedric Street	Mordialloc	Heatherton Main Drain	Flash
48	Cedric Street	Mordialloc	Heatherton Main Drain	Flash
49	Cedric Street	Mordialloc	Heatherton Main Drain	Flash
50	Cedric Street	Mordialloc	Heatherton Main Drain	Flash
51	Cedric Street	Mordialloc	Heatherton Main Drain	Flash
52	Cedric Street	Mordialloc	Heatherton Main Drain	Flash
53	Cedric Street	Mordialloc	Heatherton Main Drain	Flash
54	Cedric Street	Mordialloc	Heatherton Main Drain	Flash
55	Cedric Street	Mordialloc	Heatherton Main Drain	Flash
	Centre Dandenong Road		Heatherton Main Drain	
159	Centre Dandenong Road	Cheltenham	Heatherton Main Dialii	Flash

Properties at risk from Flooding over 300mm depth during a 1% AEP event				
Reside	ntial Commercial	Industrial	Rural	Public Use
Street No. at Risk	Street	Suburb	Along Melbourne Water Watercourse	Flood Risk Type
161	Centre Dandenong Road	Cheltenham	Heatherton Main Drain	Flash
204	Centre Dandenong Road	Cheltenham	Heatherton Main Drain	Flash
206	Centre Dandenong Road	Cheltenham	Heatherton Main Drain	Flash
208	Centre Dandenong Road	Cheltenham	Heatherton Main Drain	Flash
210	Centre Dandenong Road	Cheltenham	Heatherton Main Drain	Flash
212	Centre Dandenong Road	Cheltenham	Heatherton Main Drain	Flash
6	Chelsea Street	Cheltenham	Argus St Drain	Flash
8	Chelsea Street	Cheltenham	Argus St Drain	Flash
12	Chelsea Street	Cheltenham	Argus St Drain	Flash
2	Chute Street	Mordialloc	Heatherton Main Drain	Flash
1/4	Chute Street	Mordialloc	Heatherton Main Drain	Flash
2/4	Chute Street	Mordialloc	Heatherton Main Drain	Flash
6A	Chute Street	Mordialloc	Heatherton Main Drain	Flash
8	Chute Street	Mordialloc	Heatherton Main Drain	Flash
10A	Chute Street	Mordialloc	Heatherton Main Drain	Flash
10B	Chute Street	Mordialloc	Heatherton Main Drain	Flash
12	Chute Street	Mordialloc	Heatherton Main Drain	Flash
12A	Chute Street	Mordialloc	Heatherton Main Drain	Flash
14	Chute Street	Mordialloc	Heatherton Main Drain	Flash
1/16	Chute Street	Mordialloc	Heatherton Main Drain	Flash
2/16	Chute Street	Mordialloc	Heatherton Main Drain	Flash
1/18-24	Chute Street	Mordialloc	Heatherton Main Drain	Flash
2/18-24	Chute Street	Mordialloc	Heatherton Main Drain	Flash
3/18-24	Chute Street	Mordialloc	Heatherton Main Drain	Flash
4/18-24	Chute Street	Mordialloc	Heatherton Main Drain	Flash
6/18-24	Chute Street	Mordialloc	Heatherton Main Drain	Flash
7/18-24	Chute Street	Mordialloc	Heatherton Main Drain	Flash
8/18-24	Chute Street	Mordialloc	Heatherton Main Drain	Flash
9/18-24	Chute Street	Mordialloc	Heatherton Main Drain	Flash
10/18-24	Chute Street	Mordialloc	Heatherton Main Drain	Flash
11/18-24	Chute Street	Mordialloc	Heatherton Main Drain	Flash
12/18-24	Chute Street	Mordialloc	Heatherton Main Drain	Flash
13/18-24	Chute Street	Mordialloc	Heatherton Main Drain	Flash
14/18-24	Chute Street	Mordialloc	Heatherton Main Drain	Flash
15/18-24	Chute Street	Mordialloc	Heatherton Main Drain	Flash
16/18-24	Chute Street	Mordialloc	Heatherton Main Drain	Flash
26	Chute Street	Mordialloc	Heatherton Main Drain	Flash
28	Chute Street	Mordialloc	Heatherton Main Drain	Flash
29	Chute Street	Mordialloc	Heatherton Main Drain	Flash
31	Chute Street	Mordialloc	Heatherton Main Drain	Flash
31A	Chute Street	Mordialloc	Heatherton Main Drain	Flash

Properties at risk from Flooding over 300mm depth during a 1% AEP event				
Reside	ential Commercial	Industrial	Rural	Public Use
Street No. at Risk	Street	Suburb	Along Melbourne Water Watercourse	Flood Risk Type
32A	Chute Street	Mordialloc	Heatherton Main Drain	Flash
33	Chute Street	Mordialloc	Heatherton Main Drain	Flash
35B	Chute Street	Mordialloc	Heatherton Main Drain	Flash
37C	Chute Street	Mordialloc	Heatherton Main Drain	Flash
2/43	Chute Street	Mordialloc	Heatherton Main Drain	Flash
45	Chute Street	Mordialloc	Heatherton Main Drain	Flash
1/47	Chute Street	Mordialloc	Heatherton Main Drain	Flash
2/47	Chute Street	Mordialloc	Heatherton Main Drain	Flash
65	Chute Street	Mordialloc	Heatherton Main Drain	Flash
67	Chute Street	Mordialloc	Heatherton Main Drain	Flash
69	Chute Street	Mordialloc	Heatherton Main Drain	Flash
1/73	Chute Street	Mordialloc	Heatherton Main Drain	Flash
2/73	Chute Street	Mordialloc	Heatherton Main Drain	Flash
75	Chute Street	Mordialloc	Heatherton Main Drain	Flash
77	Chute Street	Mordialloc	Heatherton Main Drain	Flash
79	Chute Street	Mordialloc	Heatherton Main Drain	Flash
81	Chute Street	Mordialloc	Heatherton Main Drain	Flash
1/83	Chute Street	Mordialloc	Heatherton Main Drain	Flash
2/83	Chute Street	Mordialloc	Heatherton Main Drain	Flash
85A	Chute Street	Mordialloc	Heatherton Main Drain	Flash
1/87	Chute Street	Mordialloc	Heatherton Main Drain	Flash
2/87	Chute Street	Mordialloc	Heatherton Main Drain	Flash
89	Chute Street	Mordialloc	Heatherton Main Drain	Flash
97	Chute Street	Mordialloc	Heatherton Main Drain	Flash
1/99	Chute Street	Mordialloc	Heatherton Main Drain	Flash
101	Chute Street	Mordialloc	Heatherton Main Drain	Flash
103	Chute Street	Mordialloc	Heatherton Main Drain	Flash
2/104	Chute Street	Mordialloc	Heatherton Main Drain	Flash
3/104	Chute Street	Mordialloc	Heatherton Main Drain	Flash
4/104	Chute Street	Mordialloc	Heatherton Main Drain	Flash
105	Chute Street	Mordialloc	Heatherton Main Drain	Flash
106	Chute Street	Mordialloc	Heatherton Main Drain	Flash
106A	Chute Street	Mordialloc	Heatherton Main Drain	Flash
107	Chute Street	Mordialloc	Heatherton Main Drain	Flash
108	Chute Street	Mordialloc	Heatherton Main Drain	Flash
1/110	Chute Street	Mordialloc	Heatherton Main Drain	Flash
2/110	Chute Street	Mordialloc	Heatherton Main Drain	Flash
112	Chute Street	Mordialloc	Heatherton Main Drain	Flash
114	Chute Street	Mordialloc	Heatherton Main Drain	Flash
116	Chute Street	Mordialloc	Heatherton Main Drain	Flash
118	Chute Street	Mordialloc	Heatherton Main Drain	Flash
120	Chute Street	Mordialloc	Heatherton Main Drain	Flash

Properties at risk from Flooding over 300mm depth during a 1% AEP event				
Reside	ential Commercial	Industrial	Rural	Public Use
Street No. at Risk	Street	Suburb	Along Melbourne Water Watercourse	Flood Risk Type
122	Chute Street	Mordialloc	Heatherton Main Drain	Flash
124	Chute Street	Mordialloc	Heatherton Main Drain	Flash
126	Chute Street	Mordialloc	Heatherton Main Drain	Flash
128	Chute Street	Mordialloc	Heatherton Main Drain	Flash
130	Chute Street	Mordialloc	Heatherton Main Drain	Flash
134	Chute Street	Mordialloc	Heatherton Main Drain	Flash
134A	Chute Street	Mordialloc	Heatherton Main Drain	Flash
136B	Chute Street	Mordialloc	Heatherton Main Drain	Flash
136A	Chute Street	Mordialloc	Heatherton Main Drain	Flash
2/138	Chute Street	Mordialloc	Heatherton Main Drain	Flash
140	Chute Street	Mordialloc	Heatherton Main Drain	Flash
142	Chute Street	Mordialloc	Heatherton Main Drain	Flash
1/144	Chute Street	Mordialloc	Heatherton Main Drain	Flash
146	Chute Street	Mordialloc	Heatherton Main Drain	Flash
154	Chute Street	Mordialloc	Heatherton Main Drain	Flash
156	Chute Street	Mordialloc	Heatherton Main Drain	Flash
1	Clare Street	Parkdale	Heatherton Main Drain	Flash
2C	Clare Street	Parkdale	Heatherton Main Drain	Flash
2	Clare Street	Parkdale	Heatherton Main Drain	Flash
4/3	Clare Street	Parkdale	Heatherton Main Drain	Flash
2/4	Clare Street	Parkdale	Heatherton Main Drain	Flash
59	Cochranes Road	Moorabbin	Swamp Rd Drain	Flash
63	Cochranes Road	Moorabbin	Swamp Rd Drain	Flash
65	Cochranes Road	Moorabbin	Swamp Rd Drain	Flash
21	Cox Street	Cheltenham	Heatherton Main Drain	Flash
23	Cox Street	Cheltenham	Heatherton Main Drain	Flash
24	Cox Street	Cheltenham	Heatherton Main Drain	Flash
25	Cox Street	Cheltenham	Heatherton Main Drain	Flash
26	Cox Street	Cheltenham	Heatherton Main Drain	Flash
27	Cox Street	Cheltenham	Heatherton Main Drain	Flash
1/29	Cox Street	Cheltenham	Heatherton Main Drain	Flash
2/29	Cox Street	Cheltenham	Heatherton Main Drain	Flash
13	Craigmore Avenue	Mentone	Heatherton Main Drain	Flash
15	Craigmore Avenue	Mentone	Heatherton Main Drain	Flash
1/1	Crown Avenue	Mordialloc	Heatherton Main Drain	Flash
2/2	Crown Avenue	Mordialloc	Heatherton Main Drain	Flash
4	Crown Avenue	Mordialloc	Heatherton Main Drain	Flash
1/6	Crown Avenue	Mordialloc	Heatherton Main Drain	Flash
2/6	Crown Avenue	Mordialloc	Heatherton Main Drain	Flash
3/6	Crown Avenue	Mordialloc	Heatherton Main Drain	Flash
4/6	Crown Avenue	Mordialloc	Heatherton Main Drain	Flash
1/8	Crown Avenue	Mordialloc	Heatherton Main Drain	Flash

Properties at risk from Flooding over 300mm depth during a 1% AEP event				
Reside	ential Commercial	Industrial	Rural	Public Use
Street No. at Risk	Street	Suburb	Along Melbourne Water Watercourse	Flood Risk Type
2/8	Crown Avenue	Mordialloc	Heatherton Main Drain	Flash
3/8	Crown Avenue	Mordialloc	Heatherton Main Drain	Flash
4/8	Crown Avenue	Mordialloc	Heatherton Main Drain	Flash
1/10	Crown Avenue	Mordialloc	Heatherton Main Drain	Flash
2/10	Crown Avenue	Mordialloc	Heatherton Main Drain	Flash
3/10	Crown Avenue	Mordialloc	Heatherton Main Drain	Flash
3/12	Crown Avenue	Mordialloc	Heatherton Main Drain	Flash
8	Daniel Court	Mentone	Heatherton Main Drain	Flash
10	Daniel Court	Mentone	Heatherton Main Drain	Flash
12	Daniel Court	Mentone	Heatherton Main Drain	Flash
1/70	Davey Street	Parkdale	Heatherton Main Drain	Flash
2/70	Davey Street	Parkdale	Heatherton Main Drain	Flash
3/70	Davey Street	Parkdale	Heatherton Main Drain	Flash
8	Edward Street	Mordialloc	Heatherton Main Drain	Flash
9	Edward Street	Mordialloc	Heatherton Main Drain	Flash
10	Edward Street	Mordialloc	Heatherton Main Drain	Flash
11	Edward Street	Mordialloc	Heatherton Main Drain	Flash
31	Ellen Street	Parkdale	Heatherton Main Drain	Flash
33	Ellen Street	Parkdale	Heatherton Main Drain	Flash
11	Elliot Street	Parkdale	McKay St Drain	Flash
13	Elliot Street	Parkdale	McKay St Drain	Flash
14	Elliot Street	Parkdale	McKay St Drain	Flash
15	Elliot Street	Parkdale	McKay St Drain	Flash
1/16	Elliot Street	Parkdale	McKay St Drain	Flash
46	Elliot Street	Mordialloc	Heatherton Main Drain	Flash
48	Elliot Street	Mordialloc	Heatherton Main Drain	Flash
6	Eunice Drive	Cheltenham	Heatherton Main Drain	Flash
8	Eunice Drive	Cheltenham	Heatherton Main Drain	Flash
10	Eunice Drive	Cheltenham	Heatherton Main Drain	Flash
12	Eunice Drive	Cheltenham	Heatherton Main Drain	Flash
14	Eunice Drive	Cheltenham	Heatherton Main Drain	Flash
16	Eunice Drive	Cheltenham	Heatherton Main Drain	Flash
17	Eunice Drive	Cheltenham	Heatherton Main Drain	Flash
18	Eunice Drive	Cheltenham	Heatherton Main Drain	Flash
1	Gainsborough Road	Mentone	Heatherton Main Drain	Flash
2	Gainsborough Road	Mentone	Heatherton Main Drain	Flash
2	Gipps Avenue	Mordialloc	Heatherton Main Drain	Flash
3	Gipps Avenue	Mordialloc	Heatherton Main Drain	Flash
1/4	Gipps Avenue	Mordialloc	Heatherton Main Drain	Flash
2/4	Gipps Avenue	Mordialloc	Heatherton Main Drain	Flash
3/4	Gipps Avenue	Mordialloc	Heatherton Main Drain	Flash
4/4	Gipps Avenue	Mordialloc	Heatherton Main Drain	Flash

Properties at risk from Flooding over 300mm depth during a 1% AEP event				
Reside	ential Commercial	Industrial	Rural	Public Use
Street No. at Risk	Street	Suburb	Along Melbourne Water Watercourse	Flood Risk Type
5/4	Gipps Avenue	Mordialloc	Heatherton Main Drain	Flash
6/4	Gipps Avenue	Mordialloc	Heatherton Main Drain	Flash
7/4	Gipps Avenue	Mordialloc	Heatherton Main Drain	Flash
8/4	Gipps Avenue	Mordialloc	Heatherton Main Drain	Flash
9/4	Gipps Avenue	Mordialloc	Heatherton Main Drain	Flash
10/4	Gipps Avenue	Mordialloc	Heatherton Main Drain	Flash
11/4	Gipps Avenue	Mordialloc	Heatherton Main Drain	Flash
12/4	Gipps Avenue	Mordialloc	Heatherton Main Drain	Flash
13/4	Gipps Avenue	Mordialloc	Heatherton Main Drain	Flash
14/4	Gipps Avenue	Mordialloc	Heatherton Main Drain	Flash
15/4	Gipps Avenue	Mordialloc	Heatherton Main Drain	Flash
16/4	Gipps Avenue	Mordialloc	Heatherton Main Drain	Flash
17/4	Gipps Avenue	Mordialloc	Heatherton Main Drain	Flash
18/4	Gipps Avenue	Mordialloc	Heatherton Main Drain	Flash
19/4	Gipps Avenue	Mordialloc	Heatherton Main Drain	Flash
20/4	Gipps Avenue	Mordialloc	Heatherton Main Drain	Flash
21/4	Gipps Avenue	Mordialloc	Heatherton Main Drain	Flash
22/4	Gipps Avenue	Mordialloc	Heatherton Main Drain	Flash
23/4	Gipps Avenue	Mordialloc	Heatherton Main Drain	Flash
1/5	Gipps Avenue	Mordialloc	Heatherton Main Drain	Flash
2/5	Gipps Avenue	Mordialloc	Heatherton Main Drain	Flash
3/5	Gipps Avenue	Mordialloc	Heatherton Main Drain	Flash
7	Gipps Avenue	Mordialloc	Heatherton Main Drain	Flash
8	Gipps Avenue	Mordialloc	Heatherton Main Drain	Flash
1/9	Gipps Avenue	Mordialloc	Heatherton Main Drain	Flash
2/9	Gipps Avenue	Mordialloc	Heatherton Main Drain	Flash
3/9	Gipps Avenue	Mordialloc	Heatherton Main Drain	Flash
4/9	Gipps Avenue	Mordialloc	Heatherton Main Drain	Flash
10	Gipps Avenue	Mordialloc	Heatherton Main Drain	Flash
1/11	Gipps Avenue	Mordialloc	Heatherton Main Drain	Flash
2/11	Gipps Avenue	Mordialloc	Heatherton Main Drain	Flash
3/11	Gipps Avenue	Mordialloc	Heatherton Main Drain	Flash
12	Gipps Avenue	Mordialloc	Heatherton Main Drain	Flash
1/14	Gipps Avenue	Mordialloc	Heatherton Main Drain	Flash
2/14	Gipps Avenue	Mordialloc	Heatherton Main Drain	Flash
3/14	Gipps Avenue	Mordialloc	Heatherton Main Drain	Flash
4/14	Gipps Avenue	Mordialloc	Heatherton Main Drain	Flash
5/14	Gipps Avenue	Mordialloc	Heatherton Main Drain	Flash
16	Gipps Avenue	Mordialloc	Heatherton Main Drain	Flash
18	Gipps Avenue	Mordialloc	Heatherton Main Drain	Flash
1/21	Gipps Avenue	Mordialloc	Heatherton Main Drain	Flash
2/21	Gipps Avenue	Mordialloc	Heatherton Main Drain	Flash

Properties at risk from Flooding over 300mm depth during a 1% AEP event				
Reside	ential Commercial	Industrial	Rural	Public Use
Street No. at Risk	Street	Suburb	Along Melbourne Water Watercourse	Flood Risk Type
3/21	Gipps Avenue	Mordialloc	Heatherton Main Drain	Flash
24	Gipps Avenue	Mordialloc	Heatherton Main Drain	Flash
6	Glyn Court	Cheltenham	Argus St Drain	Flash
9	Glyn Court	Cheltenham	Argus St Drain	Flash
1	Governor Road	Mordialloc	Heatherton Main Drain	Flash
3	Governor Road	Mordialloc	Heatherton Main Drain	Flash
5B	Governor Road	Mordialloc	Heatherton Main Drain	Flash
5A	Governor Road	Mordialloc	Heatherton Main Drain	Flash
1/7	Governor Road	Mordialloc	Heatherton Main Drain	Flash
2/7	Governor Road	Mordialloc	Heatherton Main Drain	Flash
3/7	Governor Road	Mordialloc	Heatherton Main Drain	Flash
4/7	Governor Road	Mordialloc	Heatherton Main Drain	Flash
9	Governor Road	Mordialloc	Heatherton Main Drain	Flash
11	Governor Road	Mordialloc	Heatherton Main Drain	Flash
13	Governor Road	Mordialloc	Heatherton Main Drain	Flash
15	Governor Road	Mordialloc	Heatherton Main Drain	Flash
17	Governor Road	Mordialloc	Heatherton Main Drain	Flash
1/19	Governor Road	Mordialloc	Heatherton Main Drain	Flash
2/19	Governor Road	Mordialloc	Heatherton Main Drain	Flash
3/19	Governor Road	Mordialloc	Heatherton Main Drain	Flash
4/19	Governor Road	Mordialloc	Heatherton Main Drain	Flash
5/19	Governor Road	Mordialloc	Heatherton Main Drain	Flash
6/19	Governor Road	Mordialloc	Heatherton Main Drain	Flash
7/19	Governor Road	Mordialloc	Heatherton Main Drain	Flash
8/19	Governor Road	Mordialloc	Heatherton Main Drain	Flash
9/19	Governor Road	Mordialloc	Heatherton Main Drain	Flash
10/19	Governor Road	Mordialloc	Heatherton Main Drain	Flash
11/19	Governor Road	Mordialloc	Heatherton Main Drain	Flash
12/19	Governor Road	Mordialloc	Heatherton Main Drain	Flash
13/19	Governor Road	Mordialloc	Heatherton Main Drain	Flash
21	Governor Road	Mordialloc	Heatherton Main Drain	Flash
27	Governor Road	Mordialloc	Heatherton Main Drain	Flash
29	Governor Road	Mordialloc	Heatherton Main Drain	Flash
47	Governor Road	Mordialloc	Heatherton Main Drain	Flash
49	Governor Road	Mordialloc	Heatherton Main Drain	Flash
1/51	Governor Road	Mordialloc	Heatherton Main Drain	Flash
2/51	Governor Road	Mordialloc	Heatherton Main Drain	Flash
53	Governor Road	Mordialloc	Heatherton Main Drain	Flash
55	Governor Road	Mordialloc	Heatherton Main Drain	Flash
60-68	Governor Road	Mordialloc	Heatherton Main Drain	Flash
78	Governor Road	Mordialloc	Heatherton Main Drain	Flash
80	Governor Road	Mordialloc	Heatherton Main Drain	Flash

Properties at risk from Flooding over 300mm depth during a 1% AEP event				
Reside	ential Commercial	Industrial	Rural Pub	lic Use
Street No. at Risk	Street	Suburb	Along Melbourne Water Watercourse	Flood Risk Type
82	Governor Road	Mordialloc	Heatherton Main Drain	Flash
84	Governor Road	Mordialloc	Heatherton Main Drain	Flash
86	Governor Road	Mordialloc	Heatherton Main Drain	Flash
88	Governor Road	Mordialloc	Heatherton Main Drain	Flash
90-94	Governor Road	Mordialloc	Heatherton Main Drain	Flash
27B	Grange Road	Cheltenham	Heatherton Main Drain East Branch	Flash
27	Grange Road	Cheltenham	Heatherton Main Drain East Branch	Flash
29A	Grange Road	Cheltenham	Heatherton Main Drain East Branch	Flash
31-33	Grange Road	Cheltenham	Heatherton Main Drain East Branch	Flash
7	Grey Street	Parkdale	Heatherton Main Drain	Flash
12	Grey Street	Parkdale	Heatherton Main Drain	Flash
14	Grey Street	Parkdale	Heatherton Main Drain	Flash
16	Grey Street	Parkdale	Heatherton Main Drain	Flash
38	Herald Street	Cheltenham	Heatherton Main Drain	Flash
1/40	Herald Street	Cheltenham	Heatherton Main Drain	Flash
2/40	Herald Street	Cheltenham	Heatherton Main Drain	Flash
74	Herald Street	Cheltenham	Heatherton Main Drain	Flash
76	Herald Street	Cheltenham	Heatherton Main Drain	Flash
24-26	Hibiscus Avenue	Cheltenham	Heatherton Main Drain East Branch	Flash
28	Hibiscus Avenue	Cheltenham	Heatherton Main Drain East Branch	Flash
30	Hibiscus Avenue	Cheltenham	Heatherton Main Drain East Branch	Flash
1/1	Jennifer Avenue	Parkdale	Heatherton Main Drain	Flash
3/1	Jennifer Avenue	Parkdale	Heatherton Main Drain	Flash
4/1	Jennifer Avenue	Parkdale	Heatherton Main Drain	Flash
1/1-3	Karen Street	Highett	Argus St Drain	Flash
2/1-3	Karen Street	Highett	Argus St Drain	Flash
3/1-3	Karen Street	Highett	Argus St Drain	Flash
13	Keamy Avenue	Cheltenham	Argus St Drain	Flash
15	Keamy Avenue	Cheltenham	Argus St Drain	Flash
17	Keamy Avenue	Cheltenham	Argus St Drain	Flash
19	Keamy Avenue	Cheltenham	Argus St Drain	Flash
15	Keiller Avenue	Parkdale	Heatherton Main Drain	Flash
17	Keiller Avenue	Parkdale	Heatherton Main Drain	Flash
19	Keiller Avenue	Parkdale	Heatherton Main Drain	Flash
21	Keiller Avenue	Parkdale	Heatherton Main Drain	Flash
1/23	Keiller Avenue	Parkdale	Heatherton Main Drain	Flash
2/23	Keiller Avenue	Parkdale	Heatherton Main Drain	Flash
3/23	Keiller Avenue	Parkdale	Heatherton Main Drain	Flash
4/23	Keiller Avenue	Parkdale	Heatherton Main Drain	Flash
24	Keiller Avenue	Parkdale	Heatherton Main Drain	Flash
25	Keiller Avenue	Parkdale	Heatherton Main Drain	Flash
26	Keiller Avenue	Parkdale	Heatherton Main Drain	Flash

Properties at risk from Flooding over 300mm depth during a 1% AEP event				
Reside	ntial Commercial	Industrial	Rural	Public Use
Street No. at Risk	Street	Suburb	Along Melbourne Water Watercourse	Flood Risk Type
28	Keiller Avenue	Parkdale	Heatherton Main Drain	Flash
30	Keiller Avenue	Parkdale	Heatherton Main Drain	Flash
32	Keiller Avenue	Parkdale	Heatherton Main Drain	Flash
34	Keiller Avenue	Parkdale	Heatherton Main Drain	Flash
41	Keith Street	Parkdale	Heatherton Main Drain	Flash
43	Keith Street	Parkdale	Heatherton Main Drain	Flash
45	Keith Street	Parkdale	Heatherton Main Drain	Flash
47	Keith Street	Parkdale	Heatherton Main Drain	Flash
47A	Keith Street	Parkdale	Heatherton Main Drain	Flash
49	Keith Street	Parkdale	Heatherton Main Drain	Flash
51	Keith Street	Parkdale	Heatherton Main Drain	Flash
74	Keith Street	Parkdale	Heatherton Main Drain	Flash
2/76	Keith Street	Parkdale	Heatherton Main Drain	Flash
1/88	Keith Street	Parkdale	Heatherton Main Drain	Flash
2/88	Keith Street	Parkdale	Heatherton Main Drain	Flash
21A	Kershaw Street	Parkdale	McKay St Drain	Flash
21B	Kershaw Street	Parkdale	McKay St Drain	Flash
4/28	Kershaw Street	Parkdale	McKay St Drain	Flash
30	Kershaw Street	Parkdale	McKay St Drain	Flash
39	Kershaw Street	Mordialloc	Heatherton Main Drain	Flash
41	Kershaw Street	Mordialloc	Heatherton Main Drain	Flash
42	Kershaw Street	Mordialloc	Heatherton Main Drain	Flash
1/44	Kershaw Street	Mordialloc	Heatherton Main Drain	Flash
2/44	Kershaw Street	Mordialloc	Heatherton Main Drain	Flash
46	Kershaw Street	Mordialloc	Heatherton Main Drain	Flash
7A	Kingston Street	Mordialloc	Heatherton Main Drain	Flash
9	Kingston Street	Mordialloc	Heatherton Main Drain	Flash
20	Kingston Street	Mordialloc	Heatherton Main Drain	Flash
22	Kingston Street	Mordialloc	Heatherton Main Drain	Flash
1/24	Kingston Street	Mordialloc	Heatherton Main Drain	Flash
2/24	Kingston Street	Mordialloc	Heatherton Main Drain	Flash
3/24	Kingston Street	Mordialloc	Heatherton Main Drain	Flash
26	Kingston Street	Mordialloc	Heatherton Main Drain	Flash
28	Kingston Street	Mordialloc	Heatherton Main Drain	Flash
30	Kingston Street	Mordialloc	Heatherton Main Drain	Flash
32	Kingston Street	Mordialloc	Heatherton Main Drain	Flash
2	Lamana Road	Mordialloc	Heatherton Main Drain	Flash
4	Lamana Road	Mordialloc	Heatherton Main Drain	Flash
2	Lawborough Avenue	Parkdale	Heatherton Main Drain	Flash
2A	Lawborough Avenue	Parkdale	Heatherton Main Drain	Flash
1/3	Lawborough Avenue	Parkdale	Heatherton Main Drain	Flash
3/3	Lawborough Avenue	Parkdale	Heatherton Main Drain	Flash

Properties at risk from Flooding over 300mm depth during a 1% AEP event				
Reside	ential Commercial	Industrial	Rural	Public Use
Street No. at Risk	Street	Suburb	Along Melbourne Water Watercourse	Flood Risk Type
4	Lawborough Avenue	Parkdale	Heatherton Main Drain	Flash
5	Lawborough Avenue	Parkdale	Heatherton Main Drain	Flash
6	Lawborough Avenue	Parkdale	Heatherton Main Drain	Flash
7	Lawborough Avenue	Parkdale	Heatherton Main Drain	Flash
8	Lawborough Avenue	Parkdale	Heatherton Main Drain	Flash
10	Lawborough Avenue	Parkdale	Heatherton Main Drain	Flash
12	Lawborough Avenue	Parkdale	Heatherton Main Drain	Flash
14	Lawborough Avenue	Parkdale	Heatherton Main Drain	Flash
1	Lincoln Drive	Cheltenham	Heatherton Main Drain	Flash
2	Lincoln Drive	Cheltenham	Heatherton Main Drain	Flash
3	Lincoln Drive	Cheltenham	Heatherton Main Drain	Flash
4	Lincoln Drive	Cheltenham	Heatherton Main Drain	Flash
5	Lincoln Drive	Cheltenham	Heatherton Main Drain	Flash
6	Lincoln Drive	Cheltenham	Heatherton Main Drain	Flash
7	Lincoln Drive	Cheltenham	Heatherton Main Drain	Flash
8	Lincoln Drive	Cheltenham	Heatherton Main Drain	Flash
9	Lincoln Drive	Cheltenham	Heatherton Main Drain	Flash
10	Lincoln Drive	Cheltenham	Heatherton Main Drain	Flash
11	Lincoln Drive	Cheltenham	Heatherton Main Drain	Flash
12	Lincoln Drive	Cheltenham	Heatherton Main Drain	Flash
2/146	Lower Dandenong Road	Parkdale	Heatherton Main Drain	Flash
1/148	Lower Dandenong Road	Parkdale	Heatherton Main Drain	Flash
2/148	Lower Dandenong Road	Parkdale	Heatherton Main Drain	Flash
10/156	Lower Dandenong Road	Parkdale	Heatherton Main Drain	Flash
11/156	Lower Dandenong Road	Parkdale	Heatherton Main Drain	Flash
12/156	Lower Dandenong Road	Parkdale	Heatherton Main Drain	Flash
13/156	Lower Dandenong Road	Parkdale	Heatherton Main Drain	Flash
14/156	Lower Dandenong Road	Parkdale	Heatherton Main Drain	Flash
15/156	Lower Dandenong Road	Parkdale	Heatherton Main Drain	Flash
24/156	Lower Dandenong Road	Parkdale	Heatherton Main Drain	Flash
25/156	Lower Dandenong Road	Parkdale	Heatherton Main Drain	Flash
159	Lower Dandenong Road	Mentone	Heatherton Main Drain	Flash
161	Lower Dandenong Road	Mentone	Heatherton Main Drain	Flash
163	Lower Dandenong Road	Mentone	Heatherton Main Drain	Flash
165B	Lower Dandenong Road	Mentone	Heatherton Main Drain	Flash
165A	Lower Dandenong Road	Mentone	Heatherton Main Drain	Flash
4	Macao Court	Cheltenham	Heatherton Main Drain	Flash
6	Macao Court	Cheltenham	Heatherton Main Drain	Flash
8	Macao Court	Cheltenham	Heatherton Main Drain	Flash
38	Macgregor Street	Parkdale	Heatherton Main Drain	Flash
40	Macgregor Street	Parkdale	Heatherton Main Drain	Flash
40A	Macgregor Street	Parkdale	Heatherton Main Drain	Flash

Properties at risk from Flooding over 300mm depth during a 1% AEP event				
Reside	ential Commercial	Industrial	Rural	Public Use
Street No. at Risk	Street	Suburb	Along Melbourne Water Watercourse	Flood Risk Type
2	Madison Court	Cheltenham	Heatherton Main Drain	Flash
4	Madison Court	Cheltenham	Heatherton Main Drain	Flash
44	Mckay Street	Mordialloc	Heatherton Main Drain	Flash
1	Mcswain Street	Parkdale	Heatherton Main Drain	Flash
2	Mcswain Street	Parkdale	Heatherton Main Drain	Flash
3	Mcswain Street	Parkdale	Heatherton Main Drain	Flash
5	Mcswain Street	Parkdale	Heatherton Main Drain	Flash
7	Mcswain Street	Parkdale	Heatherton Main Drain	Flash
9	Mcswain Street	Parkdale	Heatherton Main Drain	Flash
11	Mcswain Street	Parkdale	Heatherton Main Drain	Flash
13	Mcswain Street	Parkdale	Heatherton Main Drain	Flash
15	Mcswain Street	Parkdale	Heatherton Main Drain	Flash
17	Mcswain Street	Parkdale	Heatherton Main Drain	Flash
19	Mcswain Street	Parkdale	Heatherton Main Drain	Flash
21	Mcswain Street	Parkdale	Heatherton Main Drain	Flash
69	Mcswain Street	Parkdale	Heatherton Main Drain	Flash
71	Mcswain Street	Parkdale	Heatherton Main Drain	Flash
3	Meribah Court	Parkdale	Heatherton Main Drain	Flash
4A-4B	Meribah Court	Parkdale	Heatherton Main Drain	Flash
4	Meribah Court	Parkdale	Heatherton Main Drain	Flash
5	Meribah Court	Parkdale	Heatherton Main Drain	Flash
15	Morris Street	Parkdale	Heatherton Main Drain	Flash
17	Morris Street	Parkdale	Heatherton Main Drain	Flash
19	Morris Street	Parkdale	Heatherton Main Drain	Flash
31	Morris Street	Parkdale	Heatherton Main Drain	Flash
1-5	Myrtle Street	Mordialloc	Heatherton Main Drain	Flash
38	Nancy Street	Cheltenham	Heatherton Main Drain	Flash
17	Newry Street	Cheltenham	Argus St Drain	Flash
1/5-7	Radcliff Avenue	Cheltenham	Argus St Drain	Flash
2/5-7	Radcliff Avenue	Cheltenham	Argus St Drain	Flash
3/5-7	Radcliff Avenue	Cheltenham	Argus St Drain	Flash
4/5-7	Radcliff Avenue	Cheltenham	Argus St Drain	Flash
5/5-7	Radcliff Avenue	Cheltenham	Argus St Drain	Flash
6/5-7	Radcliff Avenue	Cheltenham	Argus St Drain	Flash
7/5-7	Radcliff Avenue	Cheltenham	Argus St Drain	Flash
8/5-7	Radcliff Avenue	Cheltenham	Argus St Drain	Flash
6	Radcliff Avenue	Cheltenham	Argus St Drain	Flash
1/8	Radcliff Avenue	Cheltenham	Argus St Drain	Flash
1/9-11	Radcliff Avenue	Cheltenham	Argus St Drain	Flash
2/9-11	Radcliff Avenue	Cheltenham	Argus St Drain	Flash
3/9-11	Radcliff Avenue	Cheltenham	Argus St Drain	Flash
1	Rosewarne Avenue	Cheltenham	Argus St Drain	Flash

Properties at risk from Flooding over 300mm depth during a 1% AEP event				
Reside	ential Commercial	Industrial	Rural Pub	lic Use
Street No. at Risk	Street	Suburb	Along Melbourne Water Watercourse	Flood Risk Type
2	Rosewarne Avenue	Cheltenham	Argus St Drain	Flash
3	Rosewarne Avenue	Cheltenham	Argus St Drain	Flash
4	Rosewarne Avenue	Cheltenham	Argus St Drain	Flash
5	Rosewarne Avenue	Cheltenham	Argus St Drain	Flash
6	Rosewarne Avenue	Cheltenham	Argus St Drain	Flash
7	Rosewarne Avenue	Cheltenham	Argus St Drain	Flash
8	Rosewarne Avenue	Cheltenham	Argus St Drain	Flash
10	Rosewarne Avenue	Cheltenham	Argus St Drain	Flash
12	Rosewarne Avenue	Cheltenham	Argus St Drain	Flash
14	Rosewarne Avenue	Cheltenham	Argus St Drain	Flash
16	Rosewarne Avenue	Cheltenham	Argus St Drain	Flash
18	Rosewarne Avenue	Cheltenham	Argus St Drain	Flash
85	Scarlet Street	Mordialloc	Heatherton Main Drain	Flash
2	Second Avenue	Moorabbin Airport	Heatherton Main Drain East Branch	Flash
1	Sharan Avenue	Mentone	Heatherton Main Drain	Flash
3	Sharan Avenue	Mentone	Heatherton Main Drain	Flash
5	Sharan Avenue	Mentone	Heatherton Main Drain	Flash
6	Sharan Avenue	Mentone	Heatherton Main Drain	Flash
7	Sharan Avenue	Mentone	Heatherton Main Drain	Flash
8	Sharan Avenue	Mentone	Heatherton Main Drain	Flash
9	Sharan Avenue	Mentone	Heatherton Main Drain	Flash
10	Sharan Avenue	Mentone	Heatherton Main Drain	Flash
11	Sharan Avenue	Mentone	Heatherton Main Drain	Flash
12	Sharan Avenue	Mentone	Heatherton Main Drain	Flash
13	Sharan Avenue	Mentone	Heatherton Main Drain	Flash
14	Sharan Avenue	Mentone	Heatherton Main Drain	Flash
15	Sharan Avenue	Mentone	Heatherton Main Drain	Flash
16	Sharan Avenue	Mentone	Heatherton Main Drain	Flash
17	Sharan Avenue	Mentone	Heatherton Main Drain	Flash
19	Sharan Avenue	Mentone	Heatherton Main Drain	Flash
21	Sharan Avenue	Mentone	Heatherton Main Drain	Flash
23	Sharan Avenue	Mentone	Heatherton Main Drain	Flash
49	Shearson Crescent	Mentone	Heatherton Main Drain	Flash
5	Shirlian Street	Cheltenham	Heatherton Main Drain	Flash
10	Shirlian Street	Cheltenham	Heatherton Main Drain	Flash
9	Snowdon Drive	Cheltenham	Heatherton Main Drain	Flash
11	Snowdon Drive	Cheltenham	Heatherton Main Drain	Flash
12	Snowdon Drive	Cheltenham	Heatherton Main Drain	Flash
13	Snowdon Drive	Cheltenham	Heatherton Main Drain	Flash
14	Snowdon Drive	Cheltenham	Heatherton Main Drain	Flash
16	Snowdon Drive	Cheltenham	Heatherton Main Drain	Flash
18	Snowdon Drive	Cheltenham	Heatherton Main Drain	Flash

Properties at risk from Flooding over 300mm depth during a 1% AEP event				
Reside	ntial Commercial	Industrial	Rural Pub	olic Use
Street No. at Risk	Street	Suburb	Along Melbourne Water Watercourse	Flood Risk Type
20	Snowdon Drive	Cheltenham	Heatherton Main Drain	Flash
22	Snowdon Drive	Cheltenham	Heatherton Main Drain	Flash
24	Snowdon Drive	Cheltenham	Heatherton Main Drain	Flash
6	Southern Road	Mentone	Heatherton Main Drain	Flash
29	Southern Road	Mentone	Heatherton Main Drain	Flash
34	Spray Avenue	Mordialloc	Heatherton Main Drain	Flash
1	Steedman Street	Mordialloc	Heatherton Main Drain	Flash
3	Steedman Street	Mordialloc	Heatherton Main Drain	Flash
7C	Steedman Street	Mordialloc	Heatherton Main Drain	Flash
7B	Steedman Street	Mordialloc	Heatherton Main Drain	Flash
19	Steedman Street	Mordialloc	Heatherton Main Drain	Flash
21	Steedman Street	Mordialloc	Heatherton Main Drain	Flash
23	Steedman Street	Mordialloc	Heatherton Main Drain	Flash
25	Steedman Street	Mordialloc	Heatherton Main Drain	Flash
27A	Steedman Street	Mordialloc	Heatherton Main Drain	Flash
31	Steedman Street	Mordialloc	Heatherton Main Drain	Flash
33	Steedman Street	Mordialloc	Heatherton Main Drain	Flash
13-19	Taunton Drive	Cheltenham	Heatherton Main Drain East Branch	Flash
21	Taunton Drive	Cheltenham	Heatherton Main Drain East Branch	Flash
23	Taunton Drive	Cheltenham	Heatherton Main Drain East Branch	Flash
25	Taunton Drive	Cheltenham	Heatherton Main Drain East Branch	Flash
4/32	Taunton Drive	Cheltenham	Heatherton Main Drain East Branch	Flash
37	Taunton Drive	Cheltenham	Heatherton Main Drain East Branch	Flash
39	Taunton Drive	Cheltenham	Heatherton Main Drain East Branch	Flash
41	Taunton Drive	Cheltenham	Heatherton Main Drain East Branch	Flash
43	Taunton Drive	Cheltenham	Heatherton Main Drain East Branch	Flash
45	Taunton Drive	Cheltenham	Heatherton Main Drain East Branch	Flash
47	Taunton Drive	Cheltenham	Heatherton Main Drain East Branch	Flash
49	Taunton Drive	Cheltenham	Heatherton Main Drain East Branch	Flash
6/51	Taunton Drive	Cheltenham	Heatherton Main Drain East Branch	Flash
5	Tiffany Avenue	Cheltenham	Heatherton Main Drain	Flash
2/5A	Tiffany Avenue	Cheltenham	Heatherton Main Drain	Flash
7	Tiffany Avenue	Cheltenham	Heatherton Main Drain	Flash
9	Tiffany Avenue	Cheltenham	Heatherton Main Drain	Flash
10	Tiffany Avenue	Cheltenham	Heatherton Main Drain	Flash
11	Tiffany Avenue	Cheltenham	Heatherton Main Drain	Flash
12	Tiffany Avenue	Cheltenham	Heatherton Main Drain	Flash
13	Tiffany Avenue	Cheltenham	Heatherton Main Drain	Flash
14	Tiffany Avenue	Cheltenham	Heatherton Main Drain	Flash
15	Tiffany Avenue	Cheltenham	Heatherton Main Drain	Flash
16	Tiffany Avenue	Cheltenham	Heatherton Main Drain	Flash
17	Tiffany Avenue	Cheltenham	Heatherton Main Drain	Flash

Properties at risk from Flooding over 300mm depth during a 1% AEP event				
Reside	ntial Commercial	Industrial	Rural Pub	lic Use
Street No. at Risk	Street	Suburb	Along Melbourne Water Watercourse	Flood Risk Type
18	Tiffany Avenue	Cheltenham	Heatherton Main Drain	Flash
19	Tiffany Avenue	Cheltenham	Heatherton Main Drain	Flash
20	Tiffany Avenue	Cheltenham	Heatherton Main Drain	Flash
21	Tiffany Avenue	Cheltenham	Heatherton Main Drain	Flash
22	Tiffany Avenue	Cheltenham	Heatherton Main Drain	Flash
23	Tiffany Avenue	Cheltenham	Heatherton Main Drain	Flash
24	Tiffany Avenue	Cheltenham	Heatherton Main Drain	Flash
25	Tiffany Avenue	Cheltenham	Heatherton Main Drain	Flash
27	Tiffany Avenue	Cheltenham	Heatherton Main Drain	Flash
72	Voltri Street	Mentone	Heatherton Main Drain	Flash
74	Voltri Street	Mentone	Heatherton Main Drain	Flash
1/96	Voltri Street	Mentone	Heatherton Main Drain East Branch	Flash
3/96	Voltri Street	Mentone	Heatherton Main Drain East Branch	Flash
4/96	Voltri Street	Mentone	Heatherton Main Drain East Branch	Flash
98	Voltri Street	Mentone	Heatherton Main Drain East Branch	Flash
1	Waratah Avenue	Mordialloc	Heatherton Main Drain	Flash
1A	Waratah Avenue	Mordialloc	Heatherton Main Drain	Flash
2	Waratah Avenue	Mordialloc	Heatherton Main Drain	Flash
3	Waratah Avenue	Mordialloc	Heatherton Main Drain	Flash
4	Waratah Avenue	Mordialloc	Heatherton Main Drain	Flash
5	Waratah Avenue	Mordialloc	Heatherton Main Drain	Flash
7	Waratah Avenue	Mordialloc	Heatherton Main Drain	Flash
9	Waratah Avenue	Mordialloc	Heatherton Main Drain	Flash
11	Waratah Avenue	Mordialloc	Heatherton Main Drain	Flash
13	Waratah Avenue	Mordialloc	Heatherton Main Drain	Flash
15	Waratah Avenue	Mordialloc	Heatherton Main Drain	Flash
17	Waratah Avenue	Mordialloc	Heatherton Main Drain	Flash
19	Waratah Avenue	Mordialloc	Heatherton Main Drain	Flash
21	Waratah Avenue	Mordialloc	Heatherton Main Drain	Flash
23	Waratah Avenue	Mordialloc	Heatherton Main Drain	Flash
25	Waratah Avenue	Mordialloc	Heatherton Main Drain	Flash
27	Waratah Avenue	Mordialloc	Heatherton Main Drain	Flash
29A	Waratah Avenue	Mordialloc	Heatherton Main Drain	Flash
29B	Waratah Avenue	Mordialloc	Heatherton Main Drain	Flash
101	Warren Road	Parkdale	Heatherton Main Drain	Flash
1/103	Warren Road	Parkdale	Heatherton Main Drain	Flash
2/103	Warren Road	Parkdale	Heatherton Main Drain	Flash
105A	Warren Road	Parkdale	Heatherton Main Drain	Flash
112	Warren Road	Mordialloc	Heatherton Main Drain	Flash
1/114	Warren Road	Mordialloc	Heatherton Main Drain	Flash
2/114	Warren Road	Mordialloc	Heatherton Main Drain	Flash
				_

Properties at risk from Flooding over 300mm depth during a 1% AEP event				
Reside	ential Commercial	Industrial	Rural	Public Use
Street No. at Risk	Street	Suburb	Along Melbourne Water Watercourse	Flood Risk Type
4/114	Warren Road	Mordialloc	Heatherton Main Drain	Flash
5/114	Warren Road	Mordialloc	Heatherton Main Drain	Flash
6/114	Warren Road	Mordialloc	Heatherton Main Drain	Flash
6A/114	Warren Road	Mordialloc	Heatherton Main Drain	Flash
15/114	Warren Road	Mordialloc	Heatherton Main Drain	Flash
16/114	Warren Road	Mordialloc	Heatherton Main Drain	Flash
17/114	Warren Road	Mordialloc	Heatherton Main Drain	Flash
18/114	Warren Road	Mordialloc	Heatherton Main Drain	Flash
116-120	Warren Road	Mordialloc	Heatherton Main Drain	Flash
121	Warren Road	Parkdale	Heatherton Main Drain	Flash
123	Warren Road	Parkdale	Heatherton Main Drain	Flash
126	Warren Road	Mordialloc	Heatherton Main Drain	Flash
253	Warrigal Road	Cheltenham	Heatherton Main Drain	Flash
255	Warrigal Road	Cheltenham	Heatherton Main Drain	Flash
257	Warrigal Road	Cheltenham	Heatherton Main Drain	Flash
259	Warrigal Road	Cheltenham	Heatherton Main Drain	Flash
269	Warrigal Road	Cheltenham	Heatherton Main Drain	Flash
30/310	Warrigal Road	Cheltenham	Heatherton Main Drain	Flash
31/310	Warrigal Road	Cheltenham	Heatherton Main Drain	Flash
32/310	Warrigal Road	Cheltenham	Heatherton Main Drain	Flash
33/310	Warrigal Road	Cheltenham	Heatherton Main Drain	Flash
34/310	Warrigal Road	Cheltenham	Heatherton Main Drain	Flash
52/310	Warrigal Road	Cheltenham	Heatherton Main Drain	Flash
53/310	Warrigal Road	Cheltenham	Heatherton Main Drain	Flash
54/310	Warrigal Road	Cheltenham	Heatherton Main Drain	Flash
55/310	Warrigal Road	Cheltenham	Heatherton Main Drain	Flash
56/310	Warrigal Road	Cheltenham	Heatherton Main Drain	Flash
57/310	Warrigal Road	Cheltenham	Heatherton Main Drain	Flash
58/310	Warrigal Road	Cheltenham	Heatherton Main Drain	Flash
59/310	Warrigal Road	Cheltenham	Heatherton Main Drain	Flash
60/310	Warrigal Road	Cheltenham	Heatherton Main Drain	Flash
61/310	Warrigal Road	Cheltenham	Heatherton Main Drain	Flash
62/310	Warrigal Road	Cheltenham	Heatherton Main Drain	Flash
63/310	Warrigal Road	Cheltenham	Heatherton Main Drain	Flash
64/310	Warrigal Road	Cheltenham	Heatherton Main Drain	Flash
332	Warrigal Road	Cheltenham	Heatherton Main Drain	Flash
334	Warrigal Road	Cheltenham	Heatherton Main Drain	Flash
336	Warrigal Road	Cheltenham	Heatherton Main Drain	Flash
400	Warrigal Road	Heatherton	Heatherton Main Drain	Flash
1-7	Wells Road	Mordialloc	Heatherton Main Drain	Flash
9	Wells Road	Mordialloc	Heatherton Main Drain	Flash
23-25	Wells Road	Mordialloc	Heatherton Main Drain	Flash

Resid	ential Con	nmercial	Industrial	Rural	Public Use
Street No. at Risk	Street		Suburb	Along Melbourne Water Watercourse	Flood Risk Type
62	White Street	Mordiallo	С	Heatherton Main Drain	Flash
64	White Street	Mordiallo	С	Heatherton Main Drain	Flash
66	White Street	Mordiallo	С	Heatherton Main Drain	Flash
68	White Street	Mordiallo	С	Heatherton Main Drain	Flash
70	White Street	Mordiallo	С	Heatherton Main Drain	Flash
1/72	White Street	Mordiallo	С	Heatherton Main Drain	Flash
2/72	White Street	Mordiallo	С	Heatherton Main Drain	Flash
1/74	White Street	Mordiallo	С	Heatherton Main Drain	Flash
2/74	White Street	Mordiallo	С	Heatherton Main Drain	Flash
3/74	White Street	Mordiallo	С	Heatherton Main Drain	Flash
76	White Street	Mordiallo	С	Heatherton Main Drain	Flash
81	White Street	Mordiallo	С	Heatherton Main Drain	Flash
83A	White Street	Mordiallo	С	Heatherton Main Drain	Flash
83B	White Street	Mordiallo	С	Heatherton Main Drain	Flash
85	White Street	Mordiallo	С	Heatherton Main Drain	Flash
87	White Street	Mordiallo	С	Heatherton Main Drain	Flash
89	White Street	Mordiallo	С	Heatherton Main Drain	Flash
91	White Street	Mordiallo	С	Heatherton Main Drain	Flash
93	White Street	Mordiallo	С	Heatherton Main Drain	Flash
2/95-97	White Street	Mordiallo	С	Heatherton Main Drain	Flash
3/95-97	White Street	Mordiallo	С	Heatherton Main Drain	Flash
01-103	White Street	Mordiallo	С	Heatherton Main Drain	Flash
105	White Street	Mordiallo	С	Heatherton Main Drain	Flash
15	Willow Avenue	Cheltenh	am	Heatherton Main Drain	Flash
17	Willow Avenue	Cheltenh	am	Heatherton Main Drain	Flash
19	Willow Avenue	Cheltenh	am	Heatherton Main Drain	Flash
21	Willow Avenue	Cheltenh	am	Heatherton Main Drain	Flash
4/16	Woods Avenue	Mordiallo		Heatherton Main Drain	Flash

Table C2.2 – Properties at risk of flooding along the Heatherton Drain catchment in the City of Kingston

ISOLATION

733

No major isolation risks exist for areas around Heatherton Drain during a 1% AEP (100yr ARI) event. Some localised short-duration isolation may occur due to flash flooding.

ESSENTIAL INFRASTRUCTURE

- A Sewerage Pumping Station and Sewerage Emergency Relief Point located on Cedric Street within floodwaters during a 5% AEP (20yr ARI) event
- Sewerage Pumping Station located on the corner of Chute Street and Bear Street within floodwaters during a 1% AEP (100yr ARI) event
- Sewerage Emergency Relief Point located on White Street within floodwaters during a 5% AEP (20vr ARI) event

During an event, see the Public Transport Victoria's Website for details on delays or alterations to services. http://ptv.vic.gov.au/live-travel-updates/. A map of Public Transport routes within Kingston is available via the website at: https://static.ptv.vic.gov.au/siteassets/Maps/Localities/PDFs/23_Kingston_LAM.pdf

Apart from the roads outlined below, all other essential infrastructure and services areas around Heatherton Drain are expected to remain unaffected by flooding during a 1% AEP (100yr ARI) event.

ROAD CLOSURES

The following roads are subject to closure during flooding around Heatherton Drain. Check the VicRoads website for more details: alerts.vicroads.vic.gov.au

VicRoads Roads flooded (above 300mm) in a 1% AEP (100yr ARI) event

- Boundary Road, Mordialloc at Canterbury Road
- Centre Dandenong Road, Cheltenham at Jells Road
- Chesterville Road, Cheltenham at Bernard Street
- Keys Road, Moorabbin at Freighter Road
- South Road, Moorabbin near Warrigal Road
- White Street, Mordialloc east of Warren Road and at Myrtle Street

Table C2.3 – VicRoads Possible Road Closures during a flooding eventKingston City Council Roads flooded (above 300mm) in a 1% AEP (100yr ARI) event

CHELTENTHAM	HEATHERTON	MOORABBIN AIRPORT	McKay Street
Argus Street	St Andrews Drive	Second Avenue	Myrtle Street
Brampton Street	HIGHETT	MORDIALLOC	Percy Street
Cavanagh Street	Dawn Street	Avlona Street	Spray Avenue
Chelsea Street	Karen Street	Beach Avenue	Waratah Avenue
Darren Court	MENTONE	Bear Street	Wells Road
Eunice Drive	Blackwood Avenue	Bertram Street	OAKLEIGH SOUTH
Evergreen Circuit	Broome Avenue	Bradshaw Street	Abercrombie Street
Grange Road	Cedar Street	Brownfield Street	Axford Crescent
Herald Street	Delville Avenue	Cedric Street	Louisa Court
Hibiscus Avenue	Derwent Street	Chute Street	Robyn Court
Justin Court	Sharan Avenue	Crown Avenue	Sherbrooke Avenue
Lincoln Drive	Shearson Crescent	Edward Street	PARKDALE
Macao Court	Southern Road	Elliot Street	Clare Street
Nancy Street	Tamar Court	Gipps Avenue	Grey Street
Radcliff Avenue	MOORABBIN	Governor Road	Keiller Avenue
Remont Court	Alex Avenue	Kareela Street	Keith Street
Rosewarne Avenue	Corchranes Road	Kershaw Street	Lawborough Avenue
Snowdon Drive	Corr Street	Kingston Street	McSwain Street

•	Taunton Drive	Wren Road	Lamana Road	Meribah Court
•	Tiffany Avenue		Manikato Avenue	

Table C2.4 – Kingston City Council Possible Road Closures during a flooding event

City Of Kingston Flood Emergency Plan – A Sub-Plan of the MEMP Version September 2017 - 57 -

FLOOD MITIGATION

RETARDING BASINS

Melbourne Water Retarding Basin	On Drain/ Waterway	Area	Storage Capacity	Spillway Crest Level	Full Supply Level	Embankment Crest Level	ANCOLD Hazard Rating	Houses In Flow Path (dam breach)	Melway Reference
Argus Street	Heatherton Drain	48,720m ²	200ML	28.8m AHD	29.0m AHD	29.7m AHD	High A	21	78B12
South Road	Heatherton Drain	86,160m ²	748ML	41.6m AHD	41.8m AHD	N/A	Very Low	0	78D7
Southern Road	Heatherton Drain	41,272m²	132ML	15.0m AHD	15.3m AHD	15.5m AHD	High C	12	87F5
Sunmore Close	Local Drainage	4,270m ²	3.2ML	38.6m AHD	38.8m AHD	38.8m AHD	Very Low	0	78D8

Table C2.5 – Melbourne Water Retarding Basins within the Heatherton Drain catchment in the City of Kingston

Kingston City Council Retarding Basin	Location	Area	Melway Reference
Augusta Square	Augusta Square, Heatherton	4,000m ²	78D12
Barkers Street	Barkers Street Reserve, Heatherton	3,000m ²	78E8
Bear Street	Bear Street, Mordialloc	1,200m ²	87G12
Glenelg Drive	Mentone Racecourse Reserve, Mentone	4,000m ²	87D5
Hall Mark Road	Doug Denyer Reserve, Mordialloc	35,000m ²	87H12
Oakmont Crescent	Oakmont Crescent, Heatherton	2,000m ²	78C12
St Georges Crescent	St Georges Crescent, Heatherton	4,500m²	78D12
Sunningdale Way	The Heath Common, Heatherton	5,500m ²	78E11

Table C2.6 – Kingston City Council Retarding Basins within the Heatherton Main Drain catchment

PUMPING STATIONS

Kingston City Council Pumping Station	Suburb	No. of Pumps	Capacity
Bear Street	Mordialloc	2	200L/s

Table C2.7 – Melbourne Water Pumping Stations along the Heatherton Main Drain

No formal Levees exist along the Heatherton Drain in Heatherton, Cheltenham, Mentone, Parkdale & Mordialloc.

SEWERAGE INFRASTRUCTURE

Sewerage Infrastructure of note during a severe flood event located within the City of Kingston are contained within the following two tables. To view their locations, view mapping in Appendix F.

SEWER PUMPING STATIONS

Melbourne Water Sewerage Pumping Station	On Drain / Waterway	Location	Melway Reference
Mordialloc No1 Pumping Station	Local Drainage	Intersection of Chute Street Bear Street, Mordialloc	87G12
Mordialloc No2 Pumping Station	Heatherton Drain	South side of Cedric Street near Chute Street, Mordialloc	87G10

Table C2.8 - Sewer Pumping Stations within the Heatherton Main Drain Catchment in the City of Kingston

SEWER EMERGENCY RELIEF POINTS

On Drain / Waterway	Location	Melway Reference
Heatherton Drain	South side of Cedric Street near Chute Street, Mordialloc	87G10
Heatherton Drain	North side of White Street at Manikato Avenue, Mordialloc	87G11

Table C2.9 - Sewer Emergency Relief Points in the Heatherton Main Drain Catchment in the City of Kingston

COMMAND, CONTROL & COORDINATION

VICSES will assume overall control of the response to flood incidents. Other agencies will be requested to support operations as detailed in this Plan. Control and coordination of a flood incident shall be carried out at the lowest effective level and in accordance with the State Emergency Response Plan (EMMV Part 3). During significant events, VICSES will conduct incident management using multi-agency resources.

FLOOD IMPACTS & REQUIRED ACTIONS

The table below is a breakdown of the number of properties flooded in a 1% AEP (100yr ARI) event. Refer to the following intelligence card/s for Mentone for more details.

Land Use Flooded in a 1% AEP Event	Total
Residential	668
Commercial	1
Industrial	61
Public Land	3
Rural	0
Total	733

Table C2.10 – Breakdown of likely land use flooded in the Heatherton Man Drain Catchment in Kingston during a 1% AEP event

FLOOD INTELLIGENCE CARD - MENTONE GAUGE, HEATHERTON MAIN DRAIN

Version 3 - September 2017



Note: flood intelligence records are approximations. This is because no two floods at a location, even if they peak at the same height, will have identical impacts. Flood intelligence cards detail the relationship between flood magnitude and flood consequences. More details about flood intelligence and its use can be found in the Australian Emergency Management Manuals flood series.

This Flood Intelligence Card publication is presented by the Victoria State Emergency Service for the purpose of disseminating emergency management information. The contents of the information have not been independently verified by the Victoria State Emergency Service. No liability is accepted for any damage, loss or injury caused by errors or omissions in this information or for any action taken by any person in reliance upon it.

LOCATION	Southern Road Retarding Basin, Craigmore Avenue, Mentone
MELWAY REFERENCE:	87E5
STREAM:	Heatherton Main Drain
GAUGE NUMBER:	228262A
GAUGE ZERO:	10.63m AHD
GAUGE TYPE	Stream Level & Rain

MINOR:	N/A
MODERATE:	N/A
MAJOR	N/A
EMBANKMENT HEIGHT:	15.5m AHD
TELEMETRIC/MANUAL	Telemetric
HIGHEST RECORDED FLOOD:	4.45m (4 th February 2011)

Probability (% AEP)	Consequence / Impact	Operational Considerations
29 th December 2016 Flood Level Peak		
	Properties Flooded (above 300mm depth) (Properties likely at risk before this Level) 733 Properties in Total	
1% AEP (100yr ARI) Flood Level	 Argus St Drain 2 & 4 Bernard Street, Cheltenham 6, 8 & 12 Chelsea Street, Cheltenham 6 & 9 Glyn Court, Cheltenham 1/1-3, 2/1-3 & 3/1-3 Karen Street, Highett 13, 15, 17 & 19 Keamy Avenue, Cheltenham 17 Newry Street, Cheltenham 1/5-7, 2/5-7, 3/5-7, 4/5-7, 5/5-7, 6/5-7, 7/5-7, 8/5-7, 6, 1/8 & Units 1-3/9-11 Radcliff Avenue, Cheltenham 	
	29 th December 2016 Flood Level Peak 1% AEP (100yr ARI)	29th December 2016 Flood Level Peak Properties Flooded (above 300mm depth) (Properties likely at risk before this Level) 733 Properties in Total Argus St Drain 2 & 4 Bernard Street, Cheltenham 6 & 8 & 12 Chelsea Street, Cheltenham 6 & 9 Glyn Court, Cheltenham 1/1-3, 2/1-3 & 3/1-3 Karen Street, Highett 13, 15, 17 & 19 Keamy Avenue, Cheltenham 17 Newry Street, Cheltenham 1/5-7, 2/5-7, 3/5-7, 4/5-7, 5/5-7, 6/5-7, 7/5-7, 8/5-7, 6, 1/8 & Units 1-3/9-11 Radcliff

Drain Height	Annual Exceedance Probability (% AEP)	Consequence / Impact	Operational Considerations
		Heatherton Main Drain	
		3/11 & 15 Alma Road, Parkdale	
		30, 32 & 34 Balmoral Drive, Parkdale	
		10/111 & 11/111 Barkly Street, Mordialloc	
		• 1, 3, 18-20 & 22 Beach Avenue, Mordialloc	
		 23, 7/24, 8/24, 9/24, 10/24, 11/24, 12/24, 25, 30, 56, Units 1-5/61 & 63 Bear Street, Mordialloc 	
		• 2/3, 5, 1/7, 2/7, 9A, 9B, 1/17, 2/17, 19, 4/19 & 2/21 Belle Crescent, Mordialloc	
		• 1, 2, 3, 4, 5, 6, 7, 8, 9 & 10 Bertram Street, Mordialloc	
		86 & 88 Blackwood Avenue, Mentone	
		11, 13, 15 & 17 Boundary Road, Mordialloc	
		• 3A, 5, 7, Units 1-15/9, 11, 13, 15, 17, 19, 21 & 23 Bradshaw Street, Mordialloc	
		• 36, 37, 38, 38A & 42 Brampton Street, Cheltenham	
		2 Brisbane Terrace, Parkdale	
		 46, 46A, 46B, 48, 59, 61 & 63 Brownfield Street, Mordialloc 	
		15 Cedar Street, Mentone	
		• 45, 47, 48, 49, 50, 51, 52, 53, 54 & 55 Cedric Street, Mordialloc	
		• 159, 161, 204, 206, 208, 210 & 212 Centre Dandenong Road, Cheltenham	
		• 2, 1/4, 2/4, 6A, 8, 10A, 10B, 12, 12A, 14, 1/16, 2/16, Units 1-16/18-24, 26, 28, 29, 31, 31A, 32, 32A, 33, 35B, 37C, 2/43, 45, 1/47, 2/47, 65, 67, 69, 1/73, 2/73, 75, 77, 79, 81, 1/83, 2/83, 85A, 1/87, 2/87, 89, 97, 1/99, 101, 103, 2/104, 3/104, 4/104, 105, 106, 106A, 107, 108, 1/110, 2/110, 112, 114, 116, 118, 120, 122, 124, 126, 128, 130, 134, 134A, 136A, 136B, 140, 142, 1/144, 146, 154 & 156 Chute Street, Mordialloc	
		• 1, 2C, 2, 4/3 & 2/4 Clare Street, Parkdale	
		• 21, 23, 24, 25, 26, 27, 1/29 & 2/29 Cox Street, Cheltenham	
		13 & 15 Craigmore Avenue, Mentone	
		• 1/1, 2/2, 4, 1/6, 2/6, 3/6, 4/6, 1/8, 2/8, 3/8, 4/8, Units 1-3/10 & 3/12 Crown Avenue, Mordialloc	
		8, 10 & 12 Daniel Court, Mentone	
		• 1/70, 2/70 & 3/70 Davey Street, Parkdale	
		8, 9, 10 & 11 Edward Street, Mordialloc	
		31 & 33 Ellen Street, Parkdale	
		46 & 48 Elliot Street, Mordialloc	
		6, 8, 10, 12, 14, 16, 17 & 18 Eunice Drive, Cheltenham	
		 1 & 2 Gainsborough Road, Mentone 2, 3, Units 1-23/4, Units 1-3/5, 7, 8, Units 1-4/9, 10, Units 1-3/11, 12, Units 1-5/14, 16, 18, Units 1-3/21 & 24 Gipps Avenue, Mordialloc 	
		• 1, 3, 5B, 5A, 1/7, 2/7, 3/7, 4/7, 9, 11, 13, 15, 17, Units 1-13/19, 21, 27, 29, 47, 49, Units 1-2/51, 53, 55, 60-68, 78, 80, 82, 84, 86, 88 & 90-94 Governor Road, Mordialloc	

Drain Height	Annual Exceedance Probability (% AEP)	Consequence / Impact	Operational Considerations
		Consequence / Impact 7, 12, 14 & 16 Grey Street, Parkdale 38, 1/40, 2/40, 74 & 76 Herald Street, Cheltenham 1/1, 3/1 & 4/1 Jennifer Avenue, Parkdale 15, 17, 19, 21, 1/23, 2/23, 3/23, 4/23, 24, 25, 26, 28, 30, 32 & 34 Keiller Avenue, Parkdale 15, 17, 19, 21, 1/23, 2/23, 3/23, 4/23, 24, 25, 26, 28, 30, 32 & 34 Keiller Avenue, Parkdale 41, 43, 45, 47, 47A, 49, 51, 74, 2/76, 1/88 & 2/88 Keith Street, Parkdale 39, 41, 42, 1/44, 2/44 & 46 Kershaw Street, Mordialloc 7A, 9, 20, 22, 1/24, 2/24, 3/24, 26, 28, 30 & 32 Kingston Street, Mordialloc 2 & 4 Lamana Road, Mordialloc 2, 2A, 1/3, 3/3, 4, 5, 6, 7, 8, 10, 12 & 14 Lawborough Avenue, Parkdale 1, 2, 3, 4, 5, 6, 7, 8, 9, 10, 11 & 12 Lincoln Drive, Cheltenham 2/146, 1/148, 2/148, 10/156, 11/156, 12/156, 13/156, 14/156, 15/156, 24/156, 25/156, 159, 161, 163, 165A & 165B Lower Dandenong Road, Parkdale 4, 6 & 8 Macao Court, Cheltenham 38, 40 & 40A Macgregor Street, Parkdale 2 & 4 Madison Court, Cheltenham 44 Mckay Street, Mordialloc 1, 2, 3, 5, 7, 9, 11, 13, 15, 17, 19, 21, 69 & 71 Mcswain Street, Parkdale 15, 17, 19 & 31 Morris Street, Parkdale 15, 17, 19, 8, 9, 10, 11, 12, 13, 14, 15, 16, 17, 19, 21 & 23 Sharan Avenue, Mentone 49 Shearson Crescent, Mentone 5 & 10 Shirlian Street, Cheltenham 9, 11, 12, 13, 14, 16, 18, 20, 22 & 24 Snowdon Drive, Cheltenham	Operational Considerations
		 6 & 29 Southern Road, Mentone 34 Spray Avenue, Mordialloc 1, 3, 7C, 7B, 19, 21, 23, 25, 27A, 31 & 33 Steedman Street, Mordialloc 5, 2/5A, 7, 9, 10, 11, 12, 13, 14, 15, 16, 17, 18, 19, 20, 21, 22, 23, 24, 25 & 27 Tiffany Avenue, Cheltenham 72 & 74 Voltri Street, Mentone 1, 1A, 2, 3, 4, 5, 7, 9, 11, 13, 15, 17, 19, 21, 23, 25, 27, 29A & 29B Waratah Avenue, Mordialloc 101, 1/103, 2/103, 105A, 112, Units 1-6/114, 6A/114, Units 15-183/114, 116-120, 121, 123 & 126 Warren Road, Parkdale 253, 255, 257, 259, 269, Units 30-34/310, Units 52-64/310, 332, 334, 336 & 400 	

Drain Height	Annual Exceedance Probability (% AEP)	Consequence / Impact	Operational Considerations
		Warrigal Road, Cheltenham	
		 1-7, 9 & 23-25 Wells Road, Mordialloc 62, 64, 66, 68, 70, 1/72, 2/72, 1/74, 2/74, 3/74, 76, 81, 83A, 83B, 85, 87, 89, 91, 93, 2/95-7, 3/95-97, 101-103 & 105 White Street, Mordialloc 15, 17, 19 & 21 Willow Avenue, Cheltenham 4/16 Woods Avenue, Mordialloc Heatherton Main Drain East Branch 27B, 27, 29A & 31-33 Grange Road, Cheltenham 24-26, 28 & 30 Hibiscus Avenue, Cheltenham 2 Second Avenue, Moorabbin Airport 13-19, 21, 23, 25, 4/32, 37, 39, 41, 43, 45, 47, 49 & 6/51 Taunton Drive, Cheltenham 1/96, 3/96, 4/96 & 98 Voltri Street, Mentone McKay St Drain 1/20, 2/20, 3/20, 4/20 & 22 Cedric Street, Parkdale 11, 13, 14, 15 & 1/16 Elliot Street, Parkdale 21A, 21B, 4/28 & 30 Kershaw Street, Parkdale Swamp Rd Drain 9 & 11 Alex Avenue, Moorabbin 59, 63 & 65 Cochranes Road, Moorabbin 	
		Victor Rd Drain	
		1 & 2 Abercrombie Street, Oakleigh South	
		1 & 3 Axford Crescent, Oakleigh South	
		Community Infrastructure Flooded	
		St James Terrace Retirement Village on Warrigal Road Cheltenham	
		Parktone Primary School's Sports Grounds flooded on Robert Street, Parkdale	
		 Elonera Preschool's entrance flooded on Victoria Street, Parkdale The Elly-Kay Centre (Aged Care Facility) on Elliot Street, Mordialloc may have access restricted with flooding along Elliot, Bradshaw and Brownfield Streets 	
		Nixon Hostel (Aged Care Facility) on Chute Street, Mordialloc may have access restricted with flooding along Chute Street	
		Essential Infrastructure Flooded	
		Sewerage Pumping Station and Emergency Relief Point located on Cedric Street, Mordialloc within floodwaters	
		Sewerage Emergency Relief Point located on White Street within floodwaters	
		Sewerage Pumping Station located on corner Chute Street and Bear Street within floodwaters	
		Water Over Road (above 300mm depth)	

Drain Height	Annual Exceedance Probability (% AEP)	Consequence / Impact	Operational Considerations
		Victor Road Drain, Oakleigh South	
		Abercrombie Street, Oakleigh South	
		Axford Crescent, Oakleigh South	
		Louisa Court, Oakleigh South	
		Robyn Court, Oakleigh South	
		Sherbrooke Avenue, Oakleigh South	
		Argus Street Drain, Cheltenham	
		Karen Street, Highett	
		Dawn Street, Highett	
		Chesterville Road, Cheltenham at Bernard Street	
		Darren Court, Cheltenham	
		Radcliff Avenue, Cheltenham	
		Chelsea Street, Cheltenham	
		Rosewarne Avenue, Cheltenham at Newry Street	
		Cavanagh Street, Cheltenham at Evergreen Circuit	
		Evergreen Circuit, Cheltenham	
		Heatherton Main Drain	
		South Road, Moorabbin near Warrigal Road	
		Wren Road, Moorabbin near Warrigal Road	
		Corr Street, Moorabbin	
		Alex Avenue, Moorabbin	
		Cochranes Road, Moorabbin with possible depths >600mm	
		Keys Road, Moorabbin at Freighter Road	
		Herald Street, Cheltenham at Elma Road and between Age Street and Argus Street	
		Argus Street, Cheltenham between Herald Street and Warrigal Road	
		Remont Court, Cheltenham	
		St Andrews Drive, Heatherton at Warrigal Road	
		Macao Court, Cheltenham	
		Brampton Street, Cheltenham	
		Eunice Drive, Cheltenham	
		Lincoln Drive, Cheltenham	
		Centre Dandenong Road, Cheltenham at Jells Road	
		Hibiscus Avenue, Cheltenham	
		Taunton Drive, Cheltenham	
		Nancy Street, Cheltenham	

Drain Height	Annual Exceedance Probability (% AEP)	Consequence / Impact	Operational Considerations
		Tiffany Avenue, Cheltenham	
		Justin Court, Cheltenham	
		Snowdon Drive, Cheltenham	
		Grange Road, Cheltenham	
		Second Avenue, Moorabbin Airport	
		Shearson Crescent, Mentone	
		Blackwood Avenue, Mentone	
		Cedar Street, Mentone	
		Derwent Street, Mentone	
		Tamar Court, Mentone	
		Delville Avenue, Mentone	
		Broome Avenue, Mentone	
		Southern Road, Mentone between Lower Dandenong Road and Delville Avenue	
		Sharan Avenue, Mentone	
		Meribah Court, Parkdale	
		McSwain Street, Parkdale near Lower Dandenong Road and at Brisbane Terrace	
		Keith Street, Parkdale	
		Keiller Avenue, Parkdale	
		Grey Street, Parkdale	
		Lawborough Avenue, Parkdale	
		Clare Street, Parkdale near Warren Road	
		Waratah Avenue, Mordialloc	
		Kingston Street, Mordialloc	
		Brownfield Street, Mordialloc	
		McKay Street, Mordialloc	
		Chute Street, Mordialloc between McKay Street and David Street, around Bear Street and between Crown Avenue and Gipps Avenue	
		Elliot Street, Parkdale and Mordialloc	
		Cedric Street, Parkdale and Mordialloc	
		Kershaw Street, Parkdale & Mordialloc	
		Bradshaw Street, Mordialloc near White Street	
		White Street, Mordialloc east of Warren Road and at Myrtle Street	
		Myrtle Street, Mordialloc	
		Manikato Avenue, Mordialloc	
		Edward Street, Mordialloc	

Drain Height	Annual Exceedance Probability (% AEP)	Consequence / Impact	Operational Considerations
		Bear Street, Mordialloc west of Chute Street and near Edward Street	
		Crown Avenue, Mordialloc	
		Lamana Road, Mordialloc	
		Avlona Street, Mordialloc	
		Kareela Street, Mordialloc	
		Percy Street, Mordialloc	
		Gipps Avenue, Mordialloc	
		Bertram Street, Mordialloc	
		Governor Road, Mordialloc between Chute Street and Boundary Road	
		Beach Avenue, Mordialloc	
		Spray Avenue, Mordialloc	
		Wells Road, Mordialloc	
		Boundary Road, Mordialloc at Canterbury Road	
4.45m	4 th February 2011 Flood Level Peak		
4.87m		Embankment Level Height at the Southern Road Retarding Basin	

Table C2.11 – Breakdown of likely consequences at various Mentone gauge level heights along the Heatherton Main Drain with operational considerations

APPENDIX C3 – PARKERS ROAD MAIN DRAIN FLOOD EMERGENCY PLAN

OVERVIEW OF FLOODING CONSEQUENCES

Parkers Road Main Drain is a drainage system that carries stormwater from approximately the City of Kingston Municipal Offices in Cheltenham to Mordialloc where it discharges directly into Port Phillip Bay. The catchment responds to flash flooding.

Key Infrastructure at risk in the Parkers Road Main Drain catchment is areas of the Cheltenham and Mentone shopping Precincts, with a number of residential properties at risk from overland flow paths as well. Balcombe Road and Warrigal Road near Nepean Highway pose the greatest road infrastructure risks.

WARNING TIMES

Whilst there are hydrographic/telemetry stations (river gauges) within the municipality, Melbourne Water does not provide any flood warning service at this point, due to the generally short warning times available.

Hydrographic Monitoring Station	Station No.	Location	Stream Level & Flow Gauge	Rain Gauge	Tide Gauge	Melway Reference
Heatherton Main Drain at Mentone	228262A	At the Southern Rd Retarding Basin, end of Craigmore Avenue, Mentone	✓	✓		87 E5
Sandringham	586184	South East Water's Service Reservoir within the Bayside Waste & Recycling Centre, Talinga Road, Cheltenham		✓		86 D1

Table C3.1 – Hydrographic Monitoring Stations within the Parkers Road Main Drain catchment

These Gauges may provide some warning of expected flooding. See the Melbourne Water website for more information on these gauges: http://www.melbournewater.com.au/waterdata/rainfallandriverleveldata/Pages/Rainfall-and-river-level-new.aspx. It is advised that residents monitor the Bureau of Meteorology's website https://www.bom.gov.au/ and the VicEmergency website https://emergency.vic.gov.au/ or VicSES website https://emergency.vic.gov.au/ or VicSES website https://www.ses.vic.gov.au/ for any thunderstorm, flood or severe weather warnings present for their area.

AREAS OF FLOOD RISK

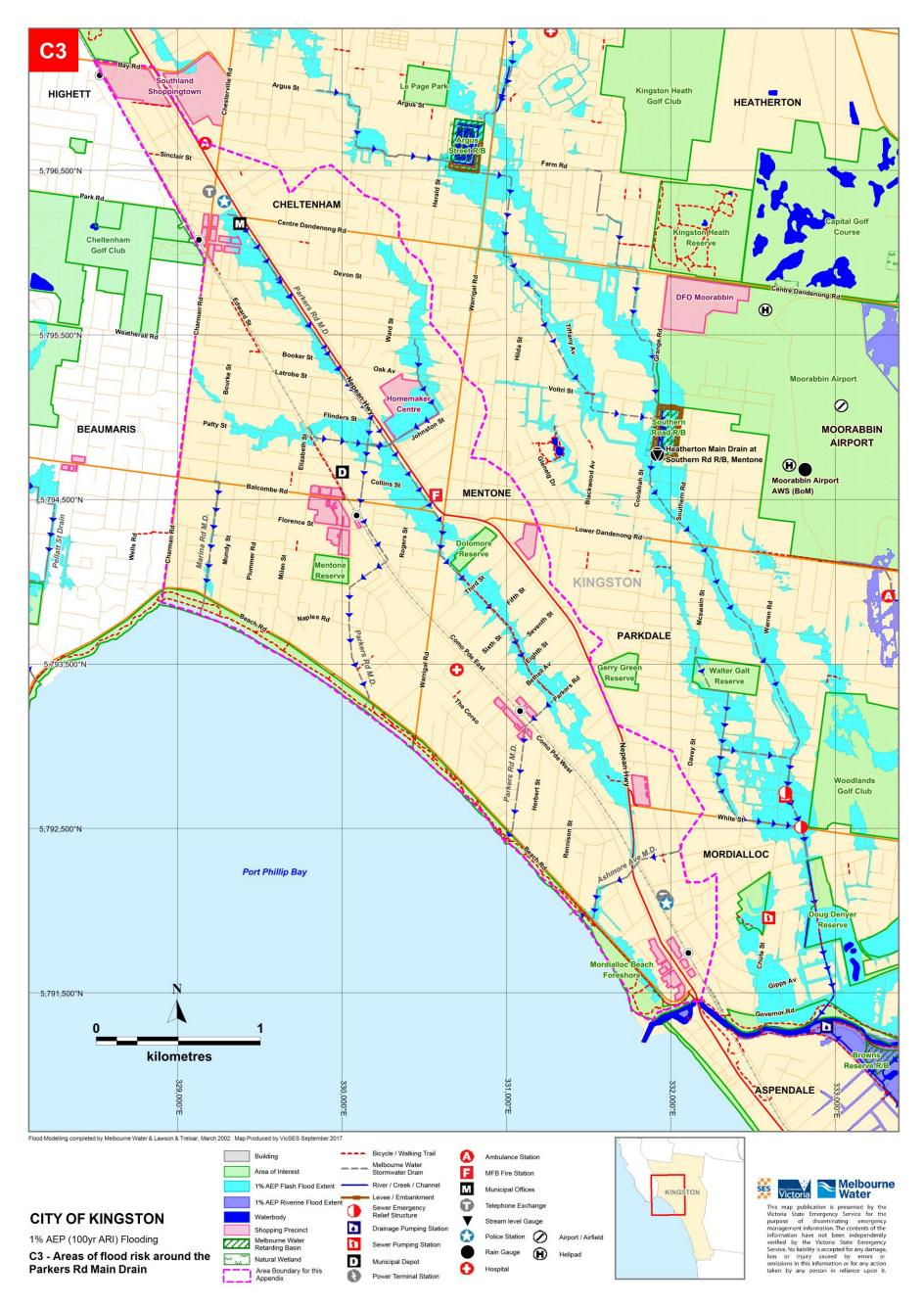


Figure C3 – Areas affected in Mentone, Parkdale & Mordialloc around Parkers Road Main Drain in the City of Kingston

PROPERTIES AT FLOOD RISK

Properties listed in the table below are at risk from flooding during a 1% AEP event. As more intelligence becomes available, this list may change. This table has been populated based on modelling work as part of the Parkers Road Main Drain (Melbourne Water and Lawsom & Treloar, March 2002) flood mapping and risk assessment programs.

This Property Flood Risk Table is presented by the Victoria State Emergency Service for the purpose of disseminating emergency management information. The contents of the information have not been independently verified by the Victoria State Emergency Service. No liability is accepted for any damage, loss or injury caused by errors or omissions in this information or for any action taken by any person in reliance upon it.

Properties at risk from Flooding during a 1% AEP event				
Resident	tial Commercial	Industrial	Rural Public	Use
Street No. at Risk	Street	Suburb	Along Melbourne Water Watercourse	Flood Risk Type
10-12	Balcombe Road	Mentone	Parkers Rd Main Drain	Flash
11-13	Balcombe Road	Mentone	Parkers Rd Main Drain	Flash
14	Balcombe Road	Mentone	Parkers Rd Main Drain	Flash
16	Balcombe Road	Mentone	Parkers Rd Main Drain	Flash
17	Balcombe Road	Mentone	Parkers Rd Main Drain	Flash
18-20	Balcombe Road	Mentone	Parkers Rd Main Drain	Flash
19	Balcombe Road	Mentone	Parkers Rd Main Drain	Flash
21	Balcombe Road	Mentone	Parkers Rd Main Drain	Flash
22	Balcombe Road	Mentone	Parkers Rd Main Drain	Flash
23	Balcombe Road	Mentone	Parkers Rd Main Drain	Flash
24	Balcombe Road	Mentone	Parkers Rd Main Drain	Flash
26	Balcombe Road	Mentone	Parkers Rd Main Drain	Flash
28	Balcombe Road	Mentone	Parkers Rd Main Drain	Flash
30	Balcombe Road	Mentone	Parkers Rd Main Drain	Flash
32	Balcombe Road	Mentone	Parkers Rd Main Drain	Flash
34	Balcombe Road	Mentone	Parkers Rd Main Drain	Flash
36-38	Balcombe Road	Mentone	Parkers Rd Main Drain	Flash
40	Balcombe Road	Mentone	Parkers Rd Main Drain	Flash
42	Balcombe Road	Mentone	Parkers Rd Main Drain	Flash
44	Balcombe Road	Mentone	Parkers Rd Main Drain	Flash
1/46	Balcombe Road	Mentone	Parkers Rd Main Drain	Flash
2/46	Balcombe Road	Mentone	Parkers Rd Main Drain	Flash
3/46	Balcombe Road	Mentone	Parkers Rd Main Drain	Flash
2/50	Balcombe Road	Mentone	Parkers Rd Main Drain	Flash
3/50	Balcombe Road	Mentone	Parkers Rd Main Drain	Flash
2	Bay Street	Mordialloc	Ashmore Ave Main Drain	Flash
182	Beach Road	Parkdale	Ashmore Ave Main Drain	Flash
1/182	Beach Road	Parkdale	Ashmore Ave Main Drain	Flash

Properties at risk from Flooding during a 1% AEP event				
Resident	tial Commercial	Industrial	Rural Public	Use
Street No. at Risk	Street	Suburb	Along Melbourne Water Watercourse	Flood Risk Type
2/182	Beach Road	Parkdale	Ashmore Ave Main Drain	Flash
192	Beach Road	Mordialloc	Ashmore Ave Main Drain	Flash
192A	Beach Road	Mordialloc	Ashmore Ave Main Drain	Flash
1/193	Beach Road	Mordialloc	Ashmore Ave Main Drain	Flash
2/193	Beach Road	Mordialloc	Ashmore Ave Main Drain	Flash
194	Beach Road	Mordialloc	Ashmore Ave Main Drain	Flash
194A	Beach Road	Mordialloc	Ashmore Ave Main Drain	Flash
195	Beach Road	Mordialloc	Ashmore Ave Main Drain	Flash
1/196	Beach Road	Mordialloc	Ashmore Ave Main Drain	Flash
200	Beach Road	Mordialloc	Ashmore Ave Main Drain	Flash
200A	Beach Road	Mordialloc	Ashmore Ave Main Drain	Flash
1/201-202	Beach Road	Mordialloc	Ashmore Ave Main Drain	Flash
2/201-202	Beach Road	Mordialloc	Ashmore Ave Main Drain	Flash
3/201-202	Beach Road	Mordialloc	Ashmore Ave Main Drain	Flash
4/201-202	Beach Road	Mordialloc	Ashmore Ave Main Drain	Flash
203	Beach Road	Mordialloc	Ashmore Ave Main Drain	Flash
2/204-205	Beach Road	Mordialloc	Ashmore Ave Main Drain	Flash
3/204-205	Beach Road	Mordialloc	Ashmore Ave Main Drain	Flash
4/204-205	Beach Road	Mordialloc	Ashmore Ave Main Drain	Flash
206	Beach Road	Mordialloc	Ashmore Ave Main Drain	Flash
207-208	Beach Road	Mordialloc	Ashmore Ave Main Drain	Flash
209	Beach Road	Mordialloc	Ashmore Ave Main Drain	Flash
210	Beach Road	Mordialloc	Ashmore Ave Main Drain	Flash
211	Beach Road	Mordialloc	Ashmore Ave Main Drain	Flash
15	Bethell Avenue	Parkdale	Parkers Rd Main Drain	Flash
16	Bethell Avenue	Parkdale	Parkers Rd Main Drain	Flash
17	Bethell Avenue	Parkdale	Parkers Rd Main Drain	Flash
18	Bethell Avenue	Parkdale	Parkers Rd Main Drain	Flash
19	Bethell Avenue	Parkdale	Parkers Rd Main Drain	Flash
20	Bethell Avenue	Parkdale	Parkers Rd Main Drain	Flash
21	Bethell Avenue	Parkdale	Parkers Rd Main Drain	Flash
22	Bethell Avenue	Parkdale	Parkers Rd Main Drain	Flash
23	Bethell Avenue	Parkdale	Parkers Rd Main Drain	Flash
24	Bethell Avenue	Parkdale	Parkers Rd Main Drain	Flash
1	Blanche Avenue	Parkdale	Parkers Rd Main Drain	Flash
3	Blanche Avenue	Parkdale	Parkers Rd Main Drain	Flash

Properties at risk from Flooding during a 1% AEP event				
Residen	tial Commercial	Industrial	Rural Publi	c Use
Street No. at Risk	Street	Suburb	Along Melbourne Water Watercourse	Flood Risk Type
7	Blanche Avenue	Parkdale	Parkers Rd Main Drain	Flash
9	Blanche Avenue	Parkdale	Parkers Rd Main Drain	Flash
16	Blanche Avenue	Parkdale	Parkers Rd Main Drain	Flash
18	Blanche Avenue	Parkdale	Parkers Rd Main Drain	Flash
33	Booker Street	Cheltenham	Parkers Rd Main Drain	Flash
35	Booker Street	Cheltenham	Parkers Rd Main Drain	Flash
37	Booker Street	Cheltenham	Parkers Rd Main Drain	Flash
1/38	Booker Street	Cheltenham	Parkers Rd Main Drain	Flash
2/38	Booker Street	Cheltenham	Parkers Rd Main Drain	Flash
3/38	Booker Street	Cheltenham	Parkers Rd Main Drain	Flash
4/38	Booker Street	Cheltenham	Parkers Rd Main Drain	Flash
5/38	Booker Street	Cheltenham	Parkers Rd Main Drain	Flash
6/38	Booker Street	Cheltenham	Parkers Rd Main Drain	Flash
7/38	Booker Street	Cheltenham	Parkers Rd Main Drain	Flash
8/38	Booker Street	Cheltenham	Parkers Rd Main Drain	Flash
1/40	Booker Street	Cheltenham	Parkers Rd Main Drain	Flash
2/40	Booker Street	Cheltenham	Parkers Rd Main Drain	Flash
3/40	Booker Street	Cheltenham	Parkers Rd Main Drain	Flash
4/40	Booker Street	Cheltenham	Parkers Rd Main Drain	Flash
1/26	Bourke Street	Mentone	Patty Street Main Drain	Flash
2/26	Bourke Street	Mentone	Patty Street Main Drain	Flash
3/26	Bourke Street	Mentone	Patty Street Main Drain	Flash
4/26	Bourke Street	Mentone	Patty Street Main Drain	Flash
5/26	Bourke Street	Mentone	Patty Street Main Drain	Flash
6/26	Bourke Street	Mentone	Patty Street Main Drain	Flash
28	Bourke Street	Mentone	Patty Street Main Drain	Flash
2/30	Charles Street	Cheltenham	Parkers Rd Main Drain	Flash
25	Childers Street	Mentone	Parkers Rd Main Drain	Flash
27A	Childers Street	Mentone	Parkers Rd Main Drain	Flash
27B	Childers Street	Mentone	Parkers Rd Main Drain	Flash
1/29-31	Childers Street	Mentone	Parkers Rd Main Drain	Flash
2/29-31	Childers Street	Mentone	Parkers Rd Main Drain	Flash
3/29-31	Childers Street	Mentone	Parkers Rd Main Drain	Flash
4/29-31	Childers Street	Mentone	Parkers Rd Main Drain	Flash
5/29-31	Childers Street	Mentone	Parkers Rd Main Drain	Flash
35	Childers Street	Mentone	Parkers Rd Main Drain	Flash

Properties at	Properties at risk from Flooding during a 1% AEP event				
Resident	tial Commercial	Industrial	Rural Publi	c Use	
Street No. at Risk	Street	Suburb	Along Melbourne Water Watercourse	Flood Risk Type	
117	Collins Street	Mentone	Parkers Rd Main Drain	Flash	
119	Collins Street	Mentone	Parkers Rd Main Drain	Flash	
2/121	Collins Street	Mentone	Parkers Rd Main Drain	Flash	
3/121	Collins Street	Mentone	Parkers Rd Main Drain	Flash	
123	Collins Street	Mentone	Parkers Rd Main Drain	Flash	
125	Collins Street	Mentone	Parkers Rd Main Drain	Flash	
127	Collins Street	Mentone	Parkers Rd Main Drain	Flash	
129	Collins Street	Mentone	Parkers Rd Main Drain	Flash	
1/130	Collins Street	Mentone	Parkers Rd Main Drain	Flash	
2/130	Collins Street	Mentone	Parkers Rd Main Drain	Flash	
3/130	Collins Street	Mentone	Parkers Rd Main Drain	Flash	
131	Collins Street	Mentone	Parkers Rd Main Drain	Flash	
132	Collins Street	Mentone	Parkers Rd Main Drain	Flash	
133	Collins Street	Mentone	Parkers Rd Main Drain	Flash	
1/134	Collins Street	Mentone	Parkers Rd Main Drain	Flash	
3/134	Collins Street	Mentone	Parkers Rd Main Drain	Flash	
135	Collins Street	Mentone	Parkers Rd Main Drain	Flash	
1/136	Collins Street	Mentone	Parkers Rd Main Drain	Flash	
2/136	Collins Street	Mentone	Parkers Rd Main Drain	Flash	
1/138	Collins Street	Mentone	Parkers Rd Main Drain	Flash	
2/140	Collins Street	Mentone	Parkers Rd Main Drain	Flash	
1/142	Collins Street	Mentone	Parkers Rd Main Drain	Flash	
2/142	Collins Street	Mentone	Parkers Rd Main Drain	Flash	
9/144	Collins Street	Mentone	Parkers Rd Main Drain	Flash	
3/257	Como Parade	Parkdale	Parkers Rd Main Drain	Flash	
259C	Como Parade	Parkdale	Parkers Rd Main Drain	Flash	
4/261	Como Parade	Parkdale	Parkers Rd Main Drain	Flash	
5/261	Como Parade	Parkdale	Parkers Rd Main Drain	Flash	
6/261	Como Parade	Parkdale	Parkers Rd Main Drain	Flash	
85	Devon Street	Cheltenham	Oak Grove Drain	Flash	
87	Devon Street	Cheltenham	Oak Grove Drain	Flash	
89	Devon Street	Cheltenham	Oak Grove Drain	Flash	
91	Devon Street	Cheltenham	Oak Grove Drain	Flash	
96	Devon Street	Cheltenham	Oak Grove Drain	Flash	
98A	Devon Street	Cheltenham	Oak Grove Drain	Flash	
98B	Devon Street	Cheltenham	Oak Grove Drain	Flash	

Properties at	Properties at risk from Flooding during a 1% AEP event				
Residen	tial Commercial	Industrial	Rural Publi	c Use	
Street No. at Risk	Street	Suburb	Along Melbourne Water Watercourse	Flood Risk Type	
100	Devon Street	Cheltenham	Oak Grove Drain	Flash	
1/38	Eden Street	Cheltenham	Parkers Rd Main Drain	Flash	
5	Egerton Avenue	Cheltenham	Oak Grove Drain	Flash	
7	Egerton Avenue	Cheltenham	Oak Grove Drain	Flash	
9	Egerton Avenue	Cheltenham	Oak Grove Drain	Flash	
16	Eighth Street	Parkdale	Parkers Rd Main Drain	Flash	
1/18	Eighth Street	Parkdale	Parkers Rd Main Drain	Flash	
2/18	Eighth Street	Parkdale	Parkers Rd Main Drain	Flash	
1/19	Eighth Street	Parkdale	Parkers Rd Main Drain	Flash	
2/19	Eighth Street	Parkdale	Parkers Rd Main Drain	Flash	
20	Eighth Street	Parkdale	Parkers Rd Main Drain	Flash	
21	Eighth Street	Parkdale	Parkers Rd Main Drain	Flash	
21A	Eighth Street	Parkdale	Parkers Rd Main Drain	Flash	
22	Eighth Street	Parkdale	Parkers Rd Main Drain	Flash	
24	Eighth Street	Parkdale	Parkers Rd Main Drain	Flash	
26	Eighth Street	Parkdale	Parkers Rd Main Drain	Flash	
18	Elizabeth Street	Mentone	Patty Street Main Drain	Flash	
20	Elizabeth Street	Mentone	Patty Street Main Drain	Flash	
33	Elizabeth Street	Mentone	Patty Street Main Drain	Flash	
17	Elliott Street	Cheltenham	Oak Grove Drain	Flash	
18	Elliott Street	Cheltenham	Oak Grove Drain	Flash	
19B	Elliott Street	Cheltenham	Oak Grove Drain	Flash	
19A	Elliott Street	Cheltenham	Oak Grove Drain	Flash	
20	Elliott Street	Cheltenham	Oak Grove Drain	Flash	
21	Elliott Street	Cheltenham	Oak Grove Drain	Flash	
22	Elliott Street	Cheltenham	Oak Grove Drain	Flash	
23A	Elliott Street	Cheltenham	Oak Grove Drain	Flash	
23B	Elliott Street	Cheltenham	Oak Grove Drain	Flash	
24	Elliott Street	Cheltenham	Oak Grove Drain	Flash	
25	Elliott Street	Cheltenham	Oak Grove Drain	Flash	
26	Elliott Street	Cheltenham	Oak Grove Drain	Flash	
15	Elm Grove	Parkdale	Parkers Rd Main Drain	Flash	
1/16	Elm Grove	Parkdale	Parkers Rd Main Drain	Flash	
2/16	Elm Grove	Parkdale	Parkers Rd Main Drain	Flash	
3/16	Elm Grove	Parkdale	Parkers Rd Main Drain	Flash	
17	Elm Grove	Parkdale	Parkers Rd Main Drain	Flash	

Properties at risk from Flooding during a 1% AEP event				
Residen	tial Commercial	Industrial	Rural Public	c Use
Street No. at Risk	Street	Suburb	Along Melbourne Water Watercourse	Flood Risk Type
18	Elm Grove	Parkdale	Parkers Rd Main Drain	Flash
19	Elm Grove	Parkdale	Parkers Rd Main Drain	Flash
20	Elm Grove	Parkdale	Parkers Rd Main Drain	Flash
21	Elm Grove	Parkdale	Parkers Rd Main Drain	Flash
22	Elm Grove	Parkdale	Parkers Rd Main Drain	Flash
24	Elm Grove	Parkdale	Parkers Rd Main Drain	Flash
10	Elman Road	Cheltenham	Parkers Rd Main Drain	Flash
17A	Elman Road	Cheltenham	Parkers Rd Main Drain	Flash
19	Elman Road	Cheltenham	Parkers Rd Main Drain	Flash
19	Eveline Avenue	Parkdale	Parkers Rd Main Drain	Flash
21	Eveline Avenue	Parkdale	Parkers Rd Main Drain	Flash
30	Fifth Street	Parkdale	Parkers Rd Main Drain	Flash
30A	Fifth Street	Parkdale	Parkers Rd Main Drain	Flash
32	Fifth Street	Parkdale	Parkers Rd Main Drain	Flash
33	Fifth Street	Parkdale	Parkers Rd Main Drain	Flash
34	Fifth Street	Parkdale	Parkers Rd Main Drain	Flash
35	Fifth Street	Parkdale	Parkers Rd Main Drain	Flash
37	Fifth Street	Parkdale	Parkers Rd Main Drain	Flash
9	First Street	Parkdale	Parkers Rd Main Drain	Flash
76	Flinders Street	Mentone	Patty Street Main Drain	Flash
78	Flinders Street	Mentone	Patty Street Main Drain	Flash
1/80	Flinders Street	Mentone	Patty Street Main Drain	Flash
2/80	Flinders Street	Mentone	Patty Street Main Drain	Flash
84	Flinders Street	Mentone	Patty Street Main Drain	Flash
86	Flinders Street	Mentone	Patty Street Main Drain	Flash
1/88	Flinders Street	Mentone	Patty Street Main Drain	Flash
2/88	Flinders Street	Mentone	Patty Street Main Drain	Flash
90	Flinders Street	Mentone	Patty Street Main Drain	Flash
92	Flinders Street	Mentone	Patty Street Main Drain	Flash
94	Flinders Street	Mentone	Patty Street Main Drain	Flash
96	Flinders Street	Mentone	Patty Street Main Drain	Flash
98	Flinders Street	Mentone	Patty Street Main Drain	Flash
100	Flinders Street	Mentone	Patty Street Main Drain	Flash
102	Flinders Street	Mentone	Patty Street Main Drain	Flash
104	Flinders Street	Mentone	Patty Street Main Drain	Flash
10	Follett Road	Cheltenham	Oak Grove Drain	Flash

Properties at risk from Flooding during a 1% AEP event					
Resident	tial Commercial	Industrial	Rural Publi	c Use	
Street No. at Risk	Street	Suburb	Along Melbourne Water Watercourse	Flood Risk Type	
1/12	Follett Road	Cheltenham	Oak Grove Drain	Flash	
2/12	Follett Road	Cheltenham	Oak Grove Drain	Flash	
3/12	Follett Road	Cheltenham	Oak Grove Drain	Flash	
14	Follett Road	Cheltenham	Oak Grove Drain	Flash	
16	Follett Road	Cheltenham	Oak Grove Drain	Flash	
1/29	Follett Road	Cheltenham	Oak Grove Drain	Flash	
31	Follett Road	Cheltenham	Oak Grove Drain	Flash	
33	Follett Road	Cheltenham	Oak Grove Drain	Flash	
23	Fourth Street	Parkdale	Parkers Rd Main Drain	Flash	
24	Fourth Street	Parkdale	Parkers Rd Main Drain	Flash	
25	Fourth Street	Parkdale	Parkers Rd Main Drain	Flash	
26	Fourth Street	Parkdale	Parkers Rd Main Drain	Flash	
27	Fourth Street	Parkdale	Parkers Rd Main Drain	Flash	
28	Fourth Street	Parkdale	Parkers Rd Main Drain	Flash	
29	Fourth Street	Parkdale	Parkers Rd Main Drain	Flash	
30	Fourth Street	Parkdale	Parkers Rd Main Drain	Flash	
31A	Fourth Street	Parkdale	Parkers Rd Main Drain	Flash	
31B	Fourth Street	Parkdale	Parkers Rd Main Drain	Flash	
32	Fourth Street	Parkdale	Parkers Rd Main Drain	Flash	
33	Fourth Street	Parkdale	Parkers Rd Main Drain	Flash	
34	Fourth Street	Parkdale	Parkers Rd Main Drain	Flash	
35	Fourth Street	Parkdale	Parkers Rd Main Drain	Flash	
36	Fourth Street	Parkdale	Parkers Rd Main Drain	Flash	
37	Fourth Street	Parkdale	Parkers Rd Main Drain	Flash	
39	Fourth Street	Parkdale	Parkers Rd Main Drain	Flash	
41-43	Fourth Street	Parkdale	Parkers Rd Main Drain	Flash	
1/1	Franklin Street	Mentone	Patty Street Main Drain	Flash	
2/1	Franklin Street	Mentone	Patty Street Main Drain	Flash	
2	Franklin Street	Mentone	Patty Street Main Drain	Flash	
3	Franklin Street	Mentone	Patty Street Main Drain	Flash	
3A	Franklin Street	Mentone	Patty Street Main Drain	Flash	
4B	Franklin Street	Mentone	Patty Street Main Drain	Flash	
4A	Franklin Street	Mentone	Patty Street Main Drain	Flash	
5	Franklin Street	Mentone	Patty Street Main Drain	Flash	
5A	Franklin Street	Mentone	Patty Street Main Drain	Flash	
6	Franklin Street	Mentone	Patty Street Main Drain	Flash	

Properties at	risk from Flooding during a 1%	AEP event		
Residen	tial Commercial	Industrial	Rural Publi	c Use
Street No. at Risk	Street	Suburb	Along Melbourne Water Watercourse	Flood Risk Type
7	Franklin Street	Mentone	Patty Street Main Drain	Flash
8	Franklin Street	Mentone	Patty Street Main Drain	Flash
10	Franklin Street	Mentone	Patty Street Main Drain	Flash
1/2	Harpley Street	Cheltenham	Oak Grove Drain	Flash
2/2	Harpley Street	Cheltenham	Oak Grove Drain	Flash
1/4	Harpley Street	Cheltenham	Oak Grove Drain	Flash
2/4	Harpley Street	Cheltenham	Oak Grove Drain	Flash
6	Harpley Street	Cheltenham	Oak Grove Drain	Flash
8	Harpley Street	Cheltenham	Oak Grove Drain	Flash
9	Harpley Street	Cheltenham	Oak Grove Drain	Flash
2/10	Harpley Street	Cheltenham	Oak Grove Drain	Flash
11	Harpley Street	Cheltenham	Oak Grove Drain	Flash
12	Harpley Street	Cheltenham	Oak Grove Drain	Flash
1/13	Harpley Street	Cheltenham	Oak Grove Drain	Flash
2/13	Harpley Street	Cheltenham	Oak Grove Drain	Flash
14	Harpley Street	Cheltenham	Oak Grove Drain	Flash
15A	Harpley Street	Cheltenham	Oak Grove Drain	Flash
15B	Harpley Street	Cheltenham	Oak Grove Drain	Flash
16	Harpley Street	Cheltenham	Oak Grove Drain	Flash
17	Harpley Street	Cheltenham	Oak Grove Drain	Flash
18	Harpley Street	Cheltenham	Oak Grove Drain	Flash
19	Harpley Street	Cheltenham	Oak Grove Drain	Flash
20	Harpley Street	Cheltenham	Oak Grove Drain	Flash
21	Harpley Street	Cheltenham	Oak Grove Drain	Flash
23	Harpley Street	Cheltenham	Oak Grove Drain	Flash
25	Harpley Street	Cheltenham	Oak Grove Drain	Flash
1	Holmby Road	Cheltenham	Parkers Rd Main Drain	Flash
3	Holmby Road	Cheltenham	Parkers Rd Main Drain	Flash
5	Holmby Road	Cheltenham	Parkers Rd Main Drain	Flash
7	Holmby Road	Cheltenham	Parkers Rd Main Drain	Flash
9	Holmby Road	Cheltenham	Parkers Rd Main Drain	Flash
11	Holmby Road	Cheltenham	Parkers Rd Main Drain	Flash
13	Holmby Road	Cheltenham	Parkers Rd Main Drain	Flash
1	Ilma Court	Parkdale	Parkers Rd Main Drain	Flash
2	Ilma Court	Parkdale	Parkers Rd Main Drain	Flash
4	Ilma Court	Parkdale	Parkers Rd Main Drain	Flash

Properties at risk from Flooding during a 1% AEP event				
Residen	tial Commercial	Industrial	Rural Publi	c Use
Street No. at Risk	Street	Suburb	Along Melbourne Water Watercourse	Flood Risk Type
5A	Ilma Court	Parkdale	Parkers Rd Main Drain	Flash
5B	Ilma Court	Parkdale	Parkers Rd Main Drain	Flash
6	Ilma Court	Parkdale	Parkers Rd Main Drain	Flash
7	Ilma Court	Parkdale	Parkers Rd Main Drain	Flash
3	Isabella Street	Parkdale	Parkers Rd Main Drain	Flash
1/4	Isabella Street	Parkdale	Parkers Rd Main Drain	Flash
2/4	Isabella Street	Parkdale	Parkers Rd Main Drain	Flash
1/5	Isabella Street	Parkdale	Parkers Rd Main Drain	Flash
1C	Johnston Street	Mentone	Oak Grove Drain	Flash
1B	Johnston Street	Mentone	Oak Grove Drain	Flash
3	Johnston Street	Mentone	Oak Grove Drain	Flash
5A	Johnston Street	Mentone	Oak Grove Drain	Flash
5B	Johnston Street	Mentone	Oak Grove Drain	Flash
7	Johnston Street	Mentone	Oak Grove Drain	Flash
9	Johnston Street	Mentone	Oak Grove Drain	Flash
1/9	Laburnum Street	Parkdale	Parkers Rd Main Drain	Flash
2/9	Laburnum Street	Parkdale	Parkers Rd Main Drain	Flash
3/9	Laburnum Street	Parkdale	Parkers Rd Main Drain	Flash
4/9	Laburnum Street	Parkdale	Parkers Rd Main Drain	Flash
10	Laburnum Street	Parkdale	Parkers Rd Main Drain	Flash
11	Laburnum Street	Parkdale	Parkers Rd Main Drain	Flash
12	Laburnum Street	Parkdale	Parkers Rd Main Drain	Flash
8	Mena Avenue	Cheltenham	Oak Grove Drain	Flash
14	Moonda Grove	Cheltenham	Oak Grove Drain	Flash
16	Moonda Grove	Cheltenham	Oak Grove Drain	Flash
18	Moonda Grove	Cheltenham	Oak Grove Drain	Flash
20	Moonda Grove	Cheltenham	Oak Grove Drain	Flash
29	Nepean Highway	Mentone	Oak Grove Drain	Flash
61A	Nepean Highway	Mentone	Oak Grove Drain	Flash
61B	Nepean Highway	Mentone	Oak Grove Drain	Flash
66-70	Nepean Highway	Mentone	Parkers Rd Main Drain	Flash
78	Nepean Highway	Mentone	Parkers Rd Main Drain	Flash
80	Nepean Highway	Mentone	Parkers Rd Main Drain	Flash
2/82	Nepean Highway	Mentone	Parkers Rd Main Drain	Flash
84	Nepean Highway	Mentone	Parkers Rd Main Drain	Flash
86	Nepean Highway	Mentone	Parkers Rd Main Drain	Flash

Properties at risk from Flooding during a 1% AEP event				
Resident	tial Commercial	Industrial	Rural Publi	c Use
Street No. at Risk	Street	Suburb	Along Melbourne Water Watercourse	Flood Risk Type
88	Nepean Highway	Mentone	Parkers Rd Main Drain	Flash
92	Nepean Highway	Mentone	Parkers Rd Main Drain	Flash
94	Nepean Highway	Mentone	Parkers Rd Main Drain	Flash
2/96	Nepean Highway	Mentone	Parkers Rd Main Drain	Flash
98	Nepean Highway	Mentone	Parkers Rd Main Drain	Flash
100	Nepean Highway	Mentone	Parkers Rd Main Drain	Flash
102	Nepean Highway	Mentone	Parkers Rd Main Drain	Flash
104	Nepean Highway	Mentone	Parkers Rd Main Drain	Flash
106	Nepean Highway	Mentone	Parkers Rd Main Drain	Flash
108	Nepean Highway	Mentone	Parkers Rd Main Drain	Flash
110	Nepean Highway	Mentone	Parkers Rd Main Drain	Flash
112	Nepean Highway	Mentone	Parkers Rd Main Drain	Flash
114	Nepean Highway	Mentone	Parkers Rd Main Drain	Flash
5/410	Nepean Highway	Parkdale	Parkers Rd Main Drain	Flash
6/410	Nepean Highway	Parkdale	Parkers Rd Main Drain	Flash
430	Nepean Highway	Parkdale	Parkers Rd Main Drain	Flash
9/432	Nepean Highway	Parkdale	Parkers Rd Main Drain	Flash
1/436	Nepean Highway	Parkdale	Parkers Rd Main Drain	Flash
2/436	Nepean Highway	Parkdale	Parkers Rd Main Drain	Flash
3/436	Nepean Highway	Parkdale	Parkers Rd Main Drain	Flash
4/436	Nepean Highway	Parkdale	Parkers Rd Main Drain	Flash
5/436	Nepean Highway	Parkdale	Parkers Rd Main Drain	Flash
6/436	Nepean Highway	Parkdale	Parkers Rd Main Drain	Flash
7/436	Nepean Highway	Parkdale	Parkers Rd Main Drain	Flash
8/436	Nepean Highway	Parkdale	Parkers Rd Main Drain	Flash
1/438-440	Nepean Highway	Parkdale	Parkers Rd Main Drain	Flash
2/438-440	Nepean Highway	Parkdale	Parkers Rd Main Drain	Flash
3/438-440	Nepean Highway	Parkdale	Parkers Rd Main Drain	Flash
4/438-440	Nepean Highway	Parkdale	Parkers Rd Main Drain	Flash
5/438-440	Nepean Highway	Parkdale	Parkers Rd Main Drain	Flash
6/438-440	Nepean Highway	Parkdale	Parkers Rd Main Drain	Flash
7/438-440	Nepean Highway	Parkdale	Parkers Rd Main Drain	Flash
8/438-440	Nepean Highway	Parkdale	Parkers Rd Main Drain	Flash
9/438-440	Nepean Highway	Parkdale	Parkers Rd Main Drain	Flash
10/438-440	Nepean Highway	Parkdale	Parkers Rd Main Drain	Flash
11/438-440	Nepean Highway	Parkdale	Parkers Rd Main Drain	Flash

Properties at	risk from Flooding during a 1% A	EP event		
Resident	cial Commercial	Industrial	Rural Publi	c Use
Street No. at Risk	Street	Suburb	Along Melbourne Water Watercourse	Flood Risk Type
12/438-440	Nepean Highway	Parkdale	Parkers Rd Main Drain	Flash
13/438-440	Nepean Highway	Parkdale	Parkers Rd Main Drain	Flash
14/438-440	Nepean Highway	Parkdale	Parkers Rd Main Drain	Flash
442	Nepean Highway	Parkdale	Parkers Rd Main Drain	Flash
444	Nepean Highway	Parkdale	Parkers Rd Main Drain	Flash
446	Nepean Highway	Parkdale	Parkers Rd Main Drain	Flash
4/448	Nepean Highway	Parkdale	Parkers Rd Main Drain	Flash
1228	Nepean Highway	Cheltenham	Parkers Rd Main Drain	Flash
1234	Nepean Highway	Cheltenham	Parkers Rd Main Drain	Flash
1236	Nepean Highway	Cheltenham	Parkers Rd Main Drain	Flash
1238	Nepean Highway	Cheltenham	Parkers Rd Main Drain	Flash
2/1242A	Nepean Highway	Cheltenham	Parkers Rd Main Drain	Flash
1244	Nepean Highway	Cheltenham	Parkers Rd Main Drain	Flash
6/1248	Nepean Highway	Cheltenham	Parkers Rd Main Drain	Flash
1250	Nepean Highway	Cheltenham	Parkers Rd Main Drain	Flash
3/1252	Nepean Highway	Cheltenham	Parkers Rd Main Drain	Flash
1254	Nepean Highway	Cheltenham	Parkers Rd Main Drain	Flash
1256	Nepean Highway	Cheltenham	Parkers Rd Main Drain	Flash
1258	Nepean Highway	Cheltenham	Parkers Rd Main Drain	Flash
1260	Nepean Highway	Cheltenham	Parkers Rd Main Drain	Flash
1262	Nepean Highway	Cheltenham	Parkers Rd Main Drain	Flash
1264	Nepean Highway	Cheltenham	Parkers Rd Main Drain	Flash
1/1268	Nepean Highway	Cheltenham	Parkers Rd Main Drain	Flash
2/1268	Nepean Highway	Cheltenham	Parkers Rd Main Drain	Flash
3/1268	Nepean Highway	Cheltenham	Parkers Rd Main Drain	Flash
4/1268	Nepean Highway	Cheltenham	Parkers Rd Main Drain	Flash
1/1270	Nepean Highway	Cheltenham	Parkers Rd Main Drain	Flash
2/1270	Nepean Highway	Cheltenham	Parkers Rd Main Drain	Flash
1272	Nepean Highway	Cheltenham	Parkers Rd Main Drain	Flash
1274	Nepean Highway	Cheltenham	Parkers Rd Main Drain	Flash
1276	Nepean Highway	Cheltenham	Parkers Rd Main Drain	Flash
1278	Nepean Highway	Cheltenham	Parkers Rd Main Drain	Flash
1/1280	Nepean Highway	Cheltenham	Parkers Rd Main Drain	Flash
1282	Nepean Highway	Cheltenham	Parkers Rd Main Drain	Flash
1284	Nepean Highway	Cheltenham	Parkers Rd Main Drain	Flash
1/1296	Nepean Highway	Cheltenham	Parkers Rd Main Drain	Flash

Properties at	risk from Flooding during a 1% A	AEP event		
Resident	tial Commercial	Industrial	Rural Pul	olic Use
Street No. at Risk	Street	Suburb	Along Melbourne Water Watercourse	Flood Risk Type
1/1298	Nepean Highway	Cheltenham	Parkers Rd Main Drain	Flash
1/1308	Nepean Highway	Cheltenham	Parkers Rd Main Drain	Flash
2/1308	Nepean Highway	Cheltenham	Parkers Rd Main Drain	Flash
1310	Nepean Highway	Cheltenham	Parkers Rd Main Drain	Flash
1312	Nepean Highway	Cheltenham	Parkers Rd Main Drain	Flash
1312A	Nepean Highway	Cheltenham	Parkers Rd Main Drain	Flash
1312B	Nepean Highway	Cheltenham	Parkers Rd Main Drain	Flash
1314	Nepean Highway	Cheltenham	Parkers Rd Main Drain	Flash
1316	Nepean Highway	Cheltenham	Parkers Rd Main Drain	Flash
1318	Nepean Highway	Cheltenham	Parkers Rd Main Drain	Flash
1320	Nepean Highway	Cheltenham	Parkers Rd Main Drain	Flash
1	Norland Street	Cheltenham	Oak Grove Drain	Flash
2	Norland Street	Cheltenham	Oak Grove Drain	Flash
3	Norland Street	Cheltenham	Oak Grove Drain	Flash
5B	Norland Street	Cheltenham	Oak Grove Drain	Flash
5A	Norland Street	Cheltenham	Oak Grove Drain	Flash
7A	Norland Street	Cheltenham	Oak Grove Drain	Flash
43	Oak Avenue	Cheltenham	Oak Grove Drain	Flash
1/45	Oak Avenue	Cheltenham	Oak Grove Drain	Flash
2/45	Oak Avenue	Cheltenham	Oak Grove Drain	Flash
47	Oak Avenue	Cheltenham	Oak Grove Drain	Flash
3	Page Street	Cheltenham	Parkers Rd Main Drain	Flash
122B	Parkers Road	Parkdale	Parkers Rd Main Drain	Flash
124	Parkers Road	Parkdale	Parkers Rd Main Drain	Flash
1/132	Parkers Road	Parkdale	Parkers Rd Main Drain	Flash
2/132	Parkers Road	Parkdale	Parkers Rd Main Drain	Flash
134	Parkers Road	Parkdale	Parkers Rd Main Drain	Flash
3/136	Parkers Road	Parkdale	Parkers Rd Main Drain	Flash
153	Parkers Road	Parkdale	Parkers Rd Main Drain	Flash
155	Parkers Road	Parkdale	Parkers Rd Main Drain	Flash
157	Parkers Road	Parkdale	Parkers Rd Main Drain	Flash
159	Parkers Road	Parkdale	Parkers Rd Main Drain	Flash
161	Parkers Road	Parkdale	Parkers Rd Main Drain	Flash
163	Parkers Road	Parkdale	Parkers Rd Main Drain	Flash
165	Parkers Road	Parkdale	Parkers Rd Main Drain	Flash
167	Parkers Road	Parkdale	Parkers Rd Main Drain	Flash

Properties at risk from Flooding during a 1% AEP event				
Residen	tial Commercial	Industrial	Rural Public	c Use
Street No. at Risk	Street	Suburb	Along Melbourne Water Watercourse	Flood Risk Type
169	Parkers Road	Parkdale	Parkers Rd Main Drain	Flash
1/20	Patty Street	Mentone	Patty Street Main Drain	Flash
2/20	Patty Street	Mentone	Patty Street Main Drain	Flash
1/22	Patty Street	Mentone	Patty Street Main Drain	Flash
2/22	Patty Street	Mentone	Patty Street Main Drain	Flash
3/22	Patty Street	Mentone	Patty Street Main Drain	Flash
23	Patty Street	Mentone	Patty Street Main Drain	Flash
1/24	Patty Street	Mentone	Patty Street Main Drain	Flash
2/24	Patty Street	Mentone	Patty Street Main Drain	Flash
1/26	Patty Street	Mentone	Patty Street Main Drain	Flash
32	Patty Street	Mentone	Patty Street Main Drain	Flash
34	Patty Street	Mentone	Patty Street Main Drain	Flash
36	Patty Street	Mentone	Patty Street Main Drain	Flash
38	Patty Street	Mentone	Patty Street Main Drain	Flash
42	Patty Street	Mentone	Patty Street Main Drain	Flash
44	Patty Street	Mentone	Patty Street Main Drain	Flash
1/46-48	Patty Street	Mentone	Patty Street Main Drain	Flash
7/46-48	Patty Street	Mentone	Patty Street Main Drain	Flash
8/46-48	Patty Street	Mentone	Patty Street Main Drain	Flash
57	Patty Street	Mentone	Patty Street Main Drain	Flash
1/59-61	Patty Street	Mentone	Patty Street Main Drain	Flash
2/59-61	Patty Street	Mentone	Patty Street Main Drain	Flash
3/59-61	Patty Street	Mentone	Patty Street Main Drain	Flash
4/59-61	Patty Street	Mentone	Patty Street Main Drain	Flash
5/59-61	Patty Street	Mentone	Patty Street Main Drain	Flash
6/59-61	Patty Street	Mentone	Patty Street Main Drain	Flash
7/59-61	Patty Street	Mentone	Patty Street Main Drain	Flash
8/59-61	Patty Street	Mentone	Patty Street Main Drain	Flash
9/59-61	Patty Street	Mentone	Patty Street Main Drain	Flash
60	Patty Street	Mentone	Patty Street Main Drain	Flash
63	Patty Street	Mentone	Patty Street Main Drain	Flash
65	Patty Street	Mentone	Patty Street Main Drain	Flash
1/67	Patty Street	Mentone	Patty Street Main Drain	Flash
2/67	Patty Street	Mentone	Patty Street Main Drain	Flash
1/69	Patty Street	Mentone	Patty Street Main Drain	Flash
2/69	Patty Street	Mentone	Patty Street Main Drain	Flash

Properties at	risk from Flooding during a 1% A	AEP event		
Residen	tial Commercial	Industrial	Rural Publi	c Use
Street No. at Risk	Street	Suburb	Along Melbourne Water Watercourse	Flood Risk Type
3/69	Patty Street	Mentone	Patty Street Main Drain	Flash
71	Patty Street	Mentone	Patty Street Main Drain	Flash
73	Patty Street	Mentone	Patty Street Main Drain	Flash
85	Patty Street	Mentone	Patty Street Main Drain	Flash
103	Patty Street	Mentone	Patty Street Main Drain	Flash
105A	Patty Street	Mentone	Patty Street Main Drain	Flash
105B	Patty Street	Mentone	Patty Street Main Drain	Flash
107	Patty Street	Mentone	Patty Street Main Drain	Flash
109	Patty Street	Mentone	Patty Street Main Drain	Flash
110	Patty Street	Mentone	Patty Street Main Drain	Flash
111	Patty Street	Mentone	Patty Street Main Drain	Flash
112	Patty Street	Mentone	Patty Street Main Drain	Flash
113	Patty Street	Mentone	Patty Street Main Drain	Flash
114A	Patty Street	Mentone	Patty Street Main Drain	Flash
114B	Patty Street	Mentone	Patty Street Main Drain	Flash
114	Patty Street	Mentone	Patty Street Main Drain	Flash
115	Patty Street	Mentone	Patty Street Main Drain	Flash
117	Patty Street	Mentone	Patty Street Main Drain	Flash
119	Patty Street	Mentone	Patty Street Main Drain	Flash
4/122-124	Patty Street	Mentone	Parkers Rd Main Drain	Flash
5/122-124	Patty Street	Mentone	Parkers Rd Main Drain	Flash
6/122-124	Patty Street	Mentone	Parkers Rd Main Drain	Flash
3/1	Peter Avenue	Parkdale	Parkers Rd Main Drain	Flash
4/1	Peter Avenue	Parkdale	Parkers Rd Main Drain	Flash
2	Peter Avenue	Parkdale	Parkers Rd Main Drain	Flash
2	Phillip Street	Mentone	Patty Street Main Drain	Flash
4	Phillip Street	Mentone	Patty Street Main Drain	Flash
6	Phillip Street	Mentone	Patty Street Main Drain	Flash
1	Potts Street	Parkdale	Parkers Rd Main Drain	Flash
1/3	Potts Street	Parkdale	Parkers Rd Main Drain	Flash
1/5	Potts Street	Parkdale	Parkers Rd Main Drain	Flash
15	Queen Street	Parkdale	Parkers Rd Main Drain	Flash
17	Queen Street	Parkdale	Parkers Rd Main Drain	Flash
18	Queen Street	Parkdale	Parkers Rd Main Drain	Flash
30	Queen Street	Parkdale	Parkers Rd Main Drain	Flash
2	Rupert Street	Parkdale	Parkers Rd Main Drain	Flash

Properties at	risk from Flooding during a 1% Al	EP event		
Resident	tial Commercial	Industrial	Rural Publi	c Use
Street No. at Risk	Street	Suburb	Along Melbourne Water Watercourse	Flood Risk Type
6	Rupert Street	Parkdale	Parkers Rd Main Drain	Flash
18	Second Street	Parkdale	Parkers Rd Main Drain	Flash
20	Second Street	Parkdale	Parkers Rd Main Drain	Flash
20A	Second Street	Parkdale	Parkers Rd Main Drain	Flash
22	Seventh Street	Parkdale	Parkers Rd Main Drain	Flash
23	Seventh Street	Parkdale	Parkers Rd Main Drain	Flash
23A	Seventh Street	Parkdale	Parkers Rd Main Drain	Flash
24	Seventh Street	Parkdale	Parkers Rd Main Drain	Flash
24A	Seventh Street	Parkdale	Parkers Rd Main Drain	Flash
25	Seventh Street	Parkdale	Parkers Rd Main Drain	Flash
1	Shearman Crescent	Mentone	Patty Street Main Drain	Flash
3	Shearman Crescent	Mentone	Patty Street Main Drain	Flash
5	Shearman Crescent	Mentone	Patty Street Main Drain	Flash
7	Shearman Crescent	Mentone	Patty Street Main Drain	Flash
9	Shipston Road	Cheltenham	Oak Grove Drain	Flash
11	Shipston Road	Cheltenham	Oak Grove Drain	Flash
12	Shipston Road	Cheltenham	Oak Grove Drain	Flash
13	Shipston Road	Cheltenham	Oak Grove Drain	Flash
1/14	Shipston Road	Cheltenham	Oak Grove Drain	Flash
2/14	Shipston Road	Cheltenham	Oak Grove Drain	Flash
16	Shipston Road	Cheltenham	Oak Grove Drain	Flash
18	Shipston Road	Cheltenham	Oak Grove Drain	Flash
28	Sixth Street	Parkdale	Parkers Rd Main Drain	Flash
28A	Sixth Street	Parkdale	Parkers Rd Main Drain	Flash
29	Sixth Street	Parkdale	Parkers Rd Main Drain	Flash
30	Sixth Street	Parkdale	Parkers Rd Main Drain	Flash
30A	Sixth Street	Parkdale	Parkers Rd Main Drain	Flash
1/2-4	Spencer Street	Mentone	Patty Street Main Drain	Flash
2/2-4	Spencer Street	Mentone	Patty Street Main Drain	Flash
3/2-4	Spencer Street	Mentone	Patty Street Main Drain	Flash
4/2-4	Spencer Street	Mentone	Patty Street Main Drain	Flash
5/2-4	Spencer Street	Mentone	Patty Street Main Drain	Flash
6/2-4	Spencer Street	Mentone	Patty Street Main Drain	Flash
1/3-5	Spencer Street	Mentone	Patty Street Main Drain	Flash
2/3-5	Spencer Street	Mentone	Patty Street Main Drain	Flash
3/3-5	Spencer Street	Mentone	Patty Street Main Drain	Flash

Properties at	risk from Flooding during a 1% A	EP event		
Resident	tial Commercial	Industrial	Rural Public	c Use
Street No. at Risk	Street	Suburb	Along Melbourne Water Watercourse	Flood Risk Type
4/3-5	Spencer Street	Mentone	Patty Street Main Drain	Flash
5/3-5	Spencer Street	Mentone	Patty Street Main Drain	Flash
6/3-5	Spencer Street	Mentone	Patty Street Main Drain	Flash
10/3-5	Spencer Street	Mentone	Patty Street Main Drain	Flash
11/3-5	Spencer Street	Mentone	Patty Street Main Drain	Flash
1/6	Spencer Street	Mentone	Patty Street Main Drain	Flash
2/6	Spencer Street	Mentone	Patty Street Main Drain	Flash
8	Spencer Street	Mentone	Patty Street Main Drain	Flash
7	Station Road	Cheltenham	Parkers Rd Main Drain	Flash
32	Station Road	Cheltenham	Parkers Rd Main Drain	Flash
34	Station Road	Cheltenham	Parkers Rd Main Drain	Flash
36-42	Station Road	Cheltenham	Parkers Rd Main Drain	Flash
43	Station Road	Cheltenham	Parkers Rd Main Drain	Flash
44	Station Road	Cheltenham	Parkers Rd Main Drain	Flash
46	Station Road	Cheltenham	Parkers Rd Main Drain	Flash
48	Station Road	Cheltenham	Parkers Rd Main Drain	Flash
1/15	Stewart Avenue	Parkdale	Parkers Rd Main Drain	Flash
2/15	Stewart Avenue	Parkdale	Parkers Rd Main Drain	Flash
16	Stewart Avenue	Parkdale	Parkers Rd Main Drain	Flash
17	Stewart Avenue	Parkdale	Parkers Rd Main Drain	Flash
18	Stewart Avenue	Parkdale	Parkers Rd Main Drain	Flash
19	Stewart Avenue	Parkdale	Parkers Rd Main Drain	Flash
20	Stewart Avenue	Parkdale	Parkers Rd Main Drain	Flash
21	Stewart Avenue	Parkdale	Parkers Rd Main Drain	Flash
22	Stewart Avenue	Parkdale	Parkers Rd Main Drain	Flash
23	Stewart Avenue	Parkdale	Parkers Rd Main Drain	Flash
24	Stewart Avenue	Parkdale	Parkers Rd Main Drain	Flash
26	Stewart Avenue	Parkdale	Parkers Rd Main Drain	Flash
28	Stewart Avenue	Parkdale	Parkers Rd Main Drain	Flash
1/30	Stewart Avenue	Parkdale	Parkers Rd Main Drain	Flash
2/30	Stewart Avenue	Parkdale	Parkers Rd Main Drain	Flash
32	Stewart Avenue	Parkdale	Parkers Rd Main Drain	Flash
1/21	Swanston Street	Mentone	Patty Street Main Drain	Flash
23	Swanston Street	Mentone	Patty Street Main Drain	Flash
25	Swanston Street	Mentone	Patty Street Main Drain	Flash
25A	Swanston Street	Mentone	Patty Street Main Drain	Flash

Properties at risk from Flooding during a 1% AEP event				
Residen	tial Commercial	Industrial	Rural Publi	c Use
Street No. at Risk	Street	Suburb	Along Melbourne Water Watercourse	Flood Risk Type
27	Swanston Street	Mentone	Patty Street Main Drain	Flash
29	Swanston Street	Mentone	Patty Street Main Drain	Flash
31-35	Swanston Street	Mentone	Patty Street Main Drain	Flash
39	Swanston Street	Mentone	Patty Street Main Drain	Flash
4	Tenham Grove	Cheltenham	Oak Grove Drain	Flash
6B	Tenham Grove	Cheltenham	Oak Grove Drain	Flash
6A	Tenham Grove	Cheltenham	Oak Grove Drain	Flash
8	Tenham Grove	Cheltenham	Oak Grove Drain	Flash
9	Tenham Grove	Cheltenham	Oak Grove Drain	Flash
1/10	Tenham Grove	Cheltenham	Oak Grove Drain	Flash
2/10	Tenham Grove	Cheltenham	Oak Grove Drain	Flash
11	Tenham Grove	Cheltenham	Oak Grove Drain	Flash
13	Tenham Grove	Cheltenham	Oak Grove Drain	Flash
15	Tenham Grove	Cheltenham	Oak Grove Drain	Flash
17	Tenham Grove	Cheltenham	Oak Grove Drain	Flash
11	Third Street	Parkdale	Parkers Rd Main Drain	Flash
11A	Third Street	Parkdale	Parkers Rd Main Drain	Flash
13	Third Street	Parkdale	Parkers Rd Main Drain	Flash
15B	Third Street	Parkdale	Parkers Rd Main Drain	Flash
26	Third Street	Parkdale	Parkers Rd Main Drain	Flash
28	Third Street	Parkdale	Parkers Rd Main Drain	Flash
32	Third Street	Parkdale	Parkers Rd Main Drain	Flash
34	Third Street	Parkdale	Parkers Rd Main Drain	Flash
36A	Third Street	Parkdale	Parkers Rd Main Drain	Flash
36B	Third Street	Parkdale	Parkers Rd Main Drain	Flash
38	Third Street	Parkdale	Parkers Rd Main Drain	Flash
40	Third Street	Parkdale	Parkers Rd Main Drain	Flash
42	Third Street	Parkdale	Parkers Rd Main Drain	Flash
2	Thomas Court	Parkdale	Parkers Rd Main Drain	Flash
3	Thomas Court	Parkdale	Parkers Rd Main Drain	Flash
4	Thomas Court	Parkdale	Parkers Rd Main Drain	Flash
5	Thomas Court	Parkdale	Parkers Rd Main Drain	Flash
6	Thomas Court	Parkdale	Parkers Rd Main Drain	Flash
7	Thomas Court	Parkdale	Parkers Rd Main Drain	Flash
6/8	Thomas Court	Parkdale	Parkers Rd Main Drain	Flash
23	Tuck Street	Cheltenham	Parkers Rd Main Drain	Flash

Residen	tial	Commercial	Industrial	Rural	Publi	c Use
Street No. at Risk		Street	Suburb	Along Melbo Waterco		Floor Risk Type
81	Warriga	l Road	Mentone	Parkers Rd Ma	in Drain	Flash
110A	Warriga	l Road	Parkdale	Parkers Rd Ma	in Drain	Flash
110	Warriga	l Road	Parkdale	Parkers Rd Ma	in Drain	Flasi
1/112	Warriga	l Road	Parkdale	Parkers Rd Ma	in Drain	Flash
2/112	Warriga	l Road	Parkdale	Parkers Rd Ma	in Drain	Flasi
3/112	Warriga	l Road	Parkdale	Parkers Rd Ma	in Drain	Flasi
4/112	Warriga	l Road	Parkdale	Parkers Rd Ma	in Drain	Flasi
1/3	White S	treet	Parkdale	Parkers Rd Ma	in Drain	Flasi
5	White S	treet	Parkdale	Parkers Rd Ma	in Drain	Flasi
7	Williams	Street	Mentone	Parkers Rd Ma	in Drain	Flasi
9	Williams	Street	Mentone	Parkers Rd Ma	in Drain	Flas
10A	Williams	Street	Mentone	Parkers Rd Ma	in Drain	Flas
10B	Williams	Street	Mentone	Parkers Rd Ma	in Drain	Flas
11	Williams	Street	Mentone	Parkers Rd Ma	in Drain	Flasi
14	Williams	Street	Mentone	Parkers Rd Ma	in Drain	Flasi
16	Williams	Street	Mentone	Parkers Rd Ma	in Drain	Flasi
18	Williams	Street	Mentone	Parkers Rd Ma	in Drain	Flasi
1/20	Williams	Street	Mentone	Parkers Rd Ma	in Drain	Flasi
2/20	Williams	Street	Mentone	Parkers Rd Ma	in Drain	Flasi
22	Williams	Street	Mentone	Parkers Rd Ma	in Drain	Flasi
22A	Williams	Street	Mentone	Parkers Rd Ma	in Drain	Flasi
24	Williams	Street	Mentone	Parkers Rd Ma	in Drain	Flasi

Table C3.2 - Properties at risk of flooding along the Parkers Road Main Drain catchment in the City of Kingston

ISOLATION

No major isolation risks exist for areas in Mentone, Parkdale & Mordialloc around the Parkers Road Main Drain during a 1% AEP (100yr ARI) event. Some localised short-duration isolation may occur due to flash flooding.

ESSENTIAL INFRASTRUCTURE

During an event, see the Public Transport Victoria's Website for details on delays or alterations to services. http://ptv.vic.gov.au/live-travel-updates/. A map of Public Transport routes within Kingston is available via the website at: https://static.ptv.vic.gov.au/siteassets/Maps/Localities/PDFs/23 Kingston LAM.pdf

Apart from the roads outlined below, all other essential infrastructure and services areas in Mentone, Parkdale & Mordialloc around the Parkers Road Main Drain are expected to remain unaffected by flooding during a 1% AEP (100yr ARI) event.

ROAD CLOSURES

The following roads are subject to closure during flooding in Mentone & Parkdale around the Parkers Road Main Drain. Check the VicRoads website for more details: http://alerts.vicroads.vic.gov.au/

VicRoads Roads affected in a 1% AEP event Beach Road, Mordialloc at Owen Street and Centre Way Nepean Highway, Mordialloc at Railway Underpass

Table C3.3 – VicRoads Possible Road Closures during a flooding event

Kingston City Council Roa	Kingston City Council Roads affected in a 1% AEP event			
CHELTENHAM	MENTONE	PARKDALE	Stewart Avenue	
Harpley Street	Childers Street	Bethell Avenue	Third Street	
Page Street	Collins Street	Eighth Street	Thomas Court	
Park Road	Franklin Street	Fourth Street		
	Patty Street	Ilma Court		
	Phillip Street	Seventh Street		

Table C3.4 - Kingston City Council Possible Road Closures during a flooding event

FLOOD MITIGATION

PUMPING STATIONS

Kingston City Council Pumping Station	Suburb	No. of Pumps	Capacity
Nepean Highway	Mordialloc	1	200L/s

Table C3.5 – Kingston City Pumping Stations along the Parkers Road Main Drain

No formal Retarding Basins or Levees exist in Mentone, Parkdale & Mordialloc around the Parkers Road Main Drain.

COMMAND, CONTROL & COORDINATION

VICSES will assume overall control of the response to flood incidents. Other agencies will be requested to support operations as detailed in this Plan. Control and coordination of a flood incident shall be carried out at the lowest effective level and in accordance with the State Emergency Response Plan (EMMV Part 3). During significant events, VICSES will conduct incident management using multi-agency resources.

FLOOD IMPACTS & REQUIRED ACTIONS

The table below is a breakdown of the number of properties flooded in a 1% AEP (100yr ARI) event. Refer to the following intelligence card/s for Mentone/Parkdale for more details.

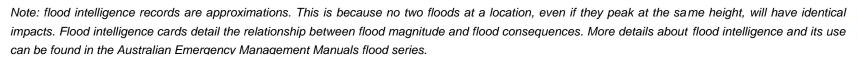
Land Use Flooded in a 1% AEP Event	Total
Residential	577
Commercial	48
Industrial	0
Public Land	0
Rural	0
Total	625

Table C3.6 – Breakdown of likely land use flooded in the

Parkers Road Main Drain Catchment in Kingston during a 1% AEP event

FLOOD INTELLIGENCE CARD - PARKERS ROAD MAIN DRAIN, MENTONE/PARKDALE (UNGAUGED)

Version 3 - September 2017





This Flood Intelligence Card publication is presented by the Victoria State Emergency Service for the purpose of disseminating emergency management information. The contents of the information have not been independently verified by the Victoria State Emergency Service. No liability is accepted for any damage, loss or injury caused by errors or omissions in this information or for any action taken by any person in reliance upon it.

CLOSEST RAIN GAUGE	Sandringham
LOCATION	South East Water's Service Reservoir within the Bayside Waste & Recycling Centre, Talinga Road, Cheltenham
MELWAY REF:	86 D1

GAUGE NUMBER	586184
GAUGE TYPE	Rain
TELEMETRIC/MANUAL	Telemetric

Design Rainfall Depths (mm) – Indication of Possible Flooding	Annual Exceedance Probability (% AEP)	Consequence / Impact	Operational Considerations
		Properties at Flood Risk (Properties likely at risk before this Level)	
22mm in 10 mins;	1% AEP (100 year ARI)	625 Properties in Total	
36mm in 30 mins;		Ashmore Ave Main Drain	
47mm in 1 hour;		2 Bay Street, Mordialloc	
59mm in 2 hours;		• 182, 1/182, 2/182, 192, 192A, 1/193, 2/193, 194, 194A, 195, 1/196, 200, 200A, Units	
82mm in 6 hours; or		1-4/201-202, 203, Units 2-4/204-205, 206, 207-208, 209, 210 & 2/11 Beach Road, Parkdale	
101mm in 12 hours		Oak Grove Drain	
Note: rainfall depths are a very rough method of estimating flood events and have been used due to the ungagged nature of the catchment. This should be used as a guide only.		 85, 87, 89, 91, 96, 98A, 98B & 100 Devon Street, Cheltenham 5, 7 & 9 Egerton Avenue, Cheltenham 17, 18, 19B, 19A, 20, 21, 22, 23A, 23B, 24, 25 & 26 Elliott Street, Cheltenham 10, 1/12, 2/12, 3/12, 14, 16, 1/29, 31 & 33 Follett Road, Cheltenham 1/2, 2/2, 1/4, 2/4, 6, 8, 9, 2/10, 11, 12, 1/13, 2/13, 14, 15A, 15B, 16, 17, 18, 19, 20, 21, 23 & 25 Harpley Street, Cheltenham 1C, 1B, 3, 5A, 5B, 7 & 9 Johnston Street, Mentone 8 Mena Avenue, Cheltenham 14, 16, 18 & 20 Moonda Grove, Cheltenham 	

Design Rainfall Depths (mm) – Indication of Possible Flooding	Annual Exceedance Probability (% AEP)	Consequence / Impact	Operational Considerations
T ossible i loculing		 29, 61A & 61B Nepean Highway, Mentone 1, 2, 3, 5B, 5A & 7A Norland Street, Cheltenham 43, 1/45, 2/45 & 47 Oak Avenue, Cheltenham 9, 11, 12, 13, 1/14, 2/14, 16 & 18 Shipston Road, Cheltenham 4, 6B, 6A, 8, 9, 1/10, 2/10, 11, 13, 15 & 17 Tenham Grove, Cheltenham Parkers Rd Main Drain 10-12, 11-13, 14, 16, 17, 18-20, 19, 21, 22, 23, 24, 36-38, 40, 42, 44, Units 1-3/46 & Units 2-3/50 Balcombe Road, Mentone 15, 16, 17, 18, 19, 20, 21, 22, 23 & 24 Bethell Avenue, Parkdale 1, 3, 7, 9, 16 & 18 Blanche Avenue, Parkdale 33, 35, 37, 1/38, 2/38, 3/38, 4/38, 5/38, 6/38, 7/38, 8/38 & Units 1-4/40 Booker Street, Cheltenham 2/30 Charles Street, Cheltenham 25, 27A, 27B, 1/29-31, 2/29-31, 3/29-31, 4/29-31, 5/29-31 & 106/35 Childers Street, Mentone 117, 119, 2/121, 3/121, 123, 125, 127, 129, 1/130, 2/130, 3/130, 131, 132, 133, 1/134, 3/134, 135, 1/136, 2/136, 1/138, 2/140, 1/142, 2/142 & 9/144 Collins Street, Mentone 3/257, 259C, 4/261, 5/261 & 6/261 Como Parade, Parkdale 1/38 Eden Street, Cheltenham 16, 1/18, 2/16, 3/16, 17, 18, 19, 20, 21, 22 & 24 & 26 Eighth Street, Parkdale 15, 1/16, 2/16, 3/16, 17, 18, 19, 20, 21, 22 & 24 & 26 Eighth Street, Parkdale 10, 17A & 19 Elman Road, Cheltenham 19 & 21 Eveline Avenue, Parkdale 30, 30A, 32, 33, 34, 35 & 37 Fifth Street, Parkdale 23, 24, 25, 26, 27, 28, 29, 30, 31A, 31B, 32, 33, 34, 35, 36, 37, 39 & 41-43 Fourth Street, Parkdale 1, 3, 5, 7, 9, 11 & 13 Holmby Road, Cheltenham 1, 2, 4, 5A, 5B, 6 & 7 Ilma Court, Parkdale 3, 1/4, 2/4 & 1/5 Isabella Street, Parkdale 4, 79, 3/9, 4/9, 10, 11 & 12 Laburnum Street, Parkdale 66-70, 78, 80, 2/82, 84, 86, 88, 92, 94, 2/96, 98, 100, 102, 104, 106, 108, 110, 112 & 114, Nepean Highway, Mentone 5/410, 6/410, 430, 9/432, Units 1-8/436, Units 1-14/438-440, 442, 444, 446 & 448 Nepean Highway, Parkdale 	
		• 1228, 1234, 1236, 1238, 2/1242A, 1244, 6/1248, 1250, 3/1252, 1254, 1256, 1258, 1260, 1262, 1264, Units 1-4/1268, 1/1270, 2/1270, 1272, 1274, 1276, 1278, 1/1280,	

Design Rainfall Depths (mm) – Indication of Possible Flooding	Annual Exceedance Probability (% AEP)	Consequence / Impact	Operational Considerations
Possible Flooding		1282, 1284, 1/1296, 1/1298, 1/1308, 2/1308, 1310, 1312, 1312A, 1312B, 1314, 1316, 1318 & 1320 Nepean Highway, Cheltenham 3 Page Street, Cheltenham 122B, 124, 1/132, 2/132, 134, 3/136, 153, 155, 157, 159, 161, 163, 165, 167 & 169 Parkers Road, Parkdale 4/122-124, 5/122-124 & 6/122-124 Patty Street, Mentone 3/1, 4/1 & 2 Peter Avenue, Parkdale 1, 1/3 & 1/5 Potts Street, Parkdale 2 & 6 Rupert Street, Parkdale 18, 20 & 20A Second Street, Parkdale 2 & 6 Rupert Street, Parkdale 2 & 2, 23, 23A, 24, 24A & 25 Seventh Street, Parkdale 2 & 28, 28A, 29, 30 & 30A Sixth Street, Parkdale 2 & 28, 28A, 29, 30 & 30A Sixth Street, Parkdale 11, 174, 2/15, 16, 17, 18, 19, 20, 21, 22, 23, 24, 26, 28, 1/30, 2/30 & 32 Stewart Avenue, Parkdale 11, 11A, 13, 15B, 26, 28, 32, 34, 36A, 36B, 38, 40 & 42 Third Street, Parkdale 2 3 Tuck Street, Cheltenham 110A, 110, 1/112, 2/112, 3/112 & 4/112 Warrigal Road, Parkdale 1/3 & 5 White Street, Parkdale 7, 9, 10A, 10B, 11, 14, 16, 18, 1/20, 2/20, 22, 22A & 24 Williams Street, Mentone Patty Street Main Drain Units 1-6/26 & 28 Bourke Street, Mentone 18, 20 & 33 Elizabeth Street, Mentone 18, 20 & 33 Elizabeth Street, Mentone 17, 2/1, 2, 3, 3A, 4B, 4A, 5, 5A, 6, 7, 8 & 10 Franklin Street, Mentone 1/1, 2/1, 2, 3, 3A, 4B, 4A, 5, 5A, 6, 7, 8 & 10 Franklin Street, Mentone 1/1, 2/1, 2, 3, 3A, 4B, 4A, 5, 5A, 6, 7, 8 & 10 Franklin Street, Mentone 1/1, 2/1, 2, 3, 3A, 4B, 4A, 5, 5A, 6, 7, 8 & 10 Franklin Street, Mentone 1/1, 2/1, 2, 3, 3A, 4B, 4A, 5, 5A, 6, 7, 8 & 10 Franklin Street, Mentone 1/1, 2/1, 2, 3, 3A, 4B, 4A, 5, 5A, 6, 7, 8 & 10 Franklin Street, Mentone 1/1, 2/1, 2, 3, 3A, 4B, 4A, 5, 5A, 6, 7, 8 & 10 Franklin Street, Mentone 1/20, 2/20, 1/22, 2/22, 3/22, 23, 1/24, 2/24, 1/26, 32, 34, 36, 38, 42, 44, 1/46-48, 7/46-48, 8	
		• 1/21, 23, 25, 25A, 27, 29, 31-35 & 39 Swanston Street, Mentone Water Over Road	

Design Rainfall Depths (mm) – Indication of Possible Flooding	Annual Exceedance Probability (% AEP)	Consequence / Impact	Operational Considerations
		Park Road, Cheltenham near Nepean Highway	
		Page Street, Cheltenham	
		Harpley Street, Cheltenham	
		Patty Street, Mentone west of railway line	
		Phillip Street, Mentone	
		Franklin Street, Mentone	
		Collins Street, Mentone	
		Childers Street, Mentone	
		Third Street, Parkdale	
		Fourth Street, Parkdale	
		Seventh Street, Parkdale	
		Eighth Street, Parkdale	
		Bethell Avenue, Parkdale	
		Stewart Avenue, Parkdale	
		Ilma Court, Parkdale	
		Thomas Court, Parkdale	
		Nepean Highway, Mordialloc at Railway Underpass	
		Beach Road, Mordialloc at Owen Street and Centre Way	

Table C3.7 – Breakdown of possible consequences at various rainfall intensities around the Parkers Road Main Drain with operational considerations

APPENDIX C4 – MORDIALLOC SETTLEMENT DRAIN FLOOD EMERGENCY PLAN

OVERVIEW OF FLOODING CONSEQUENCES

The Mordialloc Settlement Drain is a large stormwater drainage system, with a relatively large catchment area stretching from Clayton in the City of Monash to the north to the join with Mordialloc Creek in Mordialloc to the south. The Drainage system comprises of the Clayton, Clayton South, Clarinda, Carrol Road & Bourke Road Drains.

The Clayton Retarding Basin is located in Clayton South, designed to reduce the flooding impacts in the area. Recently redesigned and completed in May 2013, it is now expected to protect to the 1% AEP flood level.

The area comprises of mixed residential, industrial and green wedge zones. Key Infrastructure in the area and at risk is the Moorabbin Airport and a number of major roads including Boundary Road, Centre Road, Clayton Road, Heatherton Road, Lower Dandenong Road & Old Dandenong Road.

WARNING TIMES

Whilst there are hydrographic/telemetry stations (river gauges) within the municipality, Melbourne Water does not provide any flood warning service at this point, due to the generally short warning times available.

Hydrographic Monitoring Station	Station No.	Location	Stream Level & Flow Gauge	Rain Gauge	Tide Gauge	Melway Reference
Braeside	586095	Southern end of Braeside Park, 300m from Governor Road, Braeside		✓		93 F1
Clayton South Drain at Clayton R/Basin	228603A	80m past the end of Merlyn Avenue in the Clayton Retarding Basin, Clayton South	✓	✓		79 B5
Dunlops Road Drain at Braeside	228358A	East bank of the channel, north side of the Citrus Street Bridge, Braeside	✓			88 A8

Table C4.1 – Hydrographic Monitoring Stations within the Mordialloc Settlement Drain catchment

These Gauges may provide some warning of expected flooding. See the Melbourne Water website for more information on these gauges: http://www.melbournewater.com.au/waterdata/rainfallandriverleveldata/Pages/Rainfall-and-river-level-new.aspx. It is advised that residents monitor the Bureau of Meteorology's website http://www.bom.gov.au/ and the VicEmergency website https://emergency.vic.gov.au/ or VicSES website https://www.ses.vic.gov.au/ for any thunderstorm, flood or severe weather warnings present for their area.

AREAS OF FLOOD RISK

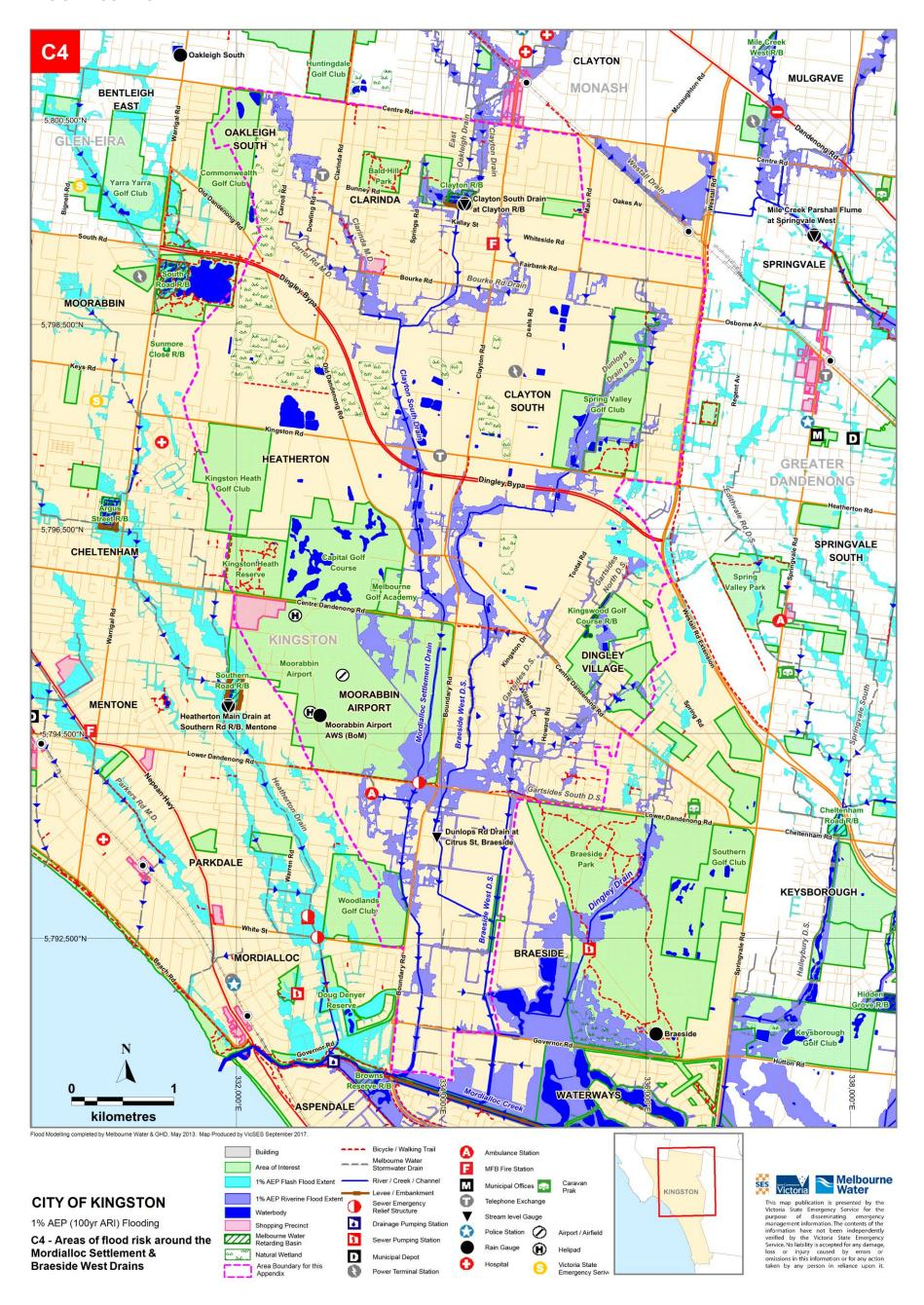


Figure C4 – Areas of flood risk around the Mordialloc Settlement Drain in the City of Kingston

PROPERTIES AT FLOOD RISK

Properties listed in the table below are at risk from flooding over 300mm depth within the current SBO and LSIO overlays. As more intelligence becomes available, this list may change. This table has been populated based on modelling work as part of the Mordialloc Settlement Drain (Melbourne Water and GHD, May 2013) flood mapping and risk assessment programs.

This Property Flood Risk Table is presented by the Victoria State Emergency Service for the purpose of disseminating emergency management information. The contents of the information have not been independently verified by the Victoria State Emergency Service. No liability is accepted for any damage, loss or injury caused by errors or omissions in this information or for any action taken by any person in reliance upon it.

Properties at risk from Flooding over 300mm depth during a 1% AEP event				
Residentia	Commercial	Industrial	Rural	Public Use
Street No. at Risk	Street	Suburb	Along Melbourne Water Watercourse	Flood Risk Type
4	Bond Street	Mordialloc	Mordialloc Settlement Drain	Riverine
174	Boundary Road	Braeside	Mordialloc Settlement Drain	Riverine
221-223	Boundary Road	Mordialloc	Mordialloc Settlement Drain	Riverine
267-269	Boundary Road	Mordialloc	Mordialloc Settlement Drain	Riverine
3/271	Boundary Road	Mordialloc	Mordialloc Settlement Drain	Riverine
1/272-280	Boundary Road	Braeside	Braeside West Drain	Riverine
2/272-280	Boundary Road	Braeside	Braeside West Drain	Riverine
282-284	Boundary Road	Braeside	Braeside West Drain	Riverine
1-2/286-290	Boundary Road	Braeside	Braeside West Drain	Riverine
2/292	Boundary Road	Dingley Village	Braeside West Drain	Flash
3/292	Boundary Road	Dingley Village	Braeside West Drain	Flash
4/292	Boundary Road	Dingley Village	Braeside West Drain	Flash
1/294-296	Boundary Road	Dingley Village	Braeside West Drain	Flash
4/309	Boundary Road	Mordialloc	Mordialloc Settlement Drain	Riverine
5/309	Boundary Road	Mordialloc	Mordialloc Settlement Drain	Riverine
6/309	Boundary Road	Mordialloc	Mordialloc Settlement Drain	Riverine
7/309	Boundary Road	Mordialloc	Mordialloc Settlement Drain	Riverine
3/311	Boundary Road	Mordialloc	Mordialloc Settlement Drain	Riverine
4/311	Boundary Road	Mordialloc	Mordialloc Settlement Drain	Riverine
5/311	Boundary Road	Mordialloc	Mordialloc Settlement Drain	Riverine
313	Boundary Road	Mordialloc	Mordialloc Settlement Drain	Riverine
409-429	Boundary Road	Heatherton	Clayton South Drain	Riverine
431	Boundary Road	Heatherton	Clayton South Drain	Riverine
2	Camdale Street	Clarinda	Bourke Rd Drain	Flash
4	Camdale Street	Clarinda	Bourke Rd Drain	Flash
5	Camdale Street	Clarinda	Bourke Rd Drain	Flash
6	Camdale Street	Clarinda	Bourke Rd Drain	Flash
7	Camdale Street	Clarinda	Bourke Rd Drain	Flash
1/4A	Campbell Grove	Dingley Village	Gartsides Drain	Flash
2/4A	Campbell Grove	Dingley Village	Gartsides Drain	Flash
3/4A	Campbell Grove	Dingley Village	Gartsides Drain	Flash
4/4A	Campbell Grove	Dingley Village	Gartsides Drain	Flash
5/4A	Campbell Grove	Dingley Village	Gartsides Drain	Flash
6/4A	Campbell Grove	Dingley Village	Gartsides Drain	Flash
7/4A	Campbell Grove	Dingley Village	Gartsides Drain	Flash

Properties at risk from Flooding over 300mm depth during a 1% AEP event				
Residentia	al Commercial	Industrial	Rural	Public Use
Street No. at Risk	Street	Suburb	Along Melbourne Water Watercourse	Flood Risl Type
8/4A	Campbell Grove	Dingley Village	Gartsides Drain	Flash
9/4A	Campbell Grove	Dingley Village	Gartsides Drain	Flash
6	Campbell Grove	Dingley Village	Gartsides Drain	Flash
7	Campbell Grove	Dingley Village	Gartsides Drain	Flash
8	Campbell Grove	Dingley Village	Gartsides Drain	Flash
9	Campbell Grove	Dingley Village	Gartsides Drain	Flash
11	Campbell Grove	Dingley Village	Gartsides Drain	Flash
8	Casco Place	Dingley Village	Gartsides South Drain	Flash
1290-1294	Centre Road	Clayton South	Clayton Drain	Flash
1296	Centre Road	Clayton South	Clayton Drain	Flash
1298	Centre Road	Clayton South	Clayton Drain	Flash
1300	Centre Road	Clayton South	Clayton Drain	Flash
1302	Centre Road	Clayton South	Clayton Drain	Flash
1304	Centre Road	Clayton South	Clayton Drain	Flash
1306	Centre Road	Clayton South	Clayton Drain	Flash
1308	Centre Road	Clayton South	Clayton Drain	Flash
1/1310	Centre Road	Clayton South	Clayton Drain	Flash
2/1310	Centre Road	Clayton South	Clayton Drain	Flash
3/1310	Centre Road	Clayton South	Clayton Drain	Flash
1312	Centre Road	Clayton South	Clayton Drain	Flash
1/260	Centre Dandenong Road	Dingley Village	Braeside West Drain	Flash
455	Centre Dandenong Road	Heatherton	Clayton South Drain	Riverine
465	Centre Dandenong Road	Heatherton	Clayton South Drain	Riverine
5	Century Drive	Braeside	Mordialloc Settlement Drain	Riverine
6	Century Drive	Braeside	Mordialloc Settlement Drain	Riverine
7	Century Drive	Braeside	Mordialloc Settlement Drain	Riverine
8	Century Drive	Braeside	Mordialloc Settlement Drain	Riverine
9	Century Drive	Braeside	Mordialloc Settlement Drain	Riverine
10	Century Drive	Braeside	Mordialloc Settlement Drain	Riverine
11	Century Drive	Braeside	Mordialloc Settlement Drain	Riverine
12	Century Drive	Braeside	Mordialloc Settlement Drain	Riverine
13	Century Drive	Braeside	Mordialloc Settlement Drain	Riverine
14	Century Drive	Braeside	Mordialloc Settlement Drain	Riverine
16	Century Drive	Braeside	Mordialloc Settlement Drain	Riverine
1/18	Century Drive	Braeside	Mordialloc Settlement Drain	Riverine
2/18	Century Drive	Braeside	Mordialloc Settlement Drain	Riverine
2/464	Clayton Road	Clayton South	Bourke Rd Drain	Flash
536-546	Clayton Road	Clayton South	Bourke Rd Drain	Flash
567	Clayton Road	Clayion South	Bourke Rd Drain	Flash
569		Clarinda		Flash
	Clayton Road		Bourke Rd Drain	
583	Clayton Road	Clarinda	Bourke Rd Drain	Flash
585	Clayton Road	Clarinda	Bourke Rd Drain	Flash
4	Ely Court	Dingley Village	Gartsides Drain	Flash
1	Ferndale Close	Dingley Village	Gartsides Drain	Flash

Properties at risk from Flooding over 300mm depth during a 1% AEP event				
Residentia Street No. at Risk	Commercial Street	Industrial Suburb	Rural Along Melbourne Water Watercourse	Public Use Flood Risk Type
3	Ferndale Close	Dingley Village	Gartsides Drain	Flash
1/2	Fonceca Street	Mordialloc	Mordialloc Settlement Drain	Riverine
2/2	Fonceca Street	Mordialloc	Mordialloc Settlement Drain	Riverine
3/2	Fonceca Street	Mordialloc	Mordialloc Settlement Drain	Riverine
4/2	Fonceca Street	Mordialloc	Mordialloc Settlement Drain	Riverine
1/4	Fonceca Street	Mordialloc	Mordialloc Settlement Drain	Riverine
2/4	Fonceca Street	Mordialloc	Mordialloc Settlement Drain	Riverine
3/4	Fonceca Street	Mordialloc	Mordialloc Settlement Drain	Riverine
51	Frank Avenue	Clayton South	Clayton Drain	Flash
5	Gairs Court	Clayton South	Clayton Drain	Flash
6	Gairs Court	Clayton South	Clayton Drain	Flash
1/8-10	Golfwood Close	Dingley Village	Gartsides North Drain	Flash
2/8-10	Golfwood Close	Dingley Village	Gartsides North Drain	Flash
3/8-10	Golfwood Close	Dingley Village	Gartsides North Drain	Flash
4/8-10	Golfwood Close	Dingley Village	Gartsides North Drain	Flash
5/8-10	Golfwood Close	Dingley Village	Gartsides North Drain	Flash
6/8-10	Golfwood Close	Dingley Village	Gartsides North Drain	Flash
245-247	Governor Road	Braeside	Braeside West Drain	Riverine
131	Howard Road	Dingley Village	Gartsides South Drain	Flash
240	Kingston Road	Clarinda	Clayton South Drain	Riverine
241-271	Kingston Road	Clarinda	Clayton South Drain	Riverine
316-318	Lower Dandenong Road	Mordialloc	Mordialloc Settlement Drain	Riverine
320-322	Lower Dandenong Road	Mordialloc	Mordialloc Settlement Drain	Riverine
330	Lower Dandenong Road	Mordialloc	Mordialloc Settlement Drain	Riverine
332-348	Lower Dandenong Road	Mordialloc	Mordialloc Settlement Drain	Riverine
1/350	Lower Dandenong Road	Mordialloc	Mordialloc Settlement Drain	Riverine
2/350	Lower Dandenong Road	Mordialloc	Mordialloc Settlement Drain	Riverine
3/350	Lower Dandenong Road	Mordialloc	Mordialloc Settlement Drain	Riverine
4/350	Lower Dandenong Road	Mordialloc	Mordialloc Settlement Drain	Riverine
5/350	Lower Dandenong Road	Mordialloc	Mordialloc Settlement Drain	Riverine
6/350	Lower Dandenong Road	Mordialloc	Mordialloc Settlement Drain	Riverine
7/350	Lower Dandenong Road	Mordialloc	Mordialloc Settlement Drain	Riverine
8/350	Lower Dandenong Road	Mordialloc	Mordialloc Settlement Drain	Riverine
9/350	Lower Dandenong Road	Mordialloc	Mordialloc Settlement Drain	Riverine
10/350	Lower Dandenong Road	Mordialloc	Mordialloc Settlement Drain	Riverine
11/350	Lower Dandenong Road	Mordialloc	Mordialloc Settlement Drain	Riverine
1/352	Lower Dandenong Road	Mordialloc	Mordialloc Settlement Drain	Riverine
2/352	Lower Dandenong Road	Mordialloc	Mordialloc Settlement Drain	Riverine
354	Lower Dandenong Road	Mordialloc	Mordialloc Settlement Drain	Riverine
355	Lower Dandenong Road	Dingley Village	Braeside West Drain	Flash
357	Lower Dandenong Road	Dingley Village	Braeside West Drain	Flash
359-367	Lower Dandenong Road	Dingley Village	Braeside West Drain	Flash
369-377	Lower Dandenong Road	Dingley Village	Braeside West Drain	Flash
379-383	Lower Dandenong Road	Dingley Village	Braeside West Drain	Flash

Street No. at Risk	Public Use
437 Lower Dandenong Road Dingley Village Gartsides South Drain 1 Murphy Street Clarinda Bourke Rd Drain 2 Murphy Street Clarinda Bourke Rd Drain 3 Murphy Street Clarinda Bourke Rd Drain 4 Murphy Street Clarinda Bourke Rd Drain 5 Murphy Street Clarinda Bourke Rd Drain 5 Murphy Street Clarinda Bourke Rd Drain 6 Clayton South Clayton Drain Clayton South Clayton Drain Clayton South Clayton Drain Clayton Drain Clayton South Clayton Drain Clayton South Drain Clayton South Drain Clayton South Springs Rd Drain ANA Springs Road Clayton South Springs Rd Drain Clayton South Springs Rd Drain Clayton South Springs Rd Drain Dingley Village Gartsides Drain Timms Crescent Dingley Village Gartsides Drain Torquay Close Dingley Village Gartsides Drain Torquay Close Dingley Village Gartsides Drain Cartsides Drain Gartsides Drain Gartsides Drain Gartsides Drain	Flood Ris Type
1 Murphy Street Clarinda Bourke Rd Drain 2 Murphy Street Clarinda Bourke Rd Drain 3 Murphy Street Clarinda Bourke Rd Drain 4 Murphy Street Clarinda Bourke Rd Drain 5 Murphy Street Clarinda Bourke Rd Drain 1/25 Newport Road Clayton South Clayton Drain 2/25 Newport Road Clayton South Clayton Drain 3/25 Newport Road Clayton South Clayton Drain 2/33 Old Dandenong Road Heatherton Clayton South Drain 2/32 Simon Street Clayton South Springs Rd Drain 43A Springs Road Clayton South Springs Rd Drain 43B Springs Road Clayton South Springs Rd Drain 2/6 Timms Crescent Dingley Village Gartsides Drain 3 Torquay Close Dingley Village Gartsides Drain Clayton South Dingley Village Gartsides Drain Coloridate Dingley Village Gartsides Drain	Flash
2 Murphy Street Clarinda Bourke Rd Drain 3 Murphy Street Clarinda Bourke Rd Drain 4 Murphy Street Clarinda Bourke Rd Drain 5 Murphy Street Clarinda Bourke Rd Drain 5 Murphy Street Clarinda Bourke Rd Drain 1/25 Newport Road Clayton South Clayton Drain 2/25 Newport Road Clayton South Clayton Drain 3/25 Newport Road Clayton South Clayton Drain 2/30 Old Dandenong Road Heatherton Clayton South Drain 2/32 Simon Street Clayton South Springs Rd Drain 43A Springs Road Clayton South Springs Rd Drain 43B Springs Road Clayton South Springs Rd Drain 2/6 Timms Crescent Dingley Village Gartsides Drain 30 Timms Crescent Dingley Village Gartsides Drain 3 Torquay Close Dingley Village Gartsides Drain 5 Torquay Close Dingley Village Gartsides Drain 6 Torquay Close Dingley Village Gartsides Drain	Flash
3 Murphy Street Clarinda Bourke Rd Drain 4 Murphy Street Clarinda Bourke Rd Drain 5 Murphy Street Clarinda Bourke Rd Drain 1/25 Newport Road Clayton South Clayton Drain 2/25 Newport Road Clayton South Clayton Drain 3/25 Newport Road Clayton South Clayton Drain 2/30 Old Dandenong Road Heatherton Clayton South Drain 2/32 Simon Street Clayton South Springs Rd Drain 43A Springs Road Clayton South Springs Rd Drain 43B Springs Road Clayton South Springs Rd Drain 2/6 Timms Crescent Dingley Village Gartsides Drain 30 Timms Crescent Dingley Village Gartsides Drain 3 Torquay Close Dingley Village Gartsides Drain 6 Torquay Close Dingley Village Gartsides Drain	Flash
4 Murphy Street Clarinda Bourke Rd Drain 5 Murphy Street Clarinda Bourke Rd Drain 1/25 Newport Road Clayton South Clayton Drain 2/25 Newport Road Clayton South Clayton Drain 3/25 Newport Road Clayton South Clayton Drain 233 Old Dandenong Road Heatherton Clayton South Drain 2/32 Simon Street Clayton South Springs Rd Drain 43A Springs Road Clayton South Springs Rd Drain 43B Springs Road Clayton South Springs Rd Drain 26 Timms Crescent Dingley Village Gartsides Drain 30 Timms Crescent Dingley Village Gartsides Drain 3 Torquay Close Dingley Village Gartsides Drain 6 Torquay Close Dingley Village Gartsides Drain	Flash
5 Murphy Street Clarinda Bourke Rd Drain 1/25 Newport Road Clayton South Clayton Drain 2/25 Newport Road Clayton South Clayton Drain 3/25 Newport Road Clayton South Clayton Drain 233 Old Dandenong Road Heatherton Clayton South Drain 2/32 Simon Street Clayton South Springs Rd Drain 43A Springs Road Clayton South Springs Rd Drain 43B Springs Road Clayton South Springs Rd Drain 26 Timms Crescent Dingley Village Gartsides Drain 28 Timms Crescent Dingley Village Gartsides Drain 30 Timms Crescent Dingley Village Gartsides Drain 3 Torquay Close Dingley Village Gartsides Drain 6 Torquay Close Dingley Village Gartsides Drain 6 Torquay Close Dingley Village Gartsides Drain	Flash
1/25 Newport Road Clayton South Clayton Drain 2/25 Newport Road Clayton South Clayton Drain 3/25 Newport Road Clayton South Clayton Drain 233 Old Dandenong Road Heatherton Clayton South Drain 2/32 Simon Street Clayton South Springs Rd Drain 43A Springs Road Clayton South Springs Rd Drain 43B Springs Road Clayton South Springs Rd Drain 26 Timms Crescent Dingley Village Gartsides Drain 28 Timms Crescent Dingley Village Gartsides Drain 30 Timms Crescent Dingley Village Gartsides Drain 3 Torquay Close Dingley Village Gartsides Drain 6 Torquay Close Dingley Village Gartsides Drain	Flash
2/25Newport RoadClayton SouthClayton Drain3/25Newport RoadClayton SouthClayton Drain233Old Dandenong RoadHeathertonClayton South Drain2/32Simon StreetClayton SouthSprings Rd Drain43ASprings RoadClayton SouthSprings Rd Drain43BSprings RoadClayton SouthSprings Rd Drain26Timms CrescentDingley VillageGartsides Drain28Timms CrescentDingley VillageGartsides Drain30Timms CrescentDingley VillageGartsides Drain3Torquay CloseDingley VillageGartsides Drain6Torquay CloseDingley VillageGartsides Drain	Flash
3/25 Newport Road Clayton South Clayton Drain 233 Old Dandenong Road Heatherton Clayton South Drain 2/32 Simon Street Clayton South Springs Rd Drain 43A Springs Road Clayton South Springs Rd Drain 43B Springs Road Clayton South Springs Rd Drain 26 Timms Crescent Dingley Village Gartsides Drain 28 Timms Crescent Dingley Village Gartsides Drain 30 Timms Crescent Dingley Village Gartsides Drain 3 Torquay Close Dingley Village Gartsides Drain 6 Torquay Close Dingley Village Gartsides Drain 6 Gartsides Drain	Flash
233 Old Dandenong Road Heatherton Clayton South Drain 2/32 Simon Street Clayton South Springs Rd Drain 43A Springs Road Clayton South Springs Rd Drain 43B Springs Road Clayton South Springs Rd Drain 26 Timms Crescent Dingley Village Gartsides Drain 28 Timms Crescent Dingley Village Gartsides Drain 30 Timms Crescent Dingley Village Gartsides Drain 3 Torquay Close Dingley Village Gartsides Drain 6 Torquay Close Dingley Village Gartsides Drain 6 Gartsides Drain	Flash
2/32Simon StreetClayton SouthSprings Rd Drain43ASprings RoadClayton SouthSprings Rd Drain43BSprings RoadClayton SouthSprings Rd Drain26Timms CrescentDingley VillageGartsides Drain28Timms CrescentDingley VillageGartsides Drain30Timms CrescentDingley VillageGartsides Drain3Torquay CloseDingley VillageGartsides Drain6Torquay CloseDingley VillageGartsides Drain	Flash
43A Springs Road Clayton South Springs Rd Drain 43B Springs Road Clayton South Springs Rd Drain 26 Timms Crescent Dingley Village Gartsides Drain 28 Timms Crescent Dingley Village Gartsides Drain 30 Timms Crescent Dingley Village Gartsides Drain 3 Torquay Close Dingley Village Gartsides Drain 6 Torquay Close Dingley Village Gartsides Drain Cartsides Drain	Riverine
43B Springs Road Clayton South Springs Rd Drain 26 Timms Crescent Dingley Village Gartsides Drain 28 Timms Crescent Dingley Village Gartsides Drain 30 Timms Crescent Dingley Village Gartsides Drain 3 Torquay Close Dingley Village Gartsides Drain 6 Torquay Close Dingley Village Gartsides Drain Control of the Control of t	Flash
26Timms CrescentDingley VillageGartsides Drain28Timms CrescentDingley VillageGartsides Drain30Timms CrescentDingley VillageGartsides Drain3Torquay CloseDingley VillageGartsides Drain6Torquay CloseDingley VillageGartsides Drain6Torquay CloseDingley VillageGartsides Drain	Flash
28 Timms Crescent Dingley Village Gartsides Drain 30 Timms Crescent Dingley Village Gartsides Drain 3 Torquay Close Dingley Village Gartsides Drain 6 Torquay Close Dingley Village Gartsides Drain	Flash
30 Timms Crescent Dingley Village Gartsides Drain 3 Torquay Close Dingley Village Gartsides Drain 6 Torquay Close Dingley Village Gartsides Drain	Flash
3 Torquay Close Dingley Village Gartsides Drain 6 Torquay Close Dingley Village Gartsides Drain	Flash
6 Torquay Close Dingley Village Gartsides Drain	Flash
	Flash
8 Torquay Close Dingley Village Gartsides Drain	Flash
	Flash
2A Walker Street Braeside Mordialloc Settlement Drain	Riverine
2/2 Walker Street Braeside Mordialloc Settlement Drain	Riverine
3/2 Walker Street Braeside Mordialloc Settlement Drain	Riverine

Table C4.2 – Properties at risk of flooding along the Mordialloc Settlement and Braeside West Drain catchments in the City of Kingston

ISOLATION

No major isolation risks exist for areas around the Mordialloc Settlement Drain and Braeside West Drain in Oakleigh South, Clarinda, Clayton South, Heatherton, Dingley Village, Moorabbin Airport, Mordialloc & Braeside during a 1% AEP (100yr ARI) event. Some localised short-duration isolation may occur due to flash flooding.

ESSENTIAL INFRASTRUCTURE

- Moorabbin Airport possibly impacted with flooding to southern end of runways L31 & R31 during a 2% AEP (50yr ARI) event.
- A Sewer Emergency Relief Point on Lower Dandenong Road at Moorabbin Airport is located along Mordialloc Settlement Drain and may be submersed within floodwaters during a 5% AEP (20yr ARI) event.
- Access may be restricted to Mordialloc Ambulance Station on Sibthorpe Street, Mordialloc during a 2% AEP (50yr ARI) event.

During an event, see the Public Transport Victoria's Website for details on delays or alterations to services. http://ptv.vic.gov.au/live-travel-updates/. A map of Public Transport routes within Kingston

is available via the website at: https://static.ptv.vic.gov.au/siteassets/Maps/Localities/PDFs/23_Kingston_LAM.pdf

Apart from the roads outlined below, all other essential infrastructure and services areas around the Mordialloc Settlement Drain and Braeside West Drain are expected to remain unaffected by flooding during a 1% AEP (100yr ARI) event.

City Of Kingston Flood Emergency Plan – A Sub-Plan of the MEMP Version September 2017

ROAD CLOSURES

The following roads are subject to closure during flooding around the Mordialloc Settlement Drain in Oakleigh South, Clarinda, Clayton South, Heatherton, Dingley Village, Moorabbin Airport, Mordialloc & Braeside. Check the VicRoads website for more details: http://alerts.vicroads.vic.gov.au/

Vic	Roads Roads affected in a 1% AEP event
•	Boundary Road, Clarinda between Old Dandenong Road and Centre Dandenong Road
•	Boundary Road, Mordialloc between Mills Road and Walker Road
•	Centre Road, Clayton South between Knight Street & Frank Avenue
•	Clayton Road, Clayton South at Kallay Street
•	Heatherton Road, Clayton South at Spring Valley Golf Club
•	Lower Dandenong Road, Braeside east of Boundary Road
•	Lower Dandenong Road, Mordialloc west of Boundary Road
•	Old Dandenong Road, Clarinda at Capital Golf Course west of Boundary Road
	Old Dandenong Road, Dingley Village east of Boundary Road

Table C4.3 – VicRoads Possible Road Closures during a flooding event

Kingston City Council Ro	ads affected in a 1% AEP even	t	
BRAESIDE	Hendon Court	McMillan Street	Torquay Close
Darling Road	Mack Crescent	Miranda Close	Village Drive
Industrial Drive	Mia Street	Murchison Crescent	Von Nida Court
Malcolm Road	Murphy Street	Osborne Avenue	Wendon Court
Tarnard Drive	Peace Road	Whiteside Road	Woodland Court
Woodlands Drive	Rosella Avenue	DINGLEY VILLAGE	Wyndarra Crescent
CLARINDA	Schneider Crescent	Campbell Grove	MORDIALLOC
Allwen Court	Springs Road	Casco Place	Bond Street
Andrew Court	Tatra Close	Chifley Court	De Havilland Road
Bourke Road	Viney Street	Ely Court	Fonceca Street
Bushland Avenue	CLAYTON SOUTH	Golfwood Close	Japaddy Street
Carbine Avenue	Brandon Way	Grange Road	Nicholls Court
Carndale Street	Cleary Court	Hillingdon Court	Sibthorpe Street
Cerise Court	Eileen Road	Holland Avenue	OAKLEIGH SOUTH
Cooinda Crescent	Frank Avenue	Howard Road	Benambra Street
Dalbeattie Drive	Gairs Court	Lackenheath Court	Cleeland Road
Davanzo Avenue	James Street	Liberty Court	Dalwood Court
Debbie Close	Mallawa Street	Lord Avenue	Dowling Road
Elder Street	Maltarra Street	Redwood Drive	

Table C4.4 – Kingston City Council Possible Road Closures during a flooding event

FLOOD MITIGATION

RETARDING BASINS

Melbourne Water Retarding Basin	On Drain/ Waterway	Area	Storage Capacity	Spillway Crest Level	Full Supply Level	Embankment Crest Level	ANCOLD Hazard Rating	Houses In Flow Path (dam breach)	Melway Reference
Clayton	Clayton Drain	57,120m ²	93.5ML	42.8m AHD	43.4m AHD	43.4m AHD	Low	3	79A5
Kingswood Golf Coarse	Gartsides North Drain	17,150m ²	22ML	N/A	Unavailable	24.0m AHD	Very Low	0	88E3

Table C4.5 – Melbourne Water Retarding Basins within the Mordialloc Settlement and Braeside West Drain catchment in the City of Kingston

No formal Pumping Stations or Levees exist around the Mordialloc Settlement Drain.

SEWERAGE INFRASTRUCTURE

Sewerage Infrastructure of note during a severe flood event located around the Mordialloc Settlement Drain are contained within the following table.

SEWER EMERGENCY RELIEF POINTS

On Drain / Waterway	Location	Melway Reference
Mordialloc Settlement Drain	North side of Lower Dandenong Road near Boundary Road, Moorabbin Airport	87K7

Table C4.6 – Sewer Emergency Relief Points in the Mordialloc Settlement and Braeside West Drain Catchment in the City of Kingston

COMMAND, CONTROL & COORDINATION

VICSES will assume overall control of the response to flood incidents. Other agencies will be requested to support operations as detailed in this Plan. Control and coordination of a flood incident shall be carried out at the lowest effective level and in accordance with the State Emergency Response Plan (EMMV Part 3). During significant events, VICSES will conduct incident management using multi-agency resources.

FLOOD IMPACTS & REQUIRED ACTIONS

The table below is a breakdown of the number of properties flooded in a 1% AEP (100yr ARI) event. Refer to the following intelligence card/s for Clayton Retarding Basin and Braeside for more details.

Land Use Flooded in a 1% AEP Event	Total
Residential	58
Commercial	12
Industrial	69
Public Land	0
Rural	7
Total	146

Table C4.7 - Breakdown of likely land use flooded in the

Mordialloc Settlement and Braeside West Catchment in Kingston during a 1% AEP event

FLOOD INTELLIGENCE CARD - CLAYTON SOUTH GAUGE, CLAYTON SOUTH DRAIN

Version 3 - September 2017



Note: flood intelligence records are approximations. This is because no two floods at a location, even if they peak at the same height, will have identical impacts. Flood intelligence cards detail the relationship between flood magnitude and flood consequences. More details about flood intelligence and its use can be found in the Australian Emergency Management Manuals flood series.

LOCATION	Clayton Retarding Basin on Merlyn Avenue, Clayton South
MELWAY REFERENCE:	79B5
STREAM:	Clayton South Drain
GAUGE NUMBER:	228603A
GAUGE ZERO:	40.32m AHD
GAUGE TYPE	Stream Level & Rain

MINOR:	N/A
MODERATE:	N/A
MAJOR	N/A
EMBANKMENT HEIGHT:	3.08m (43.4m AHD)
TELEMETRIC/MANUAL	Telemetric
HIGHEST RECORDED FLOOD:	2.68m (14 th December 1993)

Drain Height	Annual Exceedance Probability (% AEP)	Consequence / Impact	Operational Considerations
2.01m	20% AEP (5yr ARI) Flood Level	Water Over Road Bourke Road Drain, Clayton South Whiteside Road, Clayton South Murphy Street, Clarinda Clayton / Clayton South Drain, Clayton South Boundary Road southbound lane, Clarinda between Old Dandenong Road and Centre Dandenong Road	
2.25m	10% AEP (10yr ARI) Flood Level	Water Over Road Bourke Road Drain, Clayton South Whiteside Road, Clayton South Osborne Avenue, Clayton South at Clayton Road Murphy Street, Clarinda Clarinda Main Drain / Carrol Road Drain Dalbeattie Drive, Clarinda	

Drain Annual Exceedan Height Probability (% AE		Operational Considerations
	 Schneider Crescent, Clarinda Tatra Close, Clarinda Hendon Court, Clarinda Davanzo Avenue, Clarinda Clayton / Clayton South Drain, Clayton South Boundary Road southbound lane, Clarinda between Old Dandenong Road and Centre Dandenong Road 	
2.48m	Spillway Level Reached at Clayton Retarding Basin	
2.53m 5% AEP (20yr ARI Flood Level	Essential Infrastructure Flooded Sewer Emergency Relief Point on Lower Dandenong Road at Moorabbin Airport located within floodwaters Water Over Road Bourke Road Drain, Clayton South James Street, Clayton South Cleary Court, Clayton South Whiteside Road, Clayton South Whiteside Road, Clayton South Camdale Street, Clarinda Camdale Street, Clarinda Clarinda Main Drain / Carrol Road Drain Cleeland Road, Oakleigh South Dalwood Court, Oakleigh South Dalbeattie Drive, Clarinda Cooinda Crescent, Clarinda Schneider Crescent, Clarinda Dowling Road, Oakleigh South Bourke Road, Clarinda near Clarinda Road Tatra Close, Clarinda Carbine Avenue, Clarinda Hendon Court, Clarinda Hendon Court, Clarinda Davanzo Avenue, Clarinda Clayton / Clayton South Drain, Clayton South Springs Road, Clarinda at St Andrews Catholic Primary School Mia Street, Clarinda	

Drain Annual Exceeds Height Probability (% A		Operational Considerations
	 Allwen Court, Clarinda Peace Road, Clarinda Old Dandenong Road, Clarinda west of Boundary Road Boundary Road, Clarinda between Old Dandenong Road and Centre Dandenong Road 	
2.76m 2% AEP (50yr A Flood Level	Essential Infrastructure Flooded • Moorabbin Airport possibly impacted with flooding to southern end of runways L31 & R31 • Sewer Emergency Relief Point on Lower Dandenong Road at Moorabbin Airport located within floodwaters • Access may be restricted to Mordialloc Ambulance Station on Sibthorpe Street, Mordialloc Water Over Road Bourke Road Drain, Clayton South • James Street, Clayton South • McMillan Street, Clayton South • Mallawa Street, Clayton South • Cleary Court, Clayton South • Whiteside Road, Clayton South • Osborne Avenue, Clayton South at Clayton Road	

Drain Height	Annual Exceedance Probability (% AEP)	Consequence / Impact	Operational Considerations
		 Carbine Avenue, Clarinda Hendon Court, Clarinda Davanzo Avenue, Clarinda Elder Street, Clarinda at Elder South Street Clayton / Clayton South Drain, Clayton South Centre Road, Clayton South between Knight Street & Frank Avenue Frank Avenue, Clayton South Springs Road, Clarinda at St Andrews Catholic Primary School Mack Crescent, Clarinda Mia Street, Clarinda Allwen Court, Clarinda Peace Road, Clarinda west of Boundary Road Boundary Road, Clarinda between Old Dandenong Road and Centre Dandenong Road Mordialloc Settlement Drain, Mordialloc Lower Dandenong Road, Mordialloc west of Boundary Road De Havilland Road, Mordialloc Japaddy Street, Mordialloc Sibthorpe Street, Mordialloc Ronceca Street, Mordialloc Nicholls Court, Mordialloc Bond Street, Mordialloc Bond Street, Mordialloc Bond Street, Mordialloc Boundary Road, Mordialloc between Mills Road and Walker Street 	
2.90m	1% AEP (100yr ARI) Flood Level	Properties at Flood Risk (above 300mm depth) (Properties likely at risk before this Level) 98 Properties in Total Bourke Rd Drain 2, 4, 5, 6 & 7 Camdale Street, Clarinda 2/464, 567, 569, 583 & 585 Clayton Road, Clayton South 1, 2, 3, 4 & 5 Murphy Street, Clarinda 536-546 Clayton Road, Clayton South Clayton Drain 1290-1294, 1296, 1298, 1300, 1302, 1304, 1306, 1308, 1/1310, 2/1310, 3/1310 & 1312 Centre Road, Clayton South 51 Frank Avenue, Clayton South	

Drain Annual Exc Height Probability		Operational Considerations
Height Probability	S & 6 Gairs Court, Clayton South 1/25, 2/25 & 3/25 Newport Road, Clayton South Clayton South Drain 241-271, 409-429, 431, 455, 465, 233 & 240 Kingston Road, Clarinda 409-429 & 431 Boundary Road, Heatherton 455 & 466 Centre Dandenong Road, Heatherton 230 Old Dandenong Road, Heatherton 240 Kingston Road, Clarinda Mordialloc Settlement Drain 4 Bond Street, Mordialloc 174, 221-223, 267-269 & 3/271 Boundary Road, Braeside 4/309, 5/309, 6/309, 7/309, 3/311, 4/311, 5/311 & 313 Boundary Road, Mordialloc 5, 6, 7, 8, 9, 10, 11, 12, 13, 14, 16, 1/18 & 2/18 Century Drive, Braeside 1/2, 2/2, 3/2, 4/2, 1/4, 2/4 & 3/4 Fonceca Street, Mordialloc 316-318, 320-322, 330, 332-348, Factories 1-11/350 & Factories 1-2/352 Lower Dandenong Road, Mordialloc Springs Rd Drain 2/32 Simon Street, Clayton South 433 & 438 Springs Road, Clayton South Essential Infrastructure Flooded Moorabbin Airport possibly impacted with flooding to southern end of runways L31 & Sewer Emergency Relief Point on Lower Dandenong Road at Moorabbin Airport loc within floodwaters Access may be restricted to Mordialloc Ambulance Station on Sibthorpe Street, Mordialloc Water Over Road Bourke Road Drain, Clayton South James Street, Clayton South McMillan Street, Clayton South McMillan Street, Clayton South Cleary Court, Clayton South Cleary Court, Clayton South Clayton Road, Clayton South	& R31
	Camdale Street, Clarinda Clarinda Main Drain / Carrol Road Drain	

Drain Height	Annual Exceedance Probability (% AEP)	Consequence / Impact	Operational Considerations
		Cleeland Road, Oakleigh South	
		Benambra Street, Oakleigh South	
		Dalwood Court, Oakleigh South	
		Dalbeattie Drive, Clarinda	
		Cooinda Crescent, Clarinda	
		Schneider Crescent, Clarinda	
		Viney Street, Clarinda at Bourke Road	
		Dowling Road, Oakleigh South	
		Bourke Road, Clarinda near Clarinda Road	
		Debbie Close, Clarinda	
		Rosella Avenue, Clarinda	
		Tatra Close, Clarinda	
		Andrew Court, Clarinda	
		Carbine Avenue, Clarinda	
		Hendon Court, Clarinda	
		Cerise Court, Clarinda	
		Davanzo Avenue, Clarinda	
		Elder Street, Clarinda at Elder South Street	
		Clayton / Clayton South Drain, Clayton South	
		Centre Road, Clayton South between Knight Street & Frank Avenue	
		Frank Avenue, Clayton South	
		Maltarra Street, Clayton South	
		Gairs Court, Clayton South	
		Springs Road, Clarinda at St Andrews Catholic Primary School	
		Mack Crescent, Clarinda	
		Mia Street, Clarinda	
		Allwen Court, Clarinda	
		Bushland Avenue, Clarinda	
		Peace Road, Clarinda	
		Old Dandenong Road, Clarinda at Capital Golf Course west of Boundary Road	
		Boundary Road, Clarinda between Old Dandenong Road and Centre Dandenong Road	
		Mordialloc Settlement Drain, Mordialloc	
		Lower Dandenong Road, Mordialloc west of Boundary Road	
		De Havilland Road, Mordialloc	
		Japaddy Street, Mordialloc	

Drain Height	Annual Exceedance Probability (% AEP)	Consequence / Impact	Operational Considerations
		Sibthorpe Street, Mordialloc	
		Fonceca Street, Mordialloc	
		Nicholls Court, Mordialloc	
		Bond Street, Mordialloc	
		Boundary Road, Mordialloc between Mills Road and Walker Street	
		Industrial Drive, Braeside	
3.08m	4 th May 1992 Flood Level Peak	Full Supply Level Reached at the Redesigned (May 2013) Clayton Retarding Basin. Water at top of Embankment Crest Height.	

Table C4.8 – Breakdown of likely consequences at various Clayton South gauge level heights along the Clayton South and Mordialloc Settlement Drains with operational considerations

FLOOD INTELLIGENCE CARD - BRAESIDE GAUGE, DUNLOPS ROAD DRAIN

Version 3 - September 2017



Note: flood intelligence records are approximations. This is because no two floods at a location, even if they peak at the same height, will have identical impacts. Flood intelligence cards detail the relationship between flood magnitude and flood consequences. More details about flood intelligence and its use can be found in the Australian Emergency Management Manuals flood series.

LOCATION	Citrus Street, Braeside
MELWAY REFERENCE:	88A8
STREAM:	Braeside West Drain (downstream of Dunlops Road Drain)
GAUGE NUMBER:	228358A
GAUGE ZERO:	4.00m AHD (Since July 1995)
GAUGE TYPE	Stream Level

MINOR:	N/A
MODERATE:	N/A
MAJOR	N/A
LEVEE HEIGHT:	N/A
TELEMETRIC/MANUAL	Telemetric
HIGHEST RECORDED FLOOD:	5.42m* (18 th July 1990) *gauge since repositioned (July 1995) resulting in different flood levels

Drain Height	Annual Exceedance Probability (% AEP)	Consequence / Impact	Operational Considerations
1.10m	20% AEP (5yr ARI) Flood Level	Water Over Road Dunlops Drain, Clayton South Miranda Close, Clayton South Murchison Crescent, Clayton South Braeside West Drain, Braeside Darling Road, Braeside	
1.23m	10% AEP (10yr ARI) Flood Level	Water Over Road Dunlops Drain, Clayton South Brandon Way, Clayton South Miranda Close, Clayton South Murchison Crescent, Clayton South Braeside West Drain, Braeside Redwood Drive, Dingley Village	

Drain Height	Annual Exceedance Probability (% AEP)	Consequence / Impact	Operational Considerations
		Darling Road, Braeside	
1.38m	5% AEP (20yr ARI) Flood Level	Community Infrastructure Flooded Spring Valley Golf Club flooded Water Over Road Dunlops Drain, Clayton South Brandon Way, Clayton South Miranda Close, Clayton South Murchison Crescent, Clayton South Old Dandenong Drain, Dingley Village Grange Road, Dingley Village Braeside West Drain, Braeside Redwood Drive, Dingley Village Lower Dandenong Road, Braeside east of Boundary Road Darling Road, Braeside	
1.61m	2% AEP (50yr ARI) Flood Level	Community Infrastructure Flooded Spring Valley Golf Club flooded Water Over Road Dunlops Drain, Clayton South Brandon Way, Clayton South Miranda Close, Clayton South Murchison Crescent, Clayton South Eileen Road, Clayton South Heatherton Road, Clayton South at Spring Valley Golf Club Old Dandenong Drain, Dingley Village Grange Road, Dingley Village Old Dandenong Road, Dingley Village east of Boundary Road Braeside West Drain, Braeside Redwood Drive, Dingley Village Lower Dandenong Road, Braeside east of Boundary Road Tarnard Drive, Braeside Malcolm Road, Braeside Malcolm Road, Braeside Darling Road, Braeside	
1.88m	1% AEP (100yr ARI) Flood Level	Properties at Flood Risk (Properties likely at risk before this Level) 15 Properties in Total	

Drain Annual Exceedance Height Probability (% AEP)	Consequence / Impact	Operational Considerations
	Braeside West Drain 1/260 Centre Dandenong Road, Dingley Village 1/272-280, 2/272-280, 282-284, 1-2/286-290, 2/292, 3/292, 4/292 & 1/294-296 Boundary Road, Braeside 245-247 Governor Road, Braeside 355, 357, 359-367, 369-377 & 379-383 Lower Dandenong Road, Dingley Village Community Infrastructure Flooded Spring Valley Golf Club flooded Water Over Road Dunlops Drain, Clayton South	Operational Considerations
	 Brandon Way, Clayton South Miranda Close, Clayton South Murchison Crescent, Clayton South Eileen Road, Clayton South Heatherton Road, Clayton South at Spring Valley Golf Club Old Dandenong Drain, Dingley Village Grange Road, Dingley Village Old Dandenong Road, Dingley Village east of Boundary Road Braeside West Drain, Braeside Redwood Drive, Dingley Village Lower Dandenong Road, Braeside east of Boundary Road Tarnard Drive, Braeside Malcolm Road, Braeside Darling Road, Braeside 	

Table C4.9 - Breakdown of possible consequences at various rainfall intensities around the Braeside West Drain with operational considerations

FLOOD INTELLIGENCE CARD - GARTSIDES DRAIN, DINGLEY VILLAGE (UNGAUGED)

Version 3 - September 2017



Note: flood intelligence records are approximations. This is because no two floods at a location, even if they peak at the same height, will have identical impacts. Flood intelligence cards detail the relationship between flood magnitude and flood consequences. More details about flood intelligence and its use can be found in the Australian Emergency Management Manuals flood series.

CLOSEST RAIN GAUGE	Braeside
LOCATION	Braeside Park
MELWAY REF:	93F1

GAUGE NUMBER	586095
GAUGE TYPE	Rain
TELEMETRIC/MANUAL	Telemetric

Design Rainfall Depths (mm) – Indication of Possible Flooding	Annual Exceedance Probability (% AEP)	Consequence / Impact	Operational Considerations
10mm in 10 mins; 18mm in 30 mins; 23mm in 1 hour; 30mm in 2 hours; 45mm in 6 hours; or 58mm in 12 hours Note: rainfall depths are a very rough method of estimating flood events and have	20% AEP (5 year ARI)	Water Over Road Gartsides Drain System Torquay Close, Dingley Village	
been used due to the ungagged nature of the catchment. This should be used as a guide only.			

Design Rainfall Depths (mm) – Indication of Possible Flooding	Annual Exceedance Probability (% AEP)	Consequence / Impact	Operational Considerations
12mm in 10 mins; 20mm in 30 mins; 27mm in 1 hour; 35mm in 2 hours; 52mm in 6 hours; or 66mm in 12 hours Note: rainfall depths are a very rough method of estimating flood events and have been used due to the ungagged nature of the catchment. This should be used as a guide only.	10% AEP (10 year ARI)	Water Over Road Gartsides Drain System Campbell Grove, Dingley Village Liberty Court, Dingley Village Lord Avenue, Dingley Village Torquay Close, Dingley Village Holland Avenue, Dingley Village	
15mm in 10 mins; 24mm in 30 mins; 32mm in 1 hour; 41mm in 2 hours; 60mm in 6 hours; or 77mm in 12 hours Note: rainfall depths are a very rough method of estimating flood events and have been used due to the ungagged nature of the catchment. This should be used as a guide only.	5% AEP (20 year ARI)	Water Over Road Gartsides Drain System Campbell Grove, Dingley Village Ely Court, Dingley Village Liberty Court, Dingley Village Lord Avenue, Dingley Village Torquay Close, Dingley Village Holland Avenue, Dingley Village Gartsides South Drain Howard Road, Dingley Village Woodlands Drive, Braeside	
18mm in 10 mins; 30mm in 30 mins; 39mm in 1 hour;	2% AEP (50 year ARI)	Community Infrastructure Flooded • Kingswood Golf Club on Centre Dandenong Road, Dingley Village flooded Water Over Road Gartsides North Drain System	

Design Rainfall Depths (mm) – Indication of Possible Flooding	Annual Exceedance Probability (% AEP)	Consequence / Impact	Operational Considerations
50mm in 2 hours;		Wyndarra Crescent, Dingley Village	
73mm in 6 hours; or		Woodland Court, Dingley Village	
92mm in 12 hours		Hillingdon Court, Dingley Village	
		Wendon Court, Dingley Village	
Note: rainfall depths		Golfwood Close, Dingley Village	
are a very rough method of estimating		Gartsides Drain System	
flood events and have		Campbell Grove, Dingley Village	
been used due to the		Von Nida Court, Dingley Village	
ungagged nature of the catchment. This		Ely Court, Dingley Village	
should be used as a		Liberty Court, Dingley Village	
guide only.		Chifley Court, Dingley Village	
		Lord Avenue, Dingley Village	
		Torquay Close, Dingley Village	
		Holland Avenue, Dingley Village	
		Gartsides South Drain	
		Howard Road, Dingley Village	
		Casco Place, Dingley Village	
		Woodlands Drive, Braeside	
21mm in 10 mins;	1% AEP (100 year ARI)	Properties at Flood Risk (over 300mm depth) (Properties likely at risk before this Level)	
35mm in 30 mins;		33 Properties in Total	
44mm in 1 hour;		Gartsides Drain	
57mm in 2 hours;		• 1/4A, 2/4A, 3/4A, 4/4A, 5/4A, 6/4A, 7/4A, 8/4A, 9/4A, 6, 7, 8, 9 & 11 Campbell Grove,	
82mm in 6 hours; or		Dingley Village	
104mm in 12 hours		4 Ely Court, Dingley Village A 9 3 Formula Class Bioglas Village	
		1 & 3 Ferndale Close, Dingley Village 30 % 30 Times Consent Dingley Village	
Note: rainfall depths are a very rough		 26, 28 & 30 Timms Crescent, Dingley Village 3, 6 & 8 Torquay Close, Dingley Village 	
method of estimating		3, 6 & 8 Torquay Close, Dingley Village Gartsides North Drain	
flood events and have		1/8-10, 2/8-10, 3/8-10, 4/8-10, 5/8-10 & 6/8-10 Golfwood Close, Dingley Village	
been used due to the		Gartsides South Drain	
ungagged nature of the catchment. This		8 Casco Place, Dingley Village	
should be used as a		131 Howard Road, Dingley Village	
guide only.		435 & 437 Lower Dandenong Road, Dingley Village	
		Community Infrastructure Flooded	

Design Rainfall Depths (mm) – Indication of Possible Flooding	Annual Exceedance Probability (% AEP)	Consequence / Impact	Operational Considerations
		 Kingswood Golf Club on Centre Dandenong Road, Dingley Village flooded Water Over Road Gartsides North Drain System Wyndarra Crescent, Dingley Village Lackenheath Court, Dingley Village Woodland Court, Dingley Village Hillingdon Court, Dingley Village Wendon Court, Dingley Village Golfwood Close, Dingley Village Gartsides Drain System Campbell Grove, Dingley Village Von Nida Court, Dingley Village Ely Court, Dingley Village Liberty Court, Dingley Village Chifley Court, Dingley Village Lord Avenue, Dingley Village Torquay Close, Dingley Village Village Drive, Dingley Drive at Ferndale Close Holland Avenue, Dingley Village Gartsides South Drain Howard Road, Dingley Village Casco Place, Dingley Village Woodlands Drive, Braeside 	

Table C4.10 - Breakdown of possible consequences at various rainfall intensities around the Gartsides Drain in Dingley Village with operational considerations

APPENDIX C5 – MORDIALLOC CREEK, WATERWAYS & DINGLEY DRAIN FLOOD EMERGENCY PLAN

OVERVIEW OF FLOODING CONSEQUENCES

Mordialloc Creek is an open waterway transferring drainage from Dandenong Creek to the east through the City of Greater Dandenong and stormwater from the Haileybury, Braeside West, Mordialloc Settlement and Heatherton Drains from the north and the Centre Swamp Drain to the south.

Levees have been constructed on both banks of the creek with a freeboard of 800mm during a 1% AEP (100yr ARI) event in the sections through the City of Kingston. Areas adjacent to the creek however may experience flooding due either from backup of stormwater discharging along either one of the drainage systems mentioned above or because of the flat terrain in the region. One of these areas at risk is the suburb of Waterways. While most properties have been built above the expected 1% AEP flood level, isolation is a risk with limited access routes along Governor Road and Springvale Road.

Storm Surges along the coast of Port Phillip Bay may make their way up Mordialloc Creek during a 1% AEP event but are expected only to impact reserves and parkland adjacent to the Creek.

Browns Reserve Retarding Basin is located on the southern bank of the Creek in Aspendale, restricting flows into the Creek and protecting industrial businesses on the northern bank in Mordialloc. A Pumping Station (Browns Reserve Pumping Station) is located at this retarding basin, which helps to maintain flows.

WARNING TIMES

Whilst there are hydrographic/telemetry stations (river gauges) within the municipality, Melbourne Water does not provide any flood warning service at this point, due to the generally short warning times available.

Hydrographic Monitoring Station	Station No.	Location	Stream Level & Flow Gauge	Rain Gauge	Tide Gauge	Melway Reference
Braeside	586095	Southern end of Braeside Park, 300m from Governor Road, Braeside		✓		93 F1
Dunlops Road Drain at Braeside	228358A	East bank of the channel, north side of the Citrus Street Bridge, Braeside	✓			88 A8
Dandenong Creek at Keysborough	228356B	East side of the channel, along the Bicycle / Walking Trail under the Eastlink Bridge. 400m south of Arkwright Drive, Dandenong South	✓	√		94 H5

Table C5.1 - Hydrographic Monitoring Stations within the Mordialloc Creek catchment

Bureau of	Meteorology's	website	http://www.bo	om.gov.au/	and the	website	https:/emerge	s advised that ncy.vic.gov.au/	

AREAS OF FLOOD RISK

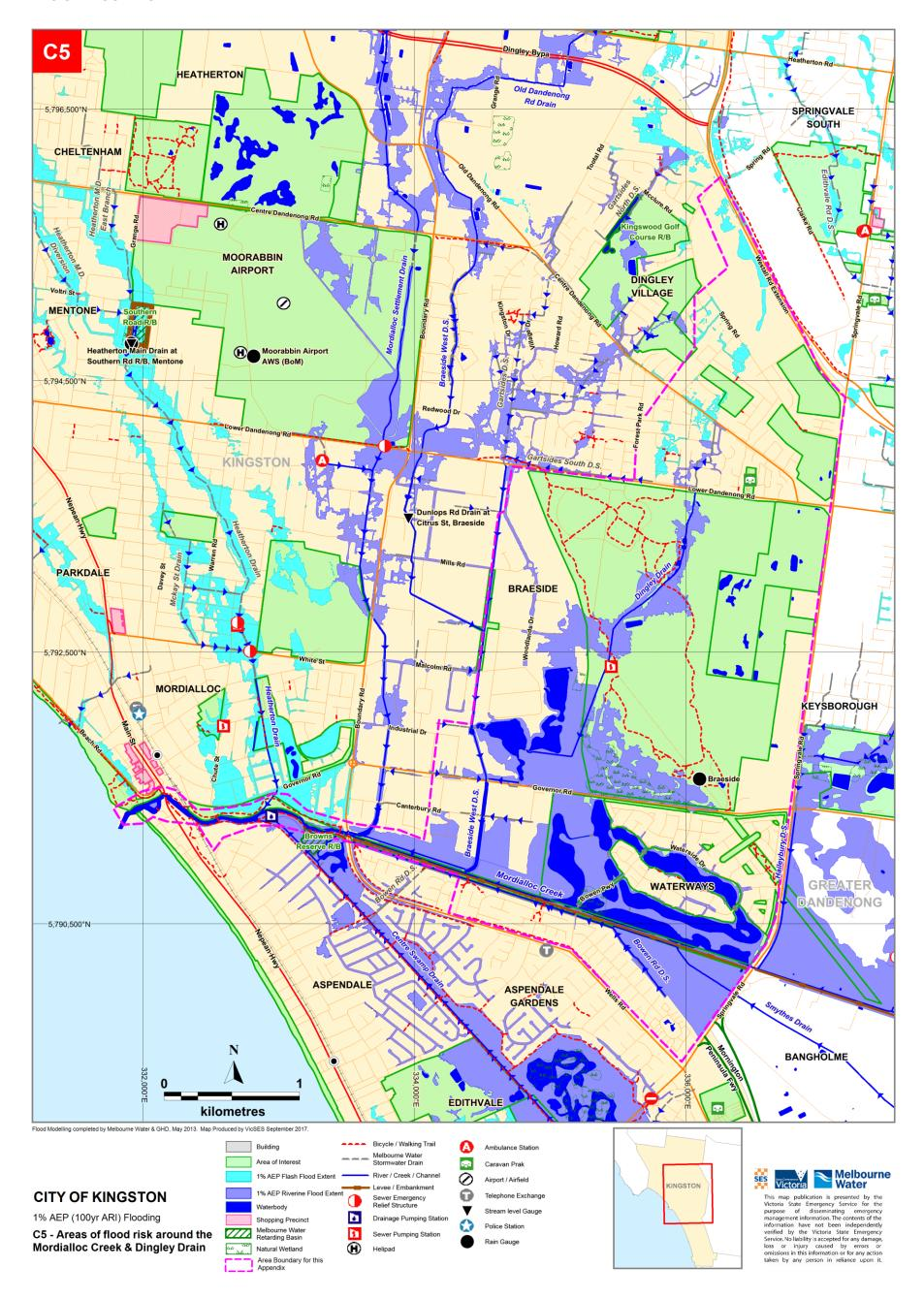


Figure C5 – Areas affected around Mordialloc Creek, Waterways and the Dingley Drain in the City of Kingston

PROPERTIES AT FLOOD RISK

Properties listed in the table below are at risk from flooding over 300mm depth. As more intelligence becomes available, this list may change. This table has been populated based on modelling work as part of the Mordialloc Settlement Drain (Melbourne Water and GHD, May 2013) flood mapping and risk assessment programs.

This Property Flood Risk Table is presented by the Victoria State Emergency Service for the purpose of disseminating emergency management information. The contents of the information have not been independently verified by the Victoria State Emergency Service. No liability is accepted for any damage, loss or injury caused by errors or omissions in this information or for any action taken by any person in reliance upon it.

at Risk Street Suburb Watercourse Typ 23/52-70 Centre Dandenong Road Dingley Village Dingley Drain Flat 50/52-70 Centre Dandenong Road Dingley Village Dingley Drain Flat 50/52-70 Centre Dandenong Road Dingley Village Dingley Drain Flat 51/52-70 Centre Dandenong Road Dingley Village Dingley Drain Flat 58/52-70 Centre Dandenong Road Dingley Village Dingley Drain Flat 108-110 Centre Dandenong Road Dingley Village Dingley Drain Flat 1/112-114 Centre Dandenong Road Dingley Village Dingley Drain Flat 1/112-114 Centre Dandenong Road Dingley Village Dingley Drain Flat 1/112-114 Centre Dandenong Road Dingley Village Dingley Drain Flat 1/112-114 Centre Dandenong Road Dingley Village Dingley Drain Flat 1/112-114 Centre Dandenong Road Dingley Village Dingley Drain Flat 1/112-114 Centre Dandenong Road Dingley Village Dingley Drain Flat 1/112-114 Centre Dandenong Road Dingley Village Dingley Drain Flat 1/112-114 Centre Dandenong Road Dingley Village Dingley Drain Flat 1/112-114 Centre Dandenong Road Dingley Village Dingley Drain Flat 1-14 Colin Court Dingley Village Dingley Drain Flat 1-15 Elliott Crescent Dingley Village Dingley Drain Flat 1-16 Elliott Crescent Dingley Village Dingley Drain Flat 1-16 Elliott Crescent Dingley Village Dingley Drain Flat 1-17 Elliott Crescent Dingley Village Dingley Drain Flat 1-18 Elliott Crescent Dingley Village Dingley Drain Flat 1-19 Mcardle Street Dingley Village Dingley Drain Flat 1-14 Mcardle Street Dingley Village Dingley Drain Flat 1-15 Flat 1-16 Park Way Braeside Dingley Drain Rive 1/145-149 Woodlands Drive Braeside Dingley Drain Rive	Residen	tial	Commercial	Industrial	Rural	Public Use
24/52-70 Centre Dandenong Road Dingley Village Dingley Drain Flat 50/52-70 Centre Dandenong Road Dingley Village Dingley Drain Flat 51/52-70 Centre Dandenong Road Dingley Village Dingley Drain Flat 58/52-70 Centre Dandenong Road Dingley Village Dingley Drain Flat 108-110 Centre Dandenong Road Dingley Village Dingley Drain Flat 1/112-114 Centre Dandenong Road Dingley Village Dingley Drain Flat 2/112-114 Centre Dandenong Road Dingley Village Dingley Drain Flat 3/112-114 Centre Dandenong Road Dingley Village Dingley Drain Flat 4/112-114 Centre Dandenong Road Dingley Village Dingley Drain Flat 4/112-114 Centre Dandenong Road Dingley Village Dingley Drain Flat 1 Centre Dandenong Road Dingley Village Dingley Drain Flat 1 Centre Dandenong Road Dingley Village Dingley Drain Flat 1 Centre Dandenong Road Dingley Village Dingley Drain Flat 1 Chadree Court Dingley Village Dingley Drain Flat 1 Colin Court Dingley Village Dingley Drain Flat 1 Colin Court Dingley Village Dingley Drain Flat 1 Elliott Crescent Dingley Village Dingley Drain Flat 5 Elliott Crescent Dingley Village Dingley Drain Flat 5 Elliott Crescent Dingley Village Dingley Drain Flat 6 Elliott Crescent Dingley Village Dingley Drain Flat 7 Elliott Crescent Dingley Village Dingley Drain Flat 8 Elliott Crescent Dingley Village Dingley Drain Flat 1 Mcardle Street Dingley Village Dingley Drain Flat 1 Mcardle Street Dingley Village Dingley Drain Flat 25-27 Park Way Braeside Dingley Drain Rive	Street No. at Risk	. Street		Suburb		Flood Risk Type
Sol/52-70 Centre Dandenong Road Dingley Village Dingley Drain Flat 51/52-70 Centre Dandenong Road Dingley Village Dingley Drain Flat 58/52-70 Centre Dandenong Road Dingley Village Dingley Drain Flat 108-110 Centre Dandenong Road Dingley Village Dingley Drain Flat 1/112-114 Centre Dandenong Road Dingley Village Dingley Drain Flat 2/112-114 Centre Dandenong Road Dingley Village Dingley Drain Flat 3/112-114 Centre Dandenong Road Dingley Village Dingley Drain Flat 4/112-114 Centre Dandenong Road Dingley Village Dingley Drain Flat 1/112-114 Centre Dandenong Road Dingley Village Dingley Drain Flat 1/112-114 Centre Dandenong Road Dingley Village Dingley Drain Flat 1/112-114 Centre Dandenong Road Dingley Village Dingley Drain Flat 1/112-114 Centre Dandenong Road Dingley Village Dingley Drain Flat 1/113 Colin Court Dingley Village Dingley Drain Flat 1/14 Chadree Court Dingley Village Dingley Drain Flat 1/15-18 Colin Court Dingley Village Dingley Drain Flat 1/16-18 Colin Court Dingley Village Dingley Drain Flat 1/16-18 Elliott Crescent Dingley Village Dingley Drain Flat 1/16-18 Elliott Crescent Dingley Village Dingley Drain Flat 1/16-18 Elliott Crescent Dingley Village Dingley Drain Flat 1/16-18 Dingley Village Dingley Drain Flat 1/16-18 Dingley Village Dingley Drain Flat 1/16-18 Elliott Crescent Dingley Drain Flat 1/16-18 Elliott Crescent Dingley Drain Flat 1/16-18 Elliott	23/52-70	Centre I	Dandenong Road	Dingley Village	Dingley Drain	Flash
51/52-70 Centre Dandenong Road Dingley Village Dingley Drain Flat 58/52-70 Centre Dandenong Road Dingley Village Dingley Drain Flat 108-110 Centre Dandenong Road Dingley Village Dingley Drain Flat 1/112-114 Centre Dandenong Road Dingley Village Dingley Drain Flat 2/112-114 Centre Dandenong Road Dingley Village Dingley Drain Flat 3/112-114 Centre Dandenong Road Dingley Village Dingley Drain Flat 4/112-114 Centre Dandenong Road Dingley Village Dingley Drain Flat 14 Chadree Court Dingley Village Dingley Drain Flat 15 Colin Court Dingley Village Dingley Drain Flat 16-18 Colin Court Dingley Village Dingley Drain Flat 16-18 Colin Court Dingley Village Dingley Drain Flat 16 Elliott Crescent Dingley Village Dingley Drain Flat 16 Elliott Crescent Dingley Village Dingley Drain Flat 17 Elliott Crescent Dingley Village Dingley Drain Flat 18 Elliott Crescent Dingley Village Dingley Drain Flat 19 Mcardle Street Dingley Village Dingley Drain Flat 10 Mcardle Street Dingley Village Dingley Drain Flat 11 Mcardle Street Dingley Village Dingley Drain Flat 12 Park Way Braeside Dingley Drain Flat 14 Neardle Street Dingley Village Dingley Drain Flat 15 Park Way Braeside Dingley Drain Rive	24/52-70	Centre I	Dandenong Road	Dingley Village	Dingley Drain	Flash
58/52-70Centre Dandenong RoadDingley VillageDingley DrainFlat108-110Centre Dandenong RoadDingley VillageDingley DrainFlat1/112-114Centre Dandenong RoadDingley VillageDingley DrainFlat2/112-114Centre Dandenong RoadDingley VillageDingley DrainFlat3/112-114Centre Dandenong RoadDingley VillageDingley DrainFlat4/112-114Centre Dandenong RoadDingley VillageDingley DrainFlat14Chadree CourtDingley VillageDingley DrainFlat11Colin CourtDingley VillageDingley DrainFlat16-18Colin CourtDingley VillageDingley DrainFlat4Elliott CrescentDingley VillageDingley DrainFlat5Elliott CrescentDingley VillageDingley DrainFlat6Elliott CrescentDingley VillageDingley DrainFlat7Elliott CrescentDingley VillageDingley DrainFlat8Elliott CrescentDingley VillageDingley DrainFlat12Mcardle StreetDingley VillageDingley DrainFlat14Mcardle StreetDingley VillageDingley DrainFlat25-27Park WayBraesideDingley DrainRive1/145-149Woodlands DriveBraesideDingley DrainRive	50/52-70	Centre Dandenong Road		Dingley Village	Dingley Drain	Flash
108-110 Centre Dandenong Road Dingley Village Dingley Drain Flat 1/112-114 Centre Dandenong Road Dingley Village Dingley Drain Flat 2/112-114 Centre Dandenong Road Dingley Village Dingley Drain Flat 3/112-114 Centre Dandenong Road Dingley Village Dingley Drain Flat 4/112-114 Centre Dandenong Road Dingley Village Dingley Drain Flat 4/112-114 Centre Dandenong Road Dingley Village Dingley Drain Flat 14 Chadree Court Dingley Village Dingley Drain Flat 15 Colin Court Dingley Village Dingley Drain Flat 16-18 Colin Court Dingley Village Dingley Drain Flat 16-18 Colin Court Dingley Village Dingley Drain Flat 16 Elliott Crescent Dingley Village Dingley Drain Flat 17 Elliott Crescent Dingley Village Dingley Drain Flat 18 Elliott Crescent Dingley Village Dingley Drain Flat 19 Elliott Crescent Dingley Village Dingley Drain Flat 10 Mcardle Street Dingley Village Dingley Drain Flat 11 Mcardle Street Dingley Village Dingley Drain Flat 12 Mcardle Street Dingley Village Dingley Drain Flat 13 Mcardle Street Dingley Village Dingley Drain Flat 14 Mcardle Street Dingley Village Dingley Drain Flat 15 Park Way Braeside Dingley Drain River 16 Dingley Drain River 17/145-149 Woodlands Drive Braeside Dingley Drain River	51/52-70	Centre I	Dandenong Road	Dingley Village	Dingley Drain	Flash
1/112-114 Centre Dandenong Road Dingley Village Dingley Drain Flat 2/112-114 Centre Dandenong Road Dingley Village Dingley Drain Flat 3/112-114 Centre Dandenong Road Dingley Village Dingley Drain Flat 4/112-114 Centre Dandenong Road Dingley Village Dingley Drain Flat 14 Chadree Court Dingley Village Dingley Drain Flat 11 Colin Court Dingley Village Dingley Drain Flat 11 Colin Court Dingley Village Dingley Drain Flat 14 Elliott Crescent Dingley Village Dingley Drain Flat 5 Elliott Crescent Dingley Village Dingley Drain Flat 5 Elliott Crescent Dingley Village Dingley Drain Flat 6 Elliott Crescent Dingley Village Dingley Drain Flat 7 Elliott Crescent Dingley Village Dingley Drain Flat 8 Elliott Crescent Dingley Village Dingley Drain Flat 12 Mcardle Street Dingley Village Dingley Drain Flat 14 Mcardle Street Dingley Village Dingley Drain Flat 15 Park Way Braeside Dingley Drain Flat 16 Dingley Drain Flat 17 Park Way Braeside Dingley Drain Rive	58/52-70	Centre I	Dandenong Road	Dingley Village	Dingley Drain	Flash
2/112-114Centre Dandenong RoadDingley VillageDingley DrainFlat3/112-114Centre Dandenong RoadDingley VillageDingley DrainFlat4/112-114Centre Dandenong RoadDingley VillageDingley DrainFlat14Chadree CourtDingley VillageDingley DrainFlat11Colin CourtDingley VillageDingley DrainFlat16-18Colin CourtDingley VillageDingley DrainFlat4Elliott CrescentDingley VillageDingley DrainFlat5Elliott CrescentDingley VillageDingley DrainFlat6Elliott CrescentDingley VillageDingley DrainFlat7Elliott CrescentDingley VillageDingley DrainFlat8Elliott CrescentDingley VillageDingley DrainFlat12Mcardle StreetDingley VillageDingley DrainFlat14Mcardle StreetDingley VillageDingley DrainFlat25-27Park WayBraesideDingley DrainRive1/145-149Woodlands DriveBraesideDingley DrainRive	108-110	Centre I	Dandenong Road	Dingley Village	Dingley Drain	Flash
3/112-114 Centre Dandenong Road Dingley Village Dingley Drain Flat 4/112-114 Centre Dandenong Road Dingley Village Dingley Drain Flat 14 Chadree Court Dingley Village Dingley Drain Flat 11 Colin Court Dingley Village Dingley Drain Flat 16-18 Colin Court Dingley Village Dingley Drain Flat 4 Elliott Crescent Dingley Village Dingley Drain Flat 5 Elliott Crescent Dingley Village Dingley Drain Flat 6 Elliott Crescent Dingley Village Dingley Drain Flat 7 Elliott Crescent Dingley Village Dingley Drain Flat 8 Elliott Crescent Dingley Village Dingley Drain Flat 8 Elliott Crescent Dingley Village Dingley Drain Flat 12 Mcardle Street Dingley Village Dingley Drain Flat 14 Mcardle Street Dingley Village Dingley Drain Flat 15 Dingley Village Dingley Drain Flat 16 Elliott Crescent Dingley Village Dingley Drain Flat 17 Elliott Crescent Dingley Village Dingley Drain Flat 18 Elliott Crescent Dingley Village Dingley Drain Flat 19 Mcardle Street Dingley Village Dingley Drain Flat 20 Park Way Braeside Dingley Drain Rive 21/145-149 Woodlands Drive Braeside Dingley Drain Rive	1/112-114	Centre I	Dandenong Road	Dingley Village	Dingley Drain	Flash
4/112-114 Centre Dandenong Road Dingley Village Dingley Drain Flat 14 Chadree Court Dingley Village Dingley Drain Flat 11 Colin Court Dingley Village Dingley Drain Flat 16-18 Colin Court Dingley Village Dingley Drain Flat 4 Elliott Crescent Dingley Village Dingley Drain Flat 5 Elliott Crescent Dingley Village Dingley Drain Flat 6 Elliott Crescent Dingley Village Dingley Drain Flat 7 Elliott Crescent Dingley Village Dingley Drain Flat 8 Elliott Crescent Dingley Village Dingley Drain Flat 8 Elliott Crescent Dingley Village Dingley Drain Flat 12 Mcardle Street Dingley Village Dingley Drain Flat 14 Mcardle Street Dingley Village Dingley Drain Flat 15 Dingley Village Dingley Drain Flat 16 Dingley Village Dingley Drain Flat 17 Mcardle Street Dingley Village Dingley Drain Flat 18 Dingley Drain Flat 19 Dingley Drain Flat 19 Dingley Drain Flat 19 Dingley Drain Flat 20 Dingley Drain Rive 19 Dingley Drain Rive 19 Dingley Drain Rive	2/112-114	Centre I	Dandenong Road	Dingley Village	Dingley Drain	Flash
14 Chadree Court Dingley Village Dingley Drain Flat 11 Colin Court Dingley Village Dingley Drain Flat 16-18 Colin Court Dingley Village Dingley Drain Flat 4 Elliott Crescent Dingley Village Dingley Drain Flat 5 Elliott Crescent Dingley Village Dingley Drain Flat 6 Elliott Crescent Dingley Village Dingley Drain Flat 7 Elliott Crescent Dingley Village Dingley Drain Flat 8 Elliott Crescent Dingley Village Dingley Drain Flat 8 Elliott Crescent Dingley Village Dingley Drain Flat 12 Mcardle Street Dingley Village Dingley Drain Flat 14 Mcardle Street Dingley Village Dingley Drain Flat 25-27 Park Way Braeside Dingley Drain Rive 1/145-149 Woodlands Drive Braeside Dingley Drain Rive	3/112-114	Centre I	Dandenong Road	Dingley Village	Dingley Drain	Flash
11 Colin Court Dingley Village Dingley Drain Flat 16-18 Colin Court Dingley Village Dingley Drain Flat 4 Elliott Crescent Dingley Village Dingley Drain Flat 5 Elliott Crescent Dingley Village Dingley Drain Flat 6 Elliott Crescent Dingley Village Dingley Drain Flat 7 Elliott Crescent Dingley Village Dingley Drain Flat 8 Elliott Crescent Dingley Village Dingley Drain Flat 8 Elliott Crescent Dingley Village Dingley Drain Flat 12 Mcardle Street Dingley Village Dingley Drain Flat 14 Mcardle Street Dingley Village Dingley Drain Flat 25-27 Park Way Braeside Dingley Drain Rive 1/145-149 Woodlands Drive Braeside Dingley Drain Rive	4/112-114	Centre I	Dandenong Road	Dingley Village	Dingley Drain	Flash
16-18 Colin Court Dingley Village Dingley Drain Flat 4 Elliott Crescent Dingley Village Dingley Drain Flat 5 Elliott Crescent Dingley Village Dingley Drain Flat 6 Elliott Crescent Dingley Village Dingley Drain Flat 7 Elliott Crescent Dingley Village Dingley Drain Flat 8 Elliott Crescent Dingley Village Dingley Drain Flat 12 Mcardle Street Dingley Village Dingley Drain Flat 14 Mcardle Street Dingley Village Dingley Drain Flat 25-27 Park Way Braeside Dingley Drain Rive 1/145-149 Woodlands Drive Braeside Dingley Drain Rive	14	Chadree	e Court	Dingley Village	Dingley Drain	Flash
4 Elliott Crescent Dingley Village Dingley Drain Flat 5 Elliott Crescent Dingley Village Dingley Drain Flat 6 Elliott Crescent Dingley Village Dingley Drain Flat 7 Elliott Crescent Dingley Village Dingley Drain Flat 8 Elliott Crescent Dingley Village Dingley Drain Flat 12 Mcardle Street Dingley Village Dingley Drain Flat 14 Mcardle Street Dingley Village Dingley Drain Flat 25-27 Park Way Braeside Dingley Drain Rive 1/145-149 Woodlands Drive Braeside Dingley Drain Rive	11	Colin Co	ourt	Dingley Village	Dingley Drain	Flash
5 Elliott Crescent Dingley Village Dingley Drain Flat 6 Elliott Crescent Dingley Village Dingley Drain Flat 7 Elliott Crescent Dingley Village Dingley Drain Flat 8 Elliott Crescent Dingley Village Dingley Drain Flat 12 Mcardle Street Dingley Village Dingley Drain Flat 14 Mcardle Street Dingley Village Dingley Drain Flat 25-27 Park Way Braeside Dingley Drain Rive 1/145-149 Woodlands Drive Braeside Dingley Drain Rive	16-18	Colin Co	ourt	Dingley Village	Dingley Drain	Flash
6 Elliott Crescent Dingley Village Dingley Drain Flat 7 Elliott Crescent Dingley Village Dingley Drain Flat 8 Elliott Crescent Dingley Village Dingley Drain Flat 12 Mcardle Street Dingley Village Dingley Drain Flat 14 Mcardle Street Dingley Village Dingley Drain Flat 25-27 Park Way Braeside Dingley Drain Rive 1/145-149 Woodlands Drive Braeside Dingley Drain Rive	4	Elliott C	rescent	Dingley Village	Dingley Drain	Flash
7 Elliott Crescent Dingley Village Dingley Drain Flat 8 Elliott Crescent Dingley Village Dingley Drain Flat 12 Mcardle Street Dingley Village Dingley Drain Flat 14 Mcardle Street Dingley Village Dingley Drain Flat 25-27 Park Way Braeside Dingley Drain Rive 1/145-149 Woodlands Drive Braeside Dingley Drain Rive	5	Elliott C	rescent	Dingley Village	Dingley Drain	Flash
8 Elliott Crescent Dingley Village Dingley Drain Flat 12 Mcardle Street Dingley Village Dingley Drain Flat 14 Mcardle Street Dingley Village Dingley Drain Flat 25-27 Park Way Braeside Dingley Drain Rive 1/145-149 Woodlands Drive Braeside Dingley Drain Rive	6	Elliott C	rescent	Dingley Village	Dingley Drain	Flash
12 Mcardle Street Dingley Village Dingley Drain Flat 14 Mcardle Street Dingley Village Dingley Drain Flat 25-27 Park Way Braeside Dingley Drain River 1/145-149 Woodlands Drive Braeside Dingley Drain River	7	Elliott C	rescent	Dingley Village	Dingley Drain	Flash
14 Mcardle Street Dingley Village Dingley Drain Flat 25-27 Park Way Braeside Dingley Drain Rive 1/145-149 Woodlands Drive Braeside Dingley Drain Rive	8	Elliott C	rescent	Dingley Village	Dingley Drain	Flash
25-27Park WayBraesideDingley DrainRive1/145-149Woodlands DriveBraesideDingley DrainRive	12	Mcardle	Street	Dingley Village	Dingley Drain	Flash
1/145-149 Woodlands Drive Braeside Dingley Drain Rive	14	Mcardle	Street	Dingley Village	Dingley Drain	Flash
3.,	25-27	Park Wa	ay	Braeside	Dingley Drain	Riverine
2/4/5 140 Woodlands Drive Propids Discley Drain	1/145-149	Woodla	nds Drive	Braeside	Dingley Drain	Riverine
2/145-149 Woodlands Drive Braeside Dingley Drain Rive	2/145-149	Woodla	nds Drive	Braeside	Dingley Drain	Riverine
	23	I				

Table C5.2 - Properties at risk of flooding along the Mordialloc Creek & Dingley Drain catchment in the City of Kingston

ISOLATION

It is possible, given an extreme rainfall event greater than a 1% AEP (100yr ARI), that residents in the Waterways may become isolated if Governor Road and Springvale Road become flooded. Nepean Highway may also be cut by Mordialloc Creek during an event greater than 1% AEP (100yr ARI), possibly isolating residents in Aspendale to Bonbeach.

No major isolation risks exist for areas around Dingley Drain or Mordialloc Creek during a 1% AEP (100yr ARI) event. Some localised short-duration isolation may occur due to flash flooding.

ESSENTIAL INFRASTRUCTURE

 A Sewerage Pumping Station is located along the Dingley Drain in Braeside Park (Melway 88D11). It is not expected however to be within floodwaters during a 1% AEP (100yr ARI) event.

During an event, see the Public Transport Victoria's Website for details on delays or alterations to services. http://ptv.vic.gov.au/live-travel-updates/. A map of Public Transport routes within Kingston is available via the website at: https://static.ptv.vic.gov.au/siteassets/Maps/Localities/PDFs/23_Kingston_LAM.pdf

Apart from the roads outlined below, all other essential infrastructure and services areas around Mordialloc Creek, Waterways and the Dingley Drain are expected to remain unaffected by flooding during a 1% AEP (100yr ARI) event.

ROAD CLOSURES

The following roads are subject to closure during flooding around Mordialloc Creek, Waterways and the Dingley Drain. Check the VicRoads website for more details: http://alerts.vicroads.vic.gov.au/

VicRoads Roads flooded (above 300mm) in a 1% AEP (100yr ARI) event

Governor Road, Braeside near Springvale Road

Table C5.3 – VicRoads Possible Road Closures during a flooding event

Kingston City Council Roads flooded (above 300mm) in a 1% AEP (100yr ARI) event						
DINGLEY VILLAGE	WATERWAYS					
Chadree Court	Bowen Parkway					
Meadow Court	Island Point Avenue					
Elliott Crescent	Lake King Circle					
Meadow Court	Merri Drive					
McArdle Street	Mitta Avenue					
Sun View Court	Waterside Drive					

Table C5.4 – Kingston City Council Possible Road Closures during a flooding event

FLOOD MITIGATION

RETARDING BASINS

Melbourne Water Retarding Basin	On Drain/ Waterway	Area	Storage Capacity	Spillway Crest Level	Full Supply Level	Embankment Crest Level	ANCOLD Hazard Rating	Houses In Flow Path (dam breach)	Melway Reference
Browns Reserve	Centre Swamp Drain	22,680m ²	~100ML	N/A	Unavailable	2.3m AHD	Very Low	0	92J2

Table C5.5 – Melbourne Water Retarding Basins within the Mordialloc Creek and Dingley Drain catchment in the City of Kingston

PUMPING STATIONS

Melbourne Water Pumping Station	On Drain / Waterway	Location	No. of Pumps	Capacity	Melway Reference
Browns Reserve	Centre Swamp Drain Edithvale Road to Mordialloc Creek	Browns Reserve near convergence with Mordialloc Creek in Aspendale	3	Pump 1: 5ML/day Pump 2: 125ML/day Pump 3: 250ML/day	92H2

Table C5.6 – Melbourne Water Pumping Stations along Mordialloc Creek

LEVEES

Melbourne Water Levee	Reach	Side	Levee Height	Levee Length	Expected Level of Protection	ANCOLD Hazard Rating	Houses at risk behind Levee	Melway Reference
Mordialloc Creek	Springvale Road to Browns Reserve Pump Station	South	2m (4.1m AHD) upstream to 1m (2.9m AHD) downstream	2.7km	800mm freeboard in 100yr ARI Event	Significant	13	93G5-92H2

Table C5.7 – Melbourne Water Levees in the Mordialloc Creek Catchment in the City of Kingston

COMMAND, CONTROL & COORDINATION

VICSES will assume overall control of the response to flood incidents. Other agencies will be requested to support operations as detailed in this Plan. Control and coordination of a flood incident shall be carried out at the lowest effective level and in accordance with the State Emergency Response Plan (EMMV Part 3). During significant events, VICSES will conduct incident management using multi-agency resources.

FLOOD IMPACTS & REQUIRED ACTIONS

The table below is a breakdown of the number of properties flooded in a 1% AEP (100yr ARI) event. Refer to the following intelligence card/s for Mordialloc Creek & the Dingley Drain for more details.

Land Use Flooded in a 1% AEP Event	Total
Residential	20
Commercial	0
Industrial	3
Public Land	0
Rural	0
Total	23

Table C5.8 - Breakdown of likely land use flooded in the

Mordialloc Creek & Dingley Drain Catchments in Kingston during a 1% AEP event

FLOOD INTELLIGENCE CARD - DINGLEY DRAIN, MORDIALLOC CREEK & WATERWAYS (UNGAUGED)

Version 2 - June 2014



Note: flood intelligence records are approximations. This is because no two floods at a location, even if they peak at the same height, will have identical impacts. Flood intelligence cards detail the relationship between flood magnitude and flood consequences. More details about flood intelligence and its use can be found in the Australian Emergency Management Manuals flood series.

CLOSEST RAIN GAUGE	Braeside
LOCATION	Braeside Park, Governor Road Entrance
MELWAY REF:	93 F1

GAUGE NUMBER	586095
GAUGE TYPE	RAIN
TELEMETRIC/MANUAL	TELEMETRIC

Design Rainfall Depths (mm) – Indication of Possible Flooding	Annual Exceedance Probability	Consequence / Impact	Operational Considerations
10mm in 10 mins; 18mm in 30 mins; 23mm in 1 hour; 30mm in 2 hours; 45mm in 6 hours; or 58mm in 12 hours Note: rainfall depths are a very rough method of estimating flood events and have been used due to the ungagged nature of the catchment. This should be used as a guide only.	20% AEP (5 year ARI)	Community Infrastructure Flooded Braeside Park, Braeside Water Over Road (above 300mm depth) Dingley Drain (Dingley Village & Braeside) Chadree Court, Dingley Village Waterways Mitta Avenue, Waterways	

Design Rainfall Depths (mm) – Indication of Possible Flooding	Annual Exceedance Probability	Consequence / Impact	Operational Considerations
12mm in 10 mins; 20mm in 30 mins; 27mm in 1 hour; 35mm in 2 hours; 52mm in 6 hours; or 66mm in 12 hours Note: rainfall depths are a very rough method of estimating flood events and have been used due to the ungagged nature of the catchment. This should be used as a guide only.	10% AEP (10 year ARI)	Community Infrastructure Flooded • Braeside Park, Braeside Water Over Road (above 300mm depth) Dingley Drain (Dingley Village & Braeside) • Chadree Court, Dingley Village • Governor Road, Braeside near Springvale Road Waterways • Mitta Avenue, Waterways	
15mm in 10 mins; 24mm in 30 mins; 32mm in 1 hour; 41mm in 2 hours; 60mm in 6 hours; or 77mm in 12 hours Note: rainfall depths are a very rough method of estimating flood events and have been used due to the ungagged nature of the catchment. This should be used as a guide only.	5% AEP (20 year ARI)	Community Infrastructure Flooded Braeside Park, Braeside Water Over Road (above 300mm depth) Dingley Drain (Dingley Village & Braeside) Chadree Court, Dingley Village Elliott Crescent, Dingley Village McArdle Street, Dingley Village Sun View Court, Dingley Village Governor Road, Braeside near Springvale Road Waterways Mitta Avenue, Waterways	
18mm in 10 mins; 30mm in 30 mins; 39mm in 1 hour;	2% AEP (50 year ARI)	Community Infrastructure Flooded • Braeside Park, Braeside Water Over Road (above 300mm depth) Dingley Drain (Dingley Village & Braeside)	

Design Rainfall Depths (mm) – Indication of Possible Flooding	Annual Exceedance Probability	Consequence / Impact	Operational Considerations
50mm in 2 hours;		Chadree Court, Dingley Village	
73mm in 6 hours; or		Elliott Crescent, Dingley Village	
92mm in 12 hours		Meadow Court, Dingley Village	
		McArdle Street, Dingley Village	
Note: rainfall depths are a very rough		Sun View Court, Dingley Village	
method of estimating		Governor Road, Braeside near Springvale Road	
flood events and have		Waterways	
been used due to the		Lake King Circle, Waterways	
ungagged nature of the catchment. This		Mitta Avenue, Waterways	
should be used as a guide only.		Bowen Parkway, Waterways	
		Properties Flooded (above 300mm depth) (Properties likely at risk before this Level)	
21mm in 10 mins;	1% AEP (100 year ARI)	23 Properties in Total	
35mm in 30 mins;		Dingley Drain	
44mm in 1 hour;		• 23/52-70, 24/52-70, 50/52-70, 51/52-70, 58/52-70, 108-110, 1/112-114, 2/112-114,	
57mm in 2 hours;		3/112-114 & 4/112-114 Centre Dandenong Road, Dingley Village	
82mm in 6 hours; or		14 Chadree Court, Dingley Village	
104mm in 12 hours		11 & 16-18 Colin Court, Dingley Village	
Martin and of all along the		4, 5, 6, 7 & 8 Elliott Crescent, Dingley Village	
Note: rainfall depths are a very rough		12 & 14 Mcardle Street, Dingley Village	
method of estimating		25-27 Park Way, Braeside	
flood events and have		 1/145-149 & 2/145-149 Woodlands Drive, Braeside 	
been used due to the ungagged nature of		Community Infrastructure Flooded	
the catchment. This should be used as a		 Parts of the Greenwood Village Mews (Retirement Village) on Centre Dandenong Road, Dingley Village flooded 	
guide only.		Braeside Park, Braeside	
		Water Over Road (above 300mm depth)	
		Dingley Drain (Dingley Village & Braeside)	
		Chadree Court, Dingley Village	
		Elliott Crescent, Dingley Village	
		Colin Court, Dingley Village	
		Meadow Court, Dingley Village	
		McArdle Street, Dingley Village	
		Sun View Court, Dingley Village	

Design Rainfall Depths (mm) – Indication of Possible Flooding	Annual Exceedance Probability	Consequence / Impact	Operational Considerations
		Governor Road, Braeside near Springvale Road	
		Waterways	
		Lake King Circle, Waterways	
		Merri Drive, Waterways	
		Waterside Drive, Waterways	
		Mitta Avenue, Waterways	
		Island Point Avenue, Waterways	
		Bowen Parkway, Waterways	

Table C5.9 – Breakdown of possible consequences at various rainfall intensities around Mordialloc Creek and Dingley Drain with operational considerations

APPENDIX C6 – CENTRE SWAMP DRAIN FLOOD EMERGENCY PLAN

OVERVIEW OF FLOODING CONSEQUENCES

The Centre Swamp Drain has a catchment area of 2464 hectares and is bound by the Frankston Railway to the west, by the Mordialloc Creek and Patterson River Levees to the north and south respectively (Centre Swamp Drain Report, Melbourne Water 2012).

Key Infrastructure at risk in the Centre Swamp Drain Catchment is fore mostly Edithvale Road, which begins being overtopped during a 20% AEP (5yr ARI) event and secondarily Thames Promenade, another important thoroughfare in Chelsea expected to overtop during a 1% AEP (100yr ARI) event. Areas of residential properties are also at risk including those on Sherwood Avenue in Chelsea and Mascot Avenue in Bonbeach.

The region was formally a natural wetland and as such has areas of height below mean sea level. Because of this, drainage pumping stations are required to remove stormwater for discharge into Mordialloc Creek and Patterson River. These pumping stations include Browns Road to the north, Edithvale Road in the centre and Centre Swamp Drain to the south. Were any of these pumping stations to fail, flooding impacts would be exacerbated. Details of these scenarios can be found in the Centre Swamp Drain flood report (Melbourne Water, 2012). A number of City of Kingston owned and operated Pumping Stations exist in the region. Their locations are contained within this appendix.

Levees along Mordialloc Creek and Patterson River protect residents adjacent to the waterways to 800mm and 1m freeboard during a 1% AEP event respectively.

The area west of the Centre Swamp Drain is at risk of isolation during an event greater than 1% AEP with limited access routes, those being Nepean Highway to the north and south and Edithvale Road and Thames Promenade to the east.

Areas directly on the coast may experience minor impacts from Port Phillip Bay storm surges during a 1% AEP event.

WARNING TIMES

Whilst there are hydrographic/telemetry stations (river gauges) within the municipality, Melbourne Water does not provide any flood warning service at this point, due to the generally short warning times available.

Hydrographic Monitoring Station	Station No.	Location	Stream Level & Flow Gauge	Rain Gauge	Tide Gauge	Melway Reference
Braeside	586095	Southern end of Braeside Park, 300m from Governor Road, Braeside		✓		93 F1
Patterson River at Patterson Lakes	228383A	Dandenong Creek Trail at the eastern end of the Patterson River Boat Launch Car Park , Patterson Lakes at mouth of the Tidal Canal			√	97 F6

Table C6.1 - Hydrographic Monitoring Stations within the Centre Swamp Drain catchment

These Gauges may provide some warning of expected flooding. See the Melbourne Water website for more information on these gauges: http://www.melbournewater.com.au/waterdata/rainfallandriverleveldata/Pages/Rainfall-and-river-level-new.aspx. It is advised that residents monitor the Bureau of Meteorology's website http://www.bom.gov.au/ and the VicEmergency website https://emergency.vic.gov.au/ or VicSES website https://www.ses.vic.gov.au/ for any thunderstorm, flood or severe weather warnings present for their area.

AREAS AT FLOOD RISK



Figure C6 – Areas of flood risk around the Centre Swamp Drain in the City of Kingston

PROPERTIES AT FLOOD RISK

Properties listed in the table below are at risk from flooding during a 1% AEP event. As more intelligence becomes available, this list may change. This table has been populated based on modelling work as part of the Centre Swamp Drain (Melbourne Water, October 2012) and Kingston City Council flood mapping and risk assessment programs.

Properties at risk from Flooding during a 1% AEP event						
Residential Commer		ial Industrial	Rural	Public Use		
Street No. at Risk	Street	Suburb	Along Melbourne Water Watercourse	Flood Risk Type		
1	Aruma Court	Chelsea	Local Drainage	Flash		
3	Aruma Court	Chelsea	Local Drainage	Flash		
4	Aruma Court	Chelsea	Local Drainage	Flash		
5	Aruma Court	Chelsea	Local Drainage	Flash		
6	Aruma Court	Chelsea	Local Drainage	Flash		
31	Baxter Avenue	Chelsea	Local Drainage	Flash		
33	Baxter Avenue	Chelsea	Local Drainage	Flash		
35	Baxter Avenue	Chelsea	Local Drainage	Flash		
37	Baxter Avenue	Chelsea	Local Drainage	Flash		
39	Baxter Avenue	Chelsea	Local Drainage	Flash		
41	Baxter Avenue	Chelsea	Local Drainage	Flash		
46	Baxter Avenue	Chelsea	Local Drainage	Flash		
48	Baxter Avenue	Chelsea	Local Drainage	Flash		
100	Broadway	Bonbeach	Centre Swamp Drain	Riverine		
37-53	Dolphin Street	Aspendale	Centre Swamp Drain	Riverine		
88-120	Edithvale Road	Edithvale	Centre Swamp Drain	Riverine		
109-115	Edithvale Road	Edithvale	Centre Swamp Drain	Riverine		
120A	Edithvale Road	Edithvale	Centre Swamp Drain	Riverine		
1/38	Embankment Grove	Chelsea	Local Drainage	Flash		
1/40	Embankment Grove	Chelsea	Local Drainage	Flash		
1/42	Embankment Grove	Chelsea	Local Drainage	Flash		
2/42	Embankment Grove	Chelsea	Local Drainage	Flash		
3/42	Embankment Grove	Chelsea	Local Drainage	Flash		
1/44	Embankment Grove	Chelsea	Local Drainage	Flash		
2/44	Embankment Grove	Chelsea	Local Drainage	Flash		
45	Embankment Grove	Chelsea	Local Drainage	Flash		
1/46	Embankment Grove	Chelsea	Local Drainage	Flash		
2/46	Embankment Grove	Chelsea	Local Drainage	Flash		
47	Embankment Grove	Chelsea	Local Drainage	Flash		
1/48	Embankment Grove	Chelsea	Local Drainage	Flash		
2/48	Embankment Grove	Chelsea	Local Drainage	Flash		
3/48	Embankment Grove	Chelsea	Local Drainage	Flash		
4/48	Embankment Grove	Chelsea	Local Drainage	Flash		
5/48	Embankment Grove	Chelsea	Local Drainage	Flash		

Properties	at risk from Flooding duri	ing a 1% AEP event		
Reside	ential Commerc	cial Industrial	Rural	Public Use
Street No. at Risk	Street	Suburb	Along Melbourne Water Watercourse	Flood Risk Type
1/49	Embankment Grove	Chelsea	Local Drainage	Flash
1/50	Embankment Grove	Chelsea	Local Drainage	Flash
2/50	Embankment Grove	Chelsea	Local Drainage	Flash
3/50	Embankment Grove	Chelsea	Local Drainage	Flash
51	Embankment Grove	Chelsea	Local Drainage	Flash
52	Embankment Grove	Chelsea	Local Drainage	Flash
53	Embankment Grove	Chelsea	Local Drainage	Flash
53A	Embankment Grove	Chelsea	Local Drainage	Flash
1/54	Embankment Grove	Chelsea	Local Drainage	Flash
2/54	Embankment Grove	Chelsea	Local Drainage	Flash
55	Embankment Grove	Chelsea	Local Drainage	Flash
1/56	Embankment Grove	Chelsea	Local Drainage	Flash
2/56	Embankment Grove	Chelsea	Local Drainage	Flash
57	Embankment Grove	Chelsea	Local Drainage	Flash
1/58	Embankment Grove	Chelsea	Local Drainage	Flash
2/58	Embankment Grove	Chelsea	Local Drainage	Flash
1/59	Embankment Grove	Chelsea	Local Drainage	Flash
60	Embankment Grove	Chelsea	Local Drainage	Flash
61	Embankment Grove	Chelsea	Local Drainage	Flash
1/62	Embankment Grove	Chelsea	Local Drainage	Flash
1/63-65	Embankment Grove	Chelsea	Local Drainage	Flash
2/63-65	Embankment Grove	Chelsea	Local Drainage	Flash
4/63-65	Embankment Grove	Chelsea	Local Drainage	Flash
5/63-65	Embankment Grove	Chelsea	Local Drainage	Flash
64	Embankment Grove	Chelsea	Local Drainage	Flash
1/66	Embankment Grove	Chelsea	Local Drainage	Flash
2/66	Embankment Grove	Chelsea	Local Drainage	Flash
1/67	Embankment Grove	Chelsea	Local Drainage	Flash
68	Embankment Grove	Chelsea	Local Drainage	Flash
69	Embankment Grove	Chelsea	Local Drainage	Flash
69A	Embankment Grove	Chelsea	Local Drainage	Flash
70	Embankment Grove	Chelsea	Local Drainage	Flash
1/71	Embankment Grove	Chelsea	Local Drainage	Flash
3/71	Embankment Grove	Chelsea	Local Drainage	Flash
73	Embankment Grove	Chelsea	Local Drainage	Flash
75	Embankment Grove	Chelsea	Local Drainage	Flash
112	Fraser Avenue	Edithvale	Centre Swamp Drain	Riverine
112	Fraser Avenue	Edithvale	Centre Swamp Drain	Riverine
26	Inlet Street	Aspendale	Local Drainage	Flash
28	Inlet Street	Aspendale	Local Drainage	Flash
87	Keith Avenue	Edithvale	Local Drainage	Flash
89	Keith Avenue	Edithvale	Local Drainage	Flash
91	Keith Avenue	Edithvale	Local Drainage	Flash
85	Kinross Avenue	Edithvale	Local Drainage	Flash

	at risk from Flooding during			
Residential Commercia		l Industrial	Rural	Public Use
Street No. at Risk	Street	Suburb	Along Melbourne Water Watercourse	Flood Risk Type
87	Kinross Avenue	Edithvale	Local Drainage	Flash
89	Kinross Avenue	Edithvale	Local Drainage	Flash
90	Kinross Avenue	Edithvale	Local Drainage	Flash
91	Kinross Avenue	Edithvale	Local Drainage	Flash
92	Kinross Avenue	Edithvale	Local Drainage	Flash
93	Kinross Avenue	Edithvale	Local Drainage	Flash
95	Kinross Avenue	Edithvale	Local Drainage	Flash
29	Larnook Crescent	Aspendale	Centre Swamp Drain	Riverine
23	Laura Street	Aspendale	Local Drainage	Flash
26	Mary Avenue	Edithvale	Local Drainage	Flash
27	Mary Avenue	Edithvale	Local Drainage	Flash
28	Mary Avenue	Edithvale	Local Drainage	Flash
29	Mary Avenue	Edithvale	Local Drainage	Flash
30	Mary Avenue	Edithvale	Local Drainage	Flash
2/23	Mascot Avenue	Bonbeach	Local Drainage	Flash
25	Mascot Avenue	Bonbeach	Local Drainage	Flash
27	Mascot Avenue	Mascot Avenue Bonbeach		Flash
1/29	Mascot Avenue	Bonbeach	Local Drainage	
31	Mascot Avenue	Bonbeach	Local Drainage	Flash
33	Mascot Avenue	Bonbeach	Local Drainage	Flash
10	Mernda Avenue	Bonbeach	Local Drainage	Flash
12	Mernda Avenue	Bonbeach	Local Drainage	Flash
12	Mulkarra Drive	Chelsea	Local Drainage	Flash
19	Mulkarra Drive	Chelsea	Local Drainage	Flash
21	Mulkarra Drive	Chelsea	Local Drainage	Flash
99	Rae Avenue	Edithvale	Local Drainage	Flash
100	Rae Avenue	Edithvale	Local Drainage	Flash
101A	Rae Avenue	Edithvale	Local Drainage	Flash
101B	Rae Avenue	Edithvale	Local Drainage	Flash
102-104	Rae Avenue	Edithvale	Local Drainage	Flash
103	Rae Avenue	Edithvale	Local Drainage	Flash
1	Scotch Parade	Chelsea	Centre Swamp Drain	Riverin
41A	Scotch Parade	Bonbeach	Centre Swamp Drain	Riverin
2/45	Scotch Parade	Bonbeach	Centre Swamp Drain	Riverine
77	Sherwood Avenue	Chelsea	Centre Swamp Drain	Riverin
79	Sherwood Avenue	Chelsea	Centre Swamp Drain	Riverine
1/81	Sherwood Avenue	Chelsea	Centre Swamp Drain	Riverine
2/81	Sherwood Avenue	Chelsea	Centre Swamp Drain	Riverine
83	Sherwood Avenue	Chelsea	Centre Swamp Drain	Riverine
84	Sherwood Avenue	Chelsea	Centre Swamp Drain	Riverine
85	Sherwood Avenue	Chelsea	Centre Swamp Drain	Riverine
86	Sherwood Avenue	Chelsea	Centre Swamp Drain	Riverine
88B	Sherwood Avenue	Chelsea	Centre Swamp Drain	Riverine
88A	Sherwood Avenue	Chelsea	Centre Swamp Drain	Riverine

Properties	at risk from Flooding during	a 1% AEP event		
Reside	ential Commercia	I Industrial	Rural	Public Use
Street No. at Risk	Street	Suburb	Along Melbourne Water Watercourse	Flood Risk Type
5	Sturdee Street	Chelsea	Centre Swamp Drain	Riverine
2/7	Sturdee Street	Chelsea	Centre Swamp Drain	Riverine
9	Sturdee Street	Chelsea	Centre Swamp Drain	Riverine
10	Sturdee Street	Chelsea	Centre Swamp Drain	Riverine
11	Sturdee Street	Chelsea	Centre Swamp Drain	Riverine
1/68	Swan Walk	Chelsea	Local Drainage	Flash
2/68	Swan Walk	Chelsea	Local Drainage	Flash
3/68	Swan Walk	Chelsea	Local Drainage	Flash
1/69	Swan Walk	Chelsea	Local Drainage	Flash
3/72	Swan Walk	Chelsea	Local Drainage	Flash
4/72	Swan Walk	Chelsea	Local Drainage	Flash
2/59	Thames Promenade	Chelsea	Local Drainage	Flash
1/61	Thames Promenade	Chelsea	Local Drainage	Flash
2/61	Thames Promenade	Chelsea	Local Drainage	Flash
3/61	Thames Promenade	Chelsea	Local Drainage	Flash
4/61	Thames Promenade	Chelsea	Local Drainage	Flash
63	Thames Promenade	Chelsea	Local Drainage	Flash
1/77	Thames Promenade	Chelsea	Centre Swamp Drain	Riverine
79	Thames Promenade	Chelsea	Centre Swamp Drain	Riverine
81	Thames Promenade	Chelsea	Centre Swamp Drain	Riverine
83	Thames Promenade	Chelsea	Centre Swamp Drain	Riverine
84-130	Thames Promenade	Chelsea	Centre Swamp Drain	Riverine
103	Thames Promenade	Chelsea	Centre Swamp Drain	Riverine
105	Thames Promenade	Chelsea	Centre Swamp Drain	Riverine
107	Thames Promenade	Chelsea	Centre Swamp Drain	Riverine
109	Thames Promenade	Chelsea	Centre Swamp Drain	Riverine
111	Thames Promenade	Chelsea	Centre Swamp Drain	Riverine
140-172	Thames Promenade	Chelsea Heights	Centre Swamp Drain	Riverine
1	The Fairway	Bonbeach	Centre Swamp Drain	Riverine
2	Tudor Court	Edithvale	Local Drainage	Flash
6	Tudor Court	Edithvale	Local Drainage	Flash
8	Tudor Court	Edithvale	Local Drainage	Flash
9	Tudor Court	Edithvale	Local Drainage	Flash
10	Tudor Court	Edithvale	Local Drainage	Flash
11	Tudor Court	Edithvale	Local Drainage	Flash
14	Tudor Court	Edithvale	Local Drainage	Flash
16	Tudor Court	Edithvale	Local Drainage	Flash
17	Tudor Court	Edithvale	Local Drainage	Flash
18	Tudor Court	Edithvale	Local Drainage	Flash
20	Tudor Court	Edithvale	Local Drainage	Flash
21	Tudor Court	Edithvale	Local Drainage	Flash
22	Tudor Court	Edithvale	Local Drainage	Flash
23	Tudor Court	Edithvale	Local Drainage	Flash
33	Tudor Court	Edithvale	Local Drainage	Flash

Residential Commerc		Commercial	al Industrial		Rural		Public Use
Street No. at Risk	\$	Street		Suburb	Along Melbor Waterco		Flood Risk Type
35	Tudor Cou	rt	Edithvale		Local Drainage		Flash
37	Tudor Cou	rt	Edithvale		Local Drainage		Flash
39	Tudor Court		Edithvale		Local Drainage		Flash
41	Tudor Court		Edithvale		Local Drainage		Flash
43	Tudor Court		Edithvale		Local Drainage		Flash
45	Tudor Court		Edithvale		Local Drainage		Flash
47	Tudor Court		Edithvale		Local Drainage		Flash
49	Tudor Court		Edithvale		Local Drainage		Flash
51	Tudor Court E		Edithvale		Local Drainage		Flash
53	Tudor Court Edit		Edith	/ale	Local Drainage		Flash
55	Tudor Court Edi		Edith	/ale	Local Drainage		Flash

Table C6.2 - Properties at risk of flooding along the Centre Swamp Drain catchment in the City of Kingston

ISOLATION

Residents in the southern half of the Municipality of Kingston bounded by Mordialloc Creek, Centre Swamp Drain and Patterson Creek are at risk of isolation during a flooding event greater than 1% AEP (100yr ARI). Edithvale Road, an access route to the east will likely be cut during a 10% AEP event, while Thames Promenade the other eastern access route cut during a 1% AEP event. Nepean Highway is the only northern and southern access route if access across the Centre Swamp Drain to the east is cut. While it is expected that the Highway remain open across Mordialloc Creek to the north and Patterson River to the south during a 1% AEP event, a greater than 1% AEP event may restrict access via these points. Nepean Highway may also experience flash flooding with standing water at various points between Mordialloc Creek and Patterson River. Some localised short-duration isolation may occur due to flash flooding.

ESSENTIAL INFRASTRUCTURE

During an event, see the Public Transport Victoria's Website for details on delays or alterations to services. http://ptv.vic.gov.au/live-travel-updates/. A map of Public Transport routes within Kingston is available via the website at: https://static.ptv.vic.gov.au/siteassets/Maps/Localities/PDFs/23 Kingston LAM.pdf

Apart from the roads outlined below, all other essential infrastructure and services areas along the Centre Swamp Drain in Aspendale, Aspendale Gardens, Edithvale, Chelsea, Chelsea Heights, Bonbeach and Part of Patterson Lakes are expected to remain unaffected by flooding during a 1% AEP (100yr ARI) event.

ROAD CLOSURES

The following roads are subject to closure during flooding along the Centre Swamp Drain in Aspendale, Aspendale Gardens, Edithvale, Chelsea, Chelsea Heights, Bonbeach and Part of Patterson Lakes. Check the VicRoads website for more details: http://alerts.vicroads.vic.gov.au/

VicRoads Roads flooded in a 1% AEP event

• Edithvale Road at Edithvale Wetlands crossing, Aspendale Gardens

Table C6.3 – VicRoads Possible Road Closures during a flooding event

Kingston City Council Roads flooded in a 1% AEP event					
ASPENDALE	BONBEACH	BEACH CHELSEA			
Ebb Street	Broadway	Baxter Avenue	Dunscombe Place		
Foam Street	Crampton Square	Dobell Drive	EDITHVALE		
Iluka Avenue	La Perouse Boulevard	Embankment Grove	Fraser Avenue		
Kiewa Court	Mascot Avenue	Mulkarra Drive	Keith Avenue		
Larnook Crescent	Mernda Avenue	Scotch Parade	Kinross Avenue		
Longbeach Close	Royal Road	Sherwood Avenue	Randal Avenue		
Mill Street		Thames Promenade	Tudor Court		
Nirringa Avenue					
Wanda Court					

Table C6.4 – Kingston City Council Possible Road Closures during a flooding event

FLOOD MITIGATION

RETARDING BASINS

Melbourne Water Retarding Basin	On Drain/ Waterway	Area	Storage Capacity	Spillway Crest Level	Full Supply Level	Embankment Crest Level	ANCOLD Hazard Rating	Houses In Flow Path (dam breach)	Melway Reference
Browns Reserve	Centre Swamp Drain	22,680m ²	~100ML	N/A	Unavailable	2.3m AHD	Very Low	0	92J2

Table C6.5 – Melbourne Water Retarding Basins within the Centre Swamp Drain catchment in the City of Kingston

PUMPING STATIONS

Melbourne Water Pumping Station	On Drain / Waterway	Location	No. of Pumps	Capacity	Trigger Levels (Start and Stop)	Melway Reference
Browns Reserve	Centre Swamp Drain Edithvale Road to Mordialloc Creek	Browns Reserve near convergence with Mordialloc Creek in Aspendale	3	Pump 1(A): 5ML/day (Auto) Pump 2(B): 125ML/day (Auto) Pump 3(C): 250ML/day (Manual)	Pump 1: -2.13m AHD to -1.53m AHD Pump 2: -1.53m AHD to -0.63m AHD Pump 3: -0.48m AHD to -2.77m AHD	92H2
Edithvale Wetlands	Centre Swamp Drain, Edithvale Wetlands (Environmental)	Edithvale Road, Edithvale	1	Unavailable	Unavailable	93D8
Centre Swamp Drain	Centre Swamp Drain, Wetlands over Levee to Patterson River	Wannarkladdin Wetlands, Bonbeach at convergence with Patterson River	5	Minor Pumps 1-2: 11ML/day Main Pumps 1-3: 90ML/day Total: 268ML/day	Unknown. Failure may result in major flooding impacting ~1000 properties	97G4

Table C6.6 – Melbourne Water Pumping Stations along the Centre Swamp Drain

Kingston City Council Pumping Station	Suburb	No. of Pumps	Capacity
Fowler Stand Glenola Road	Chelsea	1	200L/s
Wells Road	Aspendale	1	200L/s
The Fairway	Bonbeach	2	200L/s

Table C6.7 – Kingston City Pumping Stations along the Centre Swamp Drain

LEVEES

Melbourne Water Levee	Reach	Side	Levee Height	Levee Length	Expected Level of Protection	ANCOLD Hazard Rating	Houses at risk behind Levee	Melway Reference
Mordialloc Creek	Springvale Road to Browns Reserve Pump Station	South	2m (4.1m AHD) upstream to 1m (2.9m AHD) downstream	2.7km	800mm freeboard in 100yr ARI Event	Significant	13	93G5-92H2
Patterson River	Mornington Peninsula Freeway to Seawall	North	4.0m (5.4m AHD) upstream to (2.73m AHD) downstream	2.8km	1m freeboard in 100yr ARI Event	High A	407	97J3-97C7

Table C6.8 – Melbourne Water Levees in the Centre Swamp Drain Catchment in the City of Kingston

SEWERAGE INFRASTRUCTURE

SEWER PUMPING STATIONS

	Melbourne Water Pumping Station	On Drain / Waterway	Location	Melway Reference
E	Bondi Road Pumping Station	Local Drainage	South side of Bondi Road, Bonbeach	97E3

Table C6.9 - Sewer Pumping Stations within the Centre Swamp Drain Catchment in the City of Kingston

COMMAND, CONTROL & COORDINATION

VICSES will assume overall control of the response to flood incidents. Other agencies will be requested to support operations as detailed in this Plan. Control and coordination of a flood incident shall be carried out at the lowest effective level and in accordance with the State Emergency Response Plan (EMMV Part 3). During significant events, VICSES will conduct incident management using multi-agency resources.

FLOOD IMPACTS & REQUIRED ACTIONS

The table below is a breakdown of the number of properties flooded in a 1% AEP (100yr ARI) event. Refer to the following intelligence card for Centre Swamp Drain for more details.

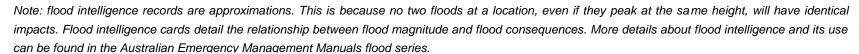
Land Use Flooded in a 1% AEP Event	Total
Residential	167
Commercial	4
Industrial	0
Public Land	6
Rural	0
Total	177

Table C6.10 – Breakdown of likely land use flooded in the Centre Swamp Drain Catchment in Kingston during a 1% AEP event

City Of Kingston Flood Emergency Plan – A Sub-Plan of the MEMP Version September 2017

FLOOD INTELLIGENCE CARD - CENTRE SWAMP DRAIN (UNGAUGED)

Version 3 - September 2017





This Flood Intelligence Card publication is presented by the Victoria State Emergency Service for the purpose of disseminating emergency management information. The contents of the information have not been independently verified by the Victoria State Emergency Service. No liability is accepted for any damage, loss or injury caused by errors or omissions in this information or for any action taken by any person in reliance upon it.

CLOSEST RAIN GAUGE	Braeside
LOCATION	Braeside Park, Governor Road Entrance
MELWAY REF:	93 F1

GAUGE NUMBER	586095
GAUGE TYPE	Rain
TELEMETRIC/MANUAL	Telemetric

Design Rainfall Depths (mm) – Indication of Possible Flooding	Annual Exceedance Probability (% AEP)	Consequence / Impact	Operational Considerations
10mm in 10 mins; 18mm in 30 mins; 23mm in 1 hour; 30mm in 2 hours; 45mm in 6 hours; or 58mm in 12 hours Note: rainfall depths are a very rough method of estimating flood events and have been used due to the ungagged nature of the catchment. This should be used as a guide only.	20% AEP (5 year ARI) (0.65m AHD)	 Community Infrastructure Flooded Bike/Pedestrian Path along Centre Swamp Drain flooded at various points from Connewarra Avenue, Aspendale to Ella Grove, Edithvale Bike/Pedestrian Path along the Edithvale Wetlands flooded at various points from Connewarra Avenue, Aspendale to Endeavour Drive, Chelsea Heights Edithvale Road bike/pedestrian path flooded at Edithvale Wetlands Chelsea Public Golf Course on Edithvale Road, Edithvale flooded Chelsea Pony Club on Broadway, Bonbeach flooded Bike/Pedestrian Path along Centre Swamp Drain flooded at various points from Bicentennial Park, Chelsea to Crampton Square, Bonbeach Essential Infrastructure Drainage Pump Station at Browns Reserve in operation (Manual Pump 3(C)) Environmental Pump Station located the Edithvale Wetlands may be in operation Drainage Pump Station (Centre Swamp Drain) at Wannarkladdin Wetlands likely to be in operation (trigger level unknown) Water Over Road 	
		Edithvale Road at Edithvale Wetlands crossing, Aspendale Gardens flooded at	

Design Rainfall Depths (mm) – Indication of Possible Flooding	Annual Exceedance Probability (% AEP)	Consequence / Impact	Operational Considerations
		lowest point	
12mm in 10 mins; 20mm in 30 mins; 27mm in 1 hour; 35mm in 2 hours; 52mm in 6 hours; or 66mm in 12 hours Note: rainfall depths are a very rough method of estimating flood events and have been used due to the ungagged nature of the catchment. This should be used as a guide only.	10% AEP (10 year ARI) (0.85m AHD)	Water Over Road Increased flooding on Edithvale Road at Edithvale Wetlands crossing, Aspendale Gardens	
15mm in 10 mins; 24mm in 30 mins; 32mm in 1 hour; 41mm in 2 hours; 60mm in 6 hours; or 77mm in 12 hours Note: rainfall depths are a very rough method of estimating flood events and have been used due to the ungagged nature of the catchment. This should be used as a guide only.	5% AEP (20 year ARI) (1.10m AHD)	 Community Infrastructure Flooded Rossdale Golf Club on Sixth Avenue, Aspendale with flooding in parts Patterson River Country Club, The Fairway, Bonbeach with flooding in parts Water Over Road Edithvale Road at Edithvale Wetlands crossing, Aspendale Gardens expected to be flooded with significant depths Sherwood Avenue, Chelsea 	
18mm in 10 mins; 30mm in 30 mins;	2% AEP (50 year ARI) (1.35m AHD)	Community Infrastructure Flooded Chelsea Heights Tennis Club on Thames Promenade, Chelsea Heights Beazley Reserve on Thames Promenade, Chelsea Heights	

Design Rainfall Depths (mm) – Indication of Possible Flooding	Annual Exceedance Probability (% AEP)	Consequence / Impact	Operational Considerations
39mm in 1 hour; 50mm in 2 hours; 73mm in 6 hours; or 92mm in 12 hours Note: rainfall depths are a very rough method of estimating flood events and have been used due to the ungagged nature of the catchment. This should be used as a quide only.		 Chelsea Sportswomen's Centre car-park on Sturdee Street, Chelsea Water Over Road Kinross Avenue, Edithvale Fraser Avenue, Edithvale east of Munro Avenue Dunscombe Place, Chelsea Heights Baxter Avenue, Chelsea Scotch Parade, Chelsea at Chelsea Bicentennial Park La Perouse Boulevard, Bonbeach 	
21mm in 10 mins; 35mm in 30 mins; 44mm in 1 hour; 57mm in 2 hours; 82mm in 6 hours; or 104mm in 12 hours Note: rainfall depths are a very rough method of estimating flood events and have been used due to the ungagged nature of the catchment. This should be used as a guide only.	1% AEP (100 year ARI) (1.55m AHD)	Properties at Flood Risk (Properties likely at risk before this Level) 177 Properties in Total Centre Swamp Drain 100 Broadway, Bonbeach 37-53 Dolphin Street, Aspendale 88-120, 109-115 & 120A Edithvale Road, Edithvale 112 & 112 Fraser Avenue, Edithvale 29 Larnook Crescent, Aspendale 1, 41A & 2/45 Scotch Parade, Chelsea 77, 79, 1/81, 2/81, 83, 84, 85, 86, 88B & 88A Sherwood Avenue, Chelsea 5, 2/7, 9, 10 & 11 Sturdee Street, Chelsea 1/77, 79, 81, 83, 84-130, 103, 105, 107, 109, 111 & 140-172 Thames Promenade, Chelsea 1 The Fairway, Bonbeach Local Drainage 1, 3, 4, 5 & 6 Aruma Court, Chelsea 31, 33, 35, 37, 39, 41, 46 & 48 Baxter Avenue, Chelsea 1/38, 1/40, 1/42, 2/42, 3/42, 1/44, 2/44, 45, 1/46, 2/46, 47, Units 1-5/48, 1/49, Units 1-3/50, 51, 52, 53, 53A, 1/54, 2/54, 55, 1/56, 2/56, 57, 1/58, 2/58, 1/59, 60, 61, 1/62, Units 1-2/63-65, Units 4-5/63-65, 64, 1/66, 2/66, 1/67, 68, 69, 69A, 70, 1/71, 3/71, 73 & 75 Embankment Grove, Chelsea 26 & 28 Inlet Street, Aspendale	

Design Rainfall Depths (mm) – Indication of Possible Flooding	Annual Exceedance Probability (% AEP)	Consequence / Impact	Operational Considerations
		85, 87, 89, 90, 91, 92, 93 & 95 Kinross Avenue, Edithvale 32 Laura Street, Amendela	
		23 Laura Street, Aspendale 36 27 38 39 8 30 Mary Avenue, Edithyrole	
		 26, 27, 28, 29 & 30 Mary Avenue, Edithvale 2/23, 25, 27, 1/29, 31 & 33 Mascot Avenue, Bonbeach 	
		10 & 12 Mernda Avenue, Bonbeach	
		12, 19 & 21 Mulkarra Drive, Chelsea	
		 99, 100, 101A, 101B, 102-104 & 103 Rae Avenue, Edithvale 	
		1/68, 2/68, 3/68, 1/69, 3/72 & 4/72 Swan Walk, Chelsea	
		• 2/59, 1/61, 2/61, 3/61, 4/61 & 63 Thames Promenade, Chelsea	
		• 2, 6, 8, 9, 10, 11, 14, 16, 17, 18, 20, 21, 22, 23, 33, 35, 37, 39, 41, 43, 45, 47, 49, 51, 53 & 55 Tudor Court, Edithvale	
		Community Infrastructure Flooded	
		St Louis de Montfort's School on Dolphin Avenue, Aspendale	
		Aspendale Primary School's sports grounds on Laura Street, Aspendale	
		Iluka Reserve on Iluka Avenue, Aspendale	
		Kingston Parks & Gardens Depot on Scotch Parade, Bonbeach	
		Edithvale Bowling Club on Edithvale Road, Edithvale	
		Edithvale Recreation Reserve on Edithvale Road, Edithvale	
		Discovery Holiday Park Chelsea on Central Drive, Bonbeach flooded in parts near Broadway	
		Water Over Road	
		Mill Street, Aspendale at Aspendale	
		Ebb Street, Aspendale	
		Foam Street, Aspendale	
		Longbeach Close, Aspendale	
		Larnook Crescent, Aspendale	
		Iluka Avenue, Aspendale	
		Wanda Court, Aspendale	
		Kiewa Court, Aspendale	
		Nirringa Avenue, Aspendale	
		Tudor Court, Edithvale	
		Keith Avenue, Edithvale east of Montrose Avenue	
		Randal Avenue, Edithvale	
		Dobell Drive, Chelsea	
		Embankment Grove, Chelsea at Baxter Avenue	

Design Rainfall Depths (mm) – Indication of Possible Flooding	Annual Exceedance Probability (% AEP)	Consequence / Impact	Operational Considerations
		 Mulkarra Drive, Chelsea Thames Promenade, Chelsea from Scotch Parade to First Avenue, Chelsea Heights 	
		Broadway, Bonbeach east of Scotch Parade	
		Royal Road, Bonbeach east of Scotch Parade	
		Mernda Avenue, Bonbeach	
		Mascot Avenue, Bonbeach	
		Crampton Square, Bonbeach	

APPENDIX C7 - PATTERSON LAKES FLOOD EMERGENCY PLAN

OVERVIEW OF FLOODING CONSEQUENCES

Patterson Lakes and Carrum are bounded by the Patterson River Levee to the north, Mornington Peninsula Freeway to the east and Eel Race Drain levee to the south. The area comprises part of the former Edithvale & Seaford wetlands and because of this some areas were below mean sea level. These areas have been converted into a series of man-made lakes which help control flooding to the residential and commercial parts of the region. Most residential properties in Patterson Lakes have been built above the 1% AEP (100yr ARI) flood level, however older properties in Carrum are at risk at this level from flooding along the Whatley's Drain.

Key Infrastructure at risk in Patterson Lakes and Carrum Thompson Road and McLeod Road which provide an important access route to residents in the area, while residents along Canberra Street & Valetta Street are also of concern.

Other Key Infrastructure in the region comprises of three tidal gates along Patterson River which help block tidal flows coming up Patterson River from entering the residential areas of Patterson Lakes. Levees exist along the length of Patterson River and Eel Race Drain, protecting residents with a 1m freeboard from Patterson River during a 1% AEP event and events higher than 1% AEP events from Eel Race Drain. A number of Melbourne Water and Council owned Pumping Stations are located along Patterson River and Eel Race Drain which help transport stormwater over the levees along these waterways. Were any of these Tidal Gates, Levees or Pumping Stations fail, major impacts could be experienced with approx. 4,000 properties located in Patterson Lakes and Carrum and up to 3,000 properties approximately potentially impacted.

WARNING TIMES

Warnings are available for flooding expected along Patterson River at Patterson Lakes. For other hydrographic/telemetry (river gauges) within the Municipality, Melbourne Water does not provide any flood warning service at this point, due to the generally short warning times available.

Hydrographic Monitoring Station	Station No.	Location	Stream Level & Flow Gauge	Rain Gauge	Tide Gauge	Melway Reference
Dandenong Creek at Keysborough	228356B	East side of the channel, along the Bicycle / Walking Trail under the Eastlink Bridge. 400m south of Arkwright Drive, Dandenong South	✓	✓		94 H5
Eel Race Drain at Seaford North	228371A	Pedestrian Crossing along Riviera Street, Seaford	✓	✓		97 D11
Patterson River at Patterson Lakes	228383A	Dandenong Creek Trail at the eastern end of the Patterson River Boat Launch Car Park , Patterson Lakes at mouth of the Tidal Canal			√	97 F6

Table C7.1 – Hydrographic Monitoring Stations the Patterson River and Eel Race Drain catchments

										these gauges:
Bureau	of Mete	eorology's	website	http://www	v.bom.gov.a	<u>au/</u> and t	he VicEme	osite <u>https:/e</u>		icSES website

AREAS OF FLOOD RISK



Figure C7 – Areas affected around Patterson Lakes in the City of Kingston

PROPERTIES AT FLOOD RISK

Properties listed in the table below are at risk from flooding during a 1% AEP event. As more intelligence becomes available, this list may change. This table has been populated based on modelling work as part of the Patterson Lakes (Melbourne Water, July 2001) and the Kingston City Council flood mapping and risk assessment programs.

This Property Flood Risk Table is presented by the Victoria State Emergency Service for the purpose of disseminating emergency management information. The contents of the information have not been independently verified by the Victoria State Emergency Service. No liability is accepted for any damage, loss or injury caused by errors or omissions in this information or for any action taken by any person in reliance upon it.

Properties at ris	sk from Flooding during a	1% AEP event		
Residentia	l Commercial	Industrial	Rural P	ublic Use
Street No. at Risk	Street	Suburb	Along Melbourne Water Watercourse	Flood Risk Type
2	Canberra Street	Carrum	Whatley's Drain	Flash
3	Canberra Street	Patterson Lakes	Whatley's Drain	Flash
1/4	Canberra Street	Carrum	Whatley's Drain	Flash
2/4	Canberra Street	Carrum	Whatley's Drain	Flash
3/4	Canberra Street	Carrum	Whatley's Drain	Flash
1/5	Canberra Street	Patterson Lakes	Whatley's Drain	Flash
2/5	Canberra Street	Patterson Lakes	Whatley's Drain	Flash
6-8	Canberra Street	Carrum	Whatley's Drain	Flash
1/7	Canberra Street	Patterson Lakes	Whatley's Drain	Flash
2/7	Canberra Street	Patterson Lakes	Whatley's Drain	Flash
9	Canberra Street	Patterson Lakes	Whatley's Drain	Flash
10B	Canberra Street	Carrum	Whatley's Drain	Flash
10A	Canberra Street	Carrum	Whatley's Drain	Flash
11	Canberra Street	Patterson Lakes	Whatley's Drain	Flash
1/12	Canberra Street	Carrum	Whatley's Drain	Flash
2/12	Canberra Street	Carrum	Whatley's Drain	Flash
13	Canberra Street	Patterson Lakes	Whatley's Drain	Flash
13A	Canberra Street	Patterson Lakes	Whatley's Drain	Flash
1/14	Canberra Street	Carrum	Whatley's Drain	Flash
2/14	Canberra Street	Carrum	Whatley's Drain	Flash
3/14	Canberra Street	Carrum	Whatley's Drain	Flash
1/15	Canberra Street	Patterson Lakes	Whatley's Drain	Flash
2/15	Canberra Street	Patterson Lakes	Whatley's Drain	Flash
3/15	Canberra Street	Patterson Lakes	Whatley's Drain	Flash
16	Canberra Street	Carrum	Whatley's Drain	Flash
16A	Canberra Street	Carrum	Whatley's Drain	Flash
1/17	Canberra Street	Patterson Lakes	Whatley's Drain	Flash
2/17	Canberra Street	Patterson Lakes	Whatley's Drain	Flash
3/17	Canberra Street	Patterson Lakes	Whatley's Drain	Flash
4/17	Canberra Street	Patterson Lakes	Whatley's Drain	Flash
1/18	Canberra Street	Carrum	Whatley's Drain	Flash
2/18	Canberra Street	Carrum	Whatley's Drain	Flash
3/18	Canberra Street	Carrum	Whatley's Drain	Flash
20	Canberra Street	Carrum	Whatley's Drain	Flash
20A	Canberra Street	Carrum	Whatley's Drain	Flash
1/21-23	Canberra Street	Patterson Lakes	Whatley's Drain	Flash
2/21-23	Canberra Street	Patterson Lakes	Whatley's Drain	Flash
3/21-23	Canberra Street	Patterson Lakes	Whatley's Drain	Flash

Residentia	Commercial	Industrial	Rural P	Public Use	
Street No. at Risk	Street	Suburb	Along Melbourne Water Watercourse	Flood Risk Type	
4/21-23	Canberra Street	Patterson Lakes	Whatley's Drain	Flash	
5/21-23	Canberra Street	Patterson Lakes	Whatley's Drain	Flash	
6/21-23	Canberra Street	Patterson Lakes	Whatley's Drain	Flash	
1/22	Canberra Street	Carrum	Whatley's Drain	Flash	
2/22	Canberra Street	Carrum	Whatley's Drain	Flash	
3/22	Canberra Street	Carrum	Whatley's Drain	Flash	
1/24	Canberra Street	Carrum	Whatley's Drain	Flash	
2/24	Canberra Street	Carrum	Whatley's Drain	Flash	
25B	Canberra Street	Patterson Lakes	Whatley's Drain	Flash	
26	Canberra Street	Carrum	Whatley's Drain	Flash	
27A	Canberra Street	Patterson Lakes	Whatley's Drain	Flash	
27B	Canberra Street	Patterson Lakes	Whatley's Drain	Flash	
1/28-30	Canberra Street	Carrum	Whatley's Drain	Flash	
2/28-30	Canberra Street	Carrum	Whatley's Drain	Flash	
3/28-30	Canberra Street	Carrum	Whatley's Drain	Flash	
4/28-30	Canberra Street	Carrum	Whatley's Drain	Flash	
5/28-30	Canberra Street	Carrum	Whatley's Drain	Flash	
2/29	Canberra Street	Patterson Lakes	Whatley's Drain	Flash	
30	Canberra Street	Carrum	Whatley's Drain	Flash	
1/31-33	Canberra Street	Patterson Lakes	Whatley's Drain	Flash	
2/31-33	Canberra Street	Patterson Lakes		Flash	
			Whatley's Drain		
3/31-33	Canberra Street	Patterson Lakes	Whatley's Drain	Flash	
4/31-33	Canberra Street	Patterson Lakes	Whatley's Drain	Flash	
5/31-33	Canberra Street	Patterson Lakes	Whatley's Drain	Flash	
6/31-33	Canberra Street	Patterson Lakes	Whatley's Drain	Flash	
7/31-33	Canberra Street	Patterson Lakes	Whatley's Drain	Flash	
32	Canberra Street	Carrum	Whatley's Drain	Flash	
32A	Canberra Street	Carrum	Whatley's Drain	Flash	
1/34	Canberra Street	Carrum	Whatley's Drain	Flash	
2/34	Canberra Street	Carrum	Whatley's Drain	Flash	
3/34	Canberra Street	Carrum	Whatley's Drain	Flash	
1/35	Canberra Street	Patterson Lakes	Whatley's Drain	Flash	
2/35	Canberra Street	Patterson Lakes	Whatley's Drain	Flash	
3/35	Canberra Street	Patterson Lakes	Whatley's Drain	Flash	
4/35	Canberra Street	Patterson Lakes	Whatley's Drain	Flash	
5/35	Canberra Street	Patterson Lakes	Whatley's Drain	Flash	
6/35	Canberra Street	Patterson Lakes	Whatley's Drain	Flash	
7/35	Canberra Street	Patterson Lakes	Whatley's Drain	Flash	
1/36	Canberra Street	Carrum	Whatley's Drain	Flash	
2/36	Canberra Street	Carrum	Whatley's Drain	Flash	
3/36	Canberra Street	Carrum	Whatley's Drain	Flash	
37	Canberra Street	Patterson Lakes	Whatley's Drain	Flash	
38	Canberra Street	Carrum	Whatley's Drain	Flash	
1/39	Canberra Street	Patterson Lakes	Whatley's Drain	Flash	
2/39	Canberra Street	Patterson Lakes	Whatley's Drain	Flash	
3/39	Canberra Street	Patterson Lakes	Whatley's Drain	Flash	
4/39	Canberra Street	Patterson Lakes	Whatley's Drain	Flash	
2-6	Church Road	Carrum	Local Drainage	Flash	
19	Dahmen Street	Carrum	Local Drainage	Flash	

Residentia	ol Commercial	Industrial	Rural P	Public Use		
Street No. at Risk	Street	Suburb	b Along Melbourne Water Watercourse			
1/21	Dahmen Street	Carrum	Local Drainage	Flash		
2/21	Dahmen Street	Carrum	Local Drainage	Flash		
23	Dahmen Street	Carrum	Local Drainage	Flash		
25	Dahmen Street	Carrum	Local Drainage	Flash		
30	Dahmen Street	Carrum	Local Drainage	Flash		
32	Dahmen Street	Carrum	Local Drainage	Flash		
34	Dahmen Street	Carrum	Local Drainage	Flash		
36	Dahmen Street	Carrum	Local Drainage	Flash		
38	Dahmen Street	Carrum	Local Drainage	Flash		
5	Dyson Road	Carrum	Whatley's Drain	Flash		
9	Dyson Road	Carrum	Whatley's Drain	Flash		
17	Dyson Road	Carrum	Whatley's Drain	Flash		
3	Eel Race Road	Carrum	Local Drainage	Flash		
5	Eel Race Road	Carrum	Local Drainage	Flash		
16B	Graham Road	Carrum	Whatley's Drain	Flash		
16A	Graham Road	Carrum	Whatley's Drain	Flash		
18	Graham Road	Carrum	Whatley's Drain	Flash		
1/19	Graham Road	Carrum	Whatley's Drain	Flash		
1/19	Graham Road	Carrum	·	Flash		
			Whatley's Drain			
2/21	Graham Road	Carrum	Whatley's Drain	Flash		
3/21	Graham Road	Carrum	Whatley's Drain	Flash		
4/21	Graham Road	Carrum	Whatley's Drain	Flash		
24-40	Graham Road	Carrum	Whatley's Drain	Flash		
24A	Graham Road	Carrum	Whatley's Drain	Flash		
1	Kipling Street	Carrum	Local Drainage	Flash		
2	Kipling Street	Carrum	Local Drainage	Flash		
1	Lewellin Grove	Carrum	Local Drainage	Flash		
2B	Lewellin Grove	Carrum	Local Drainage	Flash		
3	Lewellin Grove	Carrum	Local Drainage	Flash		
18	Mcleod Road	Carrum	Local Drainage	Flash		
20	Mcleod Road	Carrum	Local Drainage	Flash		
22	Mcleod Road	Carrum	Local Drainage	Flash		
43B	Mcleod Road	Carrum	Whatley's Drain	Flash		
43A	Mcleod Road	Carrum	Whatley's Drain	Flash		
51	Mcleod Road	Carrum	Local Drainage	Flash		
53	Mcleod Road	Carrum	Local Drainage	Flash		
55	Mcleod Road	Carrum	Local Drainage	Flash		
57	Mcleod Road	Carrum	Local Drainage	Flash		
59	Mcleod Road	Carrum	Local Drainage	Flash		
1/61	Mcleod Road	Carrum	Local Drainage	Flash		
2/61	Mcleod Road	Carrum	Local Drainage	Flash		
3/63	Mcleod Road	Carrum	Local Drainage	Flash		
65	Mcleod Road	Carrum	Local Drainage	Flash		
67	Mcleod Road	Carrum	Local Drainage	Flash		
69	Mcleod Road	Carrum	Local Drainage	Flash		
2/71	Mcleod Road	Carrum	Local Drainage	Flash		
73	Mcleod Road	Carrum	Local Drainage	Flash		
85	Mcleod Road	Carrum	Local Drainage	Flash		
87	Mcleod Road	Carrum	Local Drainage	Flash		

Residentia	l Commercial	Industrial	Rural P	Public Use	
Street No. at Risk	Street	Suburb	Along Melbourne Water Watercourse	Flood Risk Type	
1/89	Mcleod Road	Carrum	Local Drainage	Flash	
2/89	Mcleod Road	Carrum	Local Drainage	Flash	
91	Mcleod Road	Carrum	Local Drainage	Flash	
93	Mcleod Road	Carrum	Local Drainage	Flash	
4	Melaleuca Drive	Carrum	Whatley's Drain	Flash	
6	Melaleuca Drive	Carrum	Whatley's Drain	Flash	
8	Melaleuca Drive	Carrum	Whatley's Drain	Flash	
10	Melaleuca Drive	Carrum	Whatley's Drain	Flash	
12	Melaleuca Drive	Carrum	Whatley's Drain	Flash	
1/14-16	Melaleuca Drive	Carrum	Whatley's Drain	Flash	
2/14-16	Melaleuca Drive	Carrum	Whatley's Drain	Flash	
3/14-16	Melaleuca Drive	Carrum	Whatley's Drain	Flash	
4/14-16	Melaleuca Drive	Carrum	Whatley's Drain	Flash	
5/14-16	Melaleuca Drive	Carrum	Whatley's Drain	Flash	
1/18	Melaleuca Drive	Carrum	Whatley's Drain	Flash	
2/18	Melaleuca Drive	Carrum	Whatley's Drain	Flash	
3/18	Melaleuca Drive	Carrum	Whatley's Drain	Flash	
4/18	Melaleuca Drive	Carrum	Whatley's Drain	Flash	
20	Melaleuca Drive	Carrum	·	Flash	
22B			Whatley's Drain		
	Melaleuca Drive	Carrum	Whatley's Drain	Flash	
22A	Melaleuca Drive	Carrum	Whatley's Drain	Flash	
24	Melaleuca Drive	Carrum	Whatley's Drain	Flash	
26	Melaleuca Drive	Carrum	Whatley's Drain	Flash	
28	Melaleuca Drive	Carrum	Whatley's Drain	Flash	
30	Melaleuca Drive	Carrum	Whatley's Drain	Flash	
32	Melaleuca Drive	Carrum	Whatley's Drain	Flash	
33	Melaleuca Drive	Carrum	Local Drainage	Flash	
34	Melaleuca Drive	Carrum	Whatley's Drain	Flash	
2/36	Melaleuca Drive	Carrum	Whatley's Drain	Flash	
3/36	Melaleuca Drive	Carrum	Whatley's Drain	Flash	
4/36	Melaleuca Drive	Carrum	Whatley's Drain	Flash	
5/36	Melaleuca Drive	Carrum	Whatley's Drain	Flash	
6/36	Melaleuca Drive	Carrum	Whatley's Drain	Flash	
7/36	Melaleuca Drive	Carrum	Whatley's Drain	Flash	
4A	Millicent Avenue	Carrum	Whatley's Drain	Flash	
3/10	Millicent Avenue	Carrum	Whatley's Drain	Flash	
15	Millicent Avenue	Carrum	Whatley's Drain	Flash	
1/4	Myola Street	Carrum	Whatley's Drain	Flash	
1/5	Myola Street	Carrum	Whatley's Drain	Flash	
2/5	Myola Street	Carrum	Whatley's Drain	Flash	
6	Myola Street	Carrum	Whatley's Drain	Flash	
1/7	Myola Street	Carrum	Whatley's Drain	Flash	
2/7	Myola Street	Carrum	Whatley's Drain	Flash	
3/7	Myola Street	Carrum	Whatley's Drain	Flash	
8	Myola Street	Carrum	Whatley's Drain	Flash	
9	Myola Street	Carrum	Whatley's Drain	Flash	
1/10-12	Myola Street	Carrum	Whatley's Drain	Flash	
6/10-12	Myola Street	Carrum	Whatley's Drain	Flash	
1/11	Myola Street	Carrum	Whatley's Drain	Flash	

Residentia	l Commercial	Industrial	Rural P	Public Use	
Street No. at Risk	Street	Suburb	Along Melbourne Water Watercourse	Flood Risk Type	
2/11	Myola Street	Carrum	Whatley's Drain	Flash	
13A	Myola Street	Carrum	Whatley's Drain	Flash	
13B	Myola Street	Carrum	Whatley's Drain	Flash	
13C	Myola Street	Carrum	Whatley's Drain	Flash	
1/14	Myola Street	Carrum	Whatley's Drain	Flash	
15	Myola Street	Carrum	Whatley's Drain	Flash	
1/17	Myola Street	Carrum	Whatley's Drain	Flash	
2/17	Myola Street	Carrum	Whatley's Drain	Flash	
1/18-20	Myola Street	Carrum	Whatley's Drain	Flash	
7/18-20	Myola Street	Carrum	Whatley's Drain	Flash	
1/19	Myola Street	Carrum	Whatley's Drain	Flash	
2/19	Myola Street	Carrum	Whatley's Drain	Flash	
21	Myola Street	Carrum	Whatley's Drain	Flash	
21A	Myola Street	Carrum	Whatley's Drain	Flash	
3/22	Myola Street	Carrum	Whatley's Drain	Flash	
1/23	Myola Street	Carrum		Flash	
2/23	,		Whatley's Drain	Flash	
	Myola Street	Carrum	Whatley's Drain		
3/23	Myola Street	Carrum	Whatley's Drain	Flash	
24	Myola Street	Carrum	Whatley's Drain	Flash	
1/25	Myola Street	Carrum	Whatley's Drain	Flash	
2/25	Myola Street	Carrum	Whatley's Drain	Flash	
3/25	Myola Street	Carrum	Whatley's Drain	Flash	
1/26	Myola Street	Carrum	Whatley's Drain	Flash	
2/26	Myola Street	Carrum	Whatley's Drain	Flash	
27	Myola Street	Carrum	Whatley's Drain	Flash	
1/28	Myola Street	Carrum	Whatley's Drain	Flash	
2/28	Myola Street	Carrum	Whatley's Drain	Flash	
3/28	Myola Street	Carrum	Whatley's Drain	Flash	
1/29	Myola Street	Carrum	Whatley's Drain	Flash	
2/29	Myola Street	Carrum	Whatley's Drain	Flash	
3/29	Myola Street	Carrum	Whatley's Drain	Flash	
3/30	Myola Street	Carrum	Whatley's Drain	Flash	
1/31-33	Myola Street	Carrum	Whatley's Drain	Flash	
2/31-33	Myola Street	Carrum	Whatley's Drain	Flash	
3/31-33	Myola Street	Carrum	Whatley's Drain	Flash	
4/31-33	Myola Street	Carrum	Whatley's Drain	Flash	
5/31-33	Myola Street	Carrum	Whatley's Drain	Flash	
6/31-33	Myola Street	Carrum	Whatley's Drain	Flash	
7/31-33	Myola Street	Carrum	Whatley's Drain	Flash	
1/32	Myola Street	Carrum	Whatley's Drain	Flash	
2/32	Myola Street	Carrum	Whatley's Drain	Flash	
3/32	Myola Street	Carrum	Whatley's Drain	Flash	
1/34	Myola Street	Carrum	Whatley's Drain	Flash	
2/34	Myola Street	Carrum	Whatley's Drain	Flash	
1/35	Myola Street	Carrum	Whatley's Drain	Flash	
2/35	Myola Street	Carrum	Whatley's Drain	Flash	
1	Rigby Street	Carrum	Whatley's Drain	Flash	
1B	Rigby Street	Carrum	Whatley's Drain	Flash	
1A	Rigby Street	Carrum	Whatley's Drain	Flash	

Residentia	l Commercial	Industrial	Rural P	ublic Use
Street No. at Risk	Street	Suburb	Along Melbourne Water Watercourse	Flood Risk Type
2B	Rigby Street	Carrum	Whatley's Drain	Flash
2A	Rigby Street	Carrum	Whatley's Drain	Flash
3	Rigby Street	Carrum	Whatley's Drain	Flash
1/15	Rigby Street	Carrum	Whatley's Drain	Flash
17A	Rigby Street	Carrum	Whatley's Drain	Flash
19	Rigby Street	Carrum	Whatley's Drain	Flash
21	Rigby Street	Carrum	Whatley's Drain	Flash
23	Rigby Street	Carrum	Whatley's Drain	Flash
24B	Rigby Street	Carrum	Whatley's Drain	Flash
25	Rigby Street	Carrum	Whatley's Drain	Flash
26	Rigby Street	Carrum	Whatley's Drain	Flash
27	Rigby Street	Carrum	Whatley's Drain	Flash
29	Rigby Street	Carrum	Whatley's Drain	Flash
31	Rigby Street	Carrum	Whatley's Drain	Flash
22	Riversdale Avenue	Carrum	Local Drainage	Flash
1/24	Riversdale Avenue	Carrum	Local Drainage	Flash
2/24	Riversdale Avenue	Carrum	Local Drainage	Flash
25	Riversdale Avenue	Carrum	Local Drainage	Flash
26	Riversdale Avenue	Carrum	Local Drainage	Flash
27				
	Riversdale Avenue	Carrum	Local Drainage	Flash
1/28	Riversdale Avenue	Carrum	Local Drainage	Flash
2/28	Riversdale Avenue	Carrum	Local Drainage	Flash
29	Riversdale Avenue	Carrum	Local Drainage	Flash
30	Riversdale Avenue	Carrum	Local Drainage	Flash
2/1	Smith Street	Carrum	Whatley's Drain	Flash
2/3	Smith Street	Carrum	Whatley's Drain	Flash
5	Smith Street	Carrum	Whatley's Drain	Flash
2/7	Smith Street	Carrum	Whatley's Drain	Flash
9	Smith Street	Carrum	Whatley's Drain	Flash
2/11	Smith Street	Carrum	Whatley's Drain	Flash
3/11	Smith Street	Carrum	Whatley's Drain	Flash
13	Smith Street	Carrum	Whatley's Drain	Flash
15	Smith Street	Carrum	Whatley's Drain	Flash
3/17	Smith Street	Carrum	Whatley's Drain	Flash
4/17	Smith Street	Carrum	Whatley's Drain	Flash
19	Smith Street	Carrum	Whatley's Drain	Flash
10	Stanley Street	Carrum	Local Drainage	Flash
20	True Avenue	Carrum	Local Drainage	Flash
21	True Avenue	Carrum	Local Drainage	Flash
1/22	True Avenue	Carrum	Local Drainage	Flash
1/23	True Avenue	Carrum	Local Drainage	Flash
2/23	True Avenue	Carrum	Local Drainage	Flash
24	True Avenue	Carrum	Local Drainage	Flash
1/25	True Avenue	Carrum	Local Drainage	Flash
2/25	True Avenue	Carrum	Local Drainage	Flash
26	True Avenue	Carrum	Local Drainage	Flash
27	True Avenue	Carrum	Local Drainage	Flash
28	True Avenue	Carrum	Local Drainage	Flash
29	True Avenue	Carrum	Local Drainage	Flash

Residentia	l Commercial	Industrial	Rural P	Public Use	
Street No. at Risk	Street	Suburb	Along Melbourne Water Watercourse	Flood Risk Type	
1/1	Valetta Street	Carrum	Local Drainage	Flash	
3	Valetta Street	Carrum	Local Drainage	Flash	
1/8	Valetta Street	Carrum	Local Drainage	Flash	
2/8	Valetta Street	Carrum	Local Drainage	Flash	
3/8	Valetta Street	Carrum	Local Drainage	Flash	
4/8	Valetta Street	Carrum	Local Drainage	Flash	
5/8	Valetta Street	Carrum	Local Drainage	Flash	
6/8	Valetta Street	Carrum	Local Drainage	Flash	
7/8	Valetta Street	Carrum	Local Drainage	Flash	
8/8	Valetta Street	Carrum	Local Drainage	Flash	
9/8	Valetta Street	Carrum	Local Drainage	Flash	
10/8	Valetta Street	Carrum	Local Drainage	Flash	
11/8	Valetta Street	Carrum	Local Drainage	Flash	
12	Valetta Street	Carrum	Local Drainage	Flash	
13	Valetta Street	Carrum	Local Drainage	Flash	
14	Valetta Street	Carrum	Local Drainage	Flash	
16	Valetta Street	Carrum	Local Drainage	Flash	
20	Valetta Street	Carrum	Local Drainage	Flash	
1/22	Valetta Street	Carrum	Local Drainage	Flash	
1/24	Valetta Street	Carrum	Local Drainage	Flash	
25	Valetta Street	Carrum		Flash	
			Local Drainage		
12/26	Valetta Street	Carrum	Local Drainage	Flash	
27	Valetta Street	Carrum	Local Drainage	Flash	
1/28	Valetta Street	Carrum	Local Drainage	Flash	
1/30	Valetta Street	Carrum	Local Drainage	Flash	
31	Valetta Street	Carrum	Local Drainage	Flash	
33	Valetta Street	Carrum	Local Drainage	Flash	
1/34	Valetta Street	Carrum	Local Drainage	Flash	
35	Valetta Street	Carrum	Local Drainage	Flash	
37	Valetta Street	Carrum	Local Drainage	Flash	
45A	Valetta Street	Carrum	Local Drainage	Flash	
45C	Valetta Street	Carrum	Local Drainage	Flash	
45B	Valetta Street	Carrum	Local Drainage	Flash	
47	Valetta Street	Carrum	Local Drainage	Flash	
49	Valetta Street	Carrum	Local Drainage	Flash	
51	Valetta Street	Carrum	Local Drainage	Flash	
53	Valetta Street	Carrum	Local Drainage	Flash	
55	Valetta Street	Carrum	Local Drainage	Flash	
57	Valetta Street	Carrum	Local Drainage	Flash	
59A	Valetta Street	Carrum	Local Drainage	Flash	
68B	Valetta Street	Carrum	Local Drainage	Flash	
68A	Valetta Street	Carrum	Local Drainage	Flash	
70	Valetta Street	Carrum	Local Drainage	Flash	
72	Valetta Street	Carrum	Local Drainage	Flash	
74	Valetta Street	Carrum	Local Drainage	Flash	
74B	Valetta Street	Carrum	Local Drainage	Flash	
74A	Valetta Street	Carrum	Local Drainage	Flash	
76	Valetta Street	Carrum	Local Drainage	Flash	
78	Valetta Street	Carrum	Local Drainage	Flash	

Residentia	l Commercial	Industrial	Rural P	Public Use	
Street No. at Risk	Street	Suburb	Along Melbourne Water Watercourse	Flood Risk Type	
80	Valetta Street	Carrum	Local Drainage	Flash	
82	Valetta Street	Carrum	Local Drainage	Flash	
84	Valetta Street	Carrum	Local Drainage	Flash	
86	Valetta Street	Carrum	Local Drainage	Flash	
1/87	Valetta Street	Carrum	Local Drainage	Flash	
2/87	Valetta Street	Carrum	Local Drainage	Flash	
91	Valetta Street	Carrum	Local Drainage	Flash	
92A	Valetta Street	Carrum	Local Drainage	Flash	
92B	Valetta Street	Carrum	Local Drainage	Flash	
1/93	Valetta Street	Carrum	Local Drainage	Flash	
2/93	Valetta Street	Carrum	Local Drainage	Flash	
3/93	Valetta Street	Carrum	Local Drainage	Flash	
94	Valetta Street	Carrum	Local Drainage	Flash	
95	Valetta Street	Carrum	Local Drainage	Flash	
96	Valetta Street	Carrum	Local Drainage	Flash	
97	Valetta Street	Carrum	Local Drainage	Flash	
1/98-100	Valetta Street	Carrum	Local Drainage	Flash	
2/98-100	Valetta Street	Carrum	Local Drainage	Flash	
99	Valetta Street	Carrum	Local Drainage	Flash	
102					
	Valetta Street	Carrum	Local Drainage	Flash	
104	Valetta Street	Carrum	Local Drainage	Flash	
106	Valetta Street	Carrum	Local Drainage	Flash	
1/108	Valetta Street	Carrum	Local Drainage	Flash	
2/108	Valetta Street	Carrum	Local Drainage	Flash	
110	Valetta Street	Carrum	Local Drainage	Flash	
112	Valetta Street	Carrum	Local Drainage	Flash	
114	Valetta Street	Carrum	Local Drainage	Flash	
116	Valetta Street	Carrum	Local Drainage	Flash	
118	Valetta Street	Carrum	Local Drainage	Flash	
8	Walkers Road	Carrum	Local Drainage	Flash	
10	Walkers Road	Carrum	Local Drainage	Flash	
13	Walkers Road	Carrum	Local Drainage	Flash	
17	Walkers Road	Carrum	Local Drainage	Flash	
19	Walkers Road	Carrum	Local Drainage	Flash	
21	Walkers Road	Carrum	Local Drainage	Flash	
51	Walkers Road	Carrum	Whatley's Drain	Flash	
53	Walkers Road	Carrum	Whatley's Drain	Flash	
21	Westley Street	Carrum	Local Drainage	Flash	
23	Westley Street	Carrum	Local Drainage	Flash	
25	Westley Street	Carrum	Local Drainage	Flash	
27	Westley Street	Carrum	Local Drainage	Flash	
28	Westley Street	Carrum	Local Drainage	Flash	
29	Westley Street	Carrum	Local Drainage	Flash	
30	Westley Street	Carrum	Local Drainage	Flash	
31	Westley Street	Carrum	Local Drainage	Flash	
32	Westley Street	Carrum	Local Drainage	Flash	
34	Westley Street	Carrum	Local Drainage	Flash	
36	Westley Street	Carrum	Local Drainage	Flash	
2	Canberra Street	Carrum	Whatley's Drain	Flash	

Residential		Commercial		Industrial		Rural	Р	ublic Use
Street No. at Risk		Street Suburb		Suburb	Alo	ng Melbourne Watercourse		Flood Risk Type
3	Canberra Street		Patters	on Lakes	Whatl	ey's Drain		Flash
1/4	Canberra Street		Carrum	1	Whatl	Whatley's Drain		Flash
2/4	Canberra Street		Carrum	1	Whatley's Drain			Flash
3/4	Canbe	rra Street	Carrum	1	Whatl	Whatley's Drain		Flash
1/5	Canbe	rra Street	Patters	on Lakes	Whatl	Whatley's Drain		Flash
2/5	Canbe	rra Street	Patters	on Lakes	Whatl	ey's Drain		Flash
6-8	Canbe	rra Street	Carrum	1	Whatl	ey's Drain		Flash
1/7	Canbe	rra Street	Patters	on Lakes	Whatl	ey's Drain		Flash
2/7	Canbe	rra Street	Patters	on Lakes	Whatl	ey's Drain		Flash

Table C7.2 - Properties at risk of flooding around Patterson Lakes & Carrum in the City of Kingston

ISOLATION

With McLeod Road and Thompsons Road at risk of flooding during a 1% AEP (100yr ARI) event, areas of Patterson Lakes and Carrum are at risk of isolation. Other access routes: Nepean Highway, Mornington Peninsula Freeway, Gladesville Boulevard, Old Wells Road and Eel Race Road are expected to remain open.

ESSENTIAL INFRASTRUCTURE

During an event, see the Public Transport Victoria's Website for details on delays or alterations to services. http://ptv.vic.gov.au/live-travel-updates/. A map of Public Transport routes within Kingston is available via the website at: https://static.ptv.vic.gov.au/siteassets/Maps/Localities/PDFs/23_Kingston_LAM.pdf

Apart from the roads outlined below, all other essential infrastructure and services areas around Patterson Lakes & Carrum are expected to remain unaffected by flooding during a 1% AEP (100yr ARI) event.

ROAD CLOSURES

The following roads are subject to closure during flooding around Patterson Lakes & Carrum. Check the VicRoads website for more details: http://alerts.vicroads.vic.gov.au/

VicRoads Roads flooded (above 300mm) in a 1% AEP (100yr ARI) event
McLeod Road, Patterson Lakes between Snapper Point Drive and Gladesville Boulevard
Thompson Road, Patterson Lakes near McLeod Road

Table C7.3 – VicRoads Possible Road Closures during a flooding event

Kingston City Council Roads flooded (above 300mm) in a 1% AEP (100yr ARI) event		
CARRUM	Launching Way	
Myola Street	Valetta Street	
Rigby Street	Kipling Street	
Graham Road	Colenso Street	
Millicent Avenue	PATTERSON LAKES	
Dyson Road	Canberra Street	

Table C7.4 - Kingston City Council Possible Road Closures during a flooding event

FLOOD MITIGATION

PUMPING STATIONS

Melbourne Water Pumping Station	On Drain / Waterway	Location	No. of Pumps	Capacity	Trigger Levels (Start and Stop)	Melway Reference
Gladesville Boulevard	Patterson Lakes South Project	Gladesville Boulevard, Patterson Lakes	2	Pump 1: 40ML/day Pump 2: 6.3ML/day	Pump 1: -1.88m AHD to -2.77m AHD Pump 2: -1.24m AHD to -2.77m AHD	97H4
McLeod Road	Patterson Lakes South Project	McLeod Road, Patterson Lakes	2	Unknown	Pump 1: -1.32m AHD to -1.82m AHD Pump 2: -0.87m AHD to -1.42m AHD	97J6
Whatleys Drain	Whatleys Drain	Launching Way, Carrum at convergence with Patterson River	2	Unknown	Pump 1: -1.38m AHD to -1.68m AHD Pump 2: -1.13m AHD to -1.68m AHD	97D6
Wadsleys Drain	Wadsleys Drain	Melbourne Water Eastern Treatment Plant adjacent to Mornington Peninsula Freeway, Carrum Downs	1	Pump 1: 0.5ML/day	Pump 1: 0.60m AHD to 0.20m AHD	97K9
Kananook Creek	Patterson Lakes South Project (Environmental)	Palm Beach Drive, Patterson Lakes adjacent to Eel Race Drain	2	Pump 1: 98ML/day Pump 2: 50ML/day	Pump 1: 0.65m AHD to 0.70m AHD Pump 2: 0.85m AHD to 0.90m AHD	97G9

Table C7.5 – Melbourne Water Pumping Stations around Patterson Lakes & Carrum

Kingston City Council Pumping Station	Suburb	No. of Pumps	Capacity
Valetta Street North	Carrum	2	200L/s
Valetta Street South	Carrum	2	200L/s
Millicent Street	Carrum	2	200L/s
Canberra Street	Carrum	2	200L/s
Riversdale Avenue	Carrum	2	1,000L/s

Table C7.6 – Kingston City Pumping Stations around Patterson Lakes & Carrum

LEVEES

Melbourne Water Levee	Reach	Side	Levee Height	Levee Length	Expected Level of Protection	ANCOLD Hazard Rating	Houses at risk behind Levee	Melway Reference
Patterson River	Mornington Peninsula Freeway to Seawall	North	4.0m (5.4m AHD) upstream to (2.73m AHD) downstream	2.8km	1m freeboard in 100yr ARI Event	High A	407	97J3-97C7
Patterson River	Mornington Peninsula Freeway to Railway	South	4.0m (5.4m AHD) upstream to (2.73m AHD) downstream	2.7km	1m freeboard in 100yr ARI Event	High A	445	97J3-97D7
Wadsley Drain	Wadsley Road to Eel Race Drain	West	1.26m	0.9km	100yr ARI Event (freeboard unknown)	Very Low	0	97K7- 97K10
Eel Race Drain	Mornington Peninsula Freeway to Footbridge	North	2.0m	1.3km	>100yr ARI Event. 100yr ARI flows will begin to top the lower southern levee bank into Seaford Wetlands	High A	135	97J9-97F9

Table C7.7 – Melbourne Water Levees around Patterson Lakes & Carrum

TIDAL GATES

On Drain / Waterway	Location	To Be Closed at Level against Gauge	Melway Reference
Patterson River	Marina Drive, Patterson Lakes at mouth of Inner Harbour Marina	Patterson Lakes: 0.73m (0.73m AHD)	97H5
Patterson River	North Shore Drive, Patterson Lakes at mouth of Patterson Lakes Marina	Patterson Lakes: 0.73m (0.73m AHD)	97G6
Patterson River	Pier One Drive, Patterson Lakes at mouth of the Tidal Canal	Patterson Lakes: 0.73m (0.73m AHD)	97F6

Table C7.8 – Tidal Flood Gates around Patterson Lakes & Carrum

No formal Retarding Basins exist in Patterson Lakes or Carrum.

COMMAND, CONTROL & COORDINATION

VICSES will assume overall control of the response to flood incidents. Other agencies will be requested to support operations as detailed in this Plan. Control and coordination of a flood incident shall be carried out at the lowest effective level and in accordance with the State Emergency Response Plan (EMMV Part 3). During significant events, VICSES will conduct incident management using multi-agency resources.

FLOOD IMPACTS & REQUIRED ACTIONS

The table below is a breakdown of the number of properties flooded in a 1% AEP (100yr ARI) event. Refer to the following intelligence card/s for Patterson Lakes for more details.

Land Use Flooded in a 1% AEP Event	Total
Residential	374
Commercial	0
Industrial	0
Public Land	6
Rural	0
Total	380

Table C7.9 – Breakdown of likely land use flooded around Patterson Lakes and Carrum during a 1% AEP event

City Of Kingston Flood Emergency Plan – A Sub-Plan of the MEMP Version September 2017

FLOOD INTELLIGENCE CARD - PATTERSON LAKES GAUGE, PATTERSON RIVER

Version 3 - September 2017



Note: flood intelligence records are approximations. This is because no two floods at a location, even if they peak at the same height, will have identical impacts. Flood intelligence cards detail the relationship between flood magnitude and flood consequences. More details about flood intelligence and its use can be found in the Australian Emergency Management Manuals flood series.

This Flood Intelligence Card publication is presented by the Victoria State Emergency Service for the purpose of disseminating emergency management information. The contents of the information have not been independently verified by the Victoria State Emergency Service. No liability is accepted for any damage, loss or injury caused by errors or omissions in this information or for any action taken by any person in reliance upon it.

LOCATION	Pier One, Whalers Cove in Patterson Lakes
MELWAY REFERENCE:	97 F6
STREAM:	Patterson River
GAUGE NUMBER:	228383A
GAUGE ZERO:	0.00m AHD
GAUGE TYPE	Tide Level

MINOR:	0.75m AHD
MODERATE:	Not Established
MAJOR	Not Established
LEVEE HEIGHT:	4.0m (5.4m AHD) upstream to (2.7m AHD)
TELEMETRIC/MANUAL	Telemetric
HIGHEST RECORDED FLOOD:	1.26m AHD (3 rd February 2005; 26 th April 2009; & 4 th February 2011)

River Height	Flood Class or Annual Exceedance Probability (% AEP)	Consequence / Impact		Operational Considerations
0.68m-0.72m			•	Commencement of closure of the three tidal gates at Patterson Lakes by Melbourne Water if level expected to reach 0.73m. Level of closure to commence depending on expected rate of tide rise considering gate closures take approx. 25 minutes with two people on site.
			•	Tidal Gate at Marina Drive, Patterson Lakes at mouth of Inner Harbour Marina (Melway 97H5) should be closed at this level by Melbourne Water.
0.73m			•	Tidal Gate at North Shore Drive, Patterson Lakes at Mouth of Patterson Lakes Marina (Melway 97G6) should be closed at this level by Melbourne Water.
			•	Tidal Gate at Pier One Drive, Patterson Lakes at Mouth of the Tidal Canal (Melway 97F6) should be closed at this level by

River Height	Flood Class or Annual Exceedance Probability (% AEP)	Consequence / Impact	Operational Considerations
			Melbourne Water.
0.75m	MINOR FLOOD LEVEL		
0.80m		Boats in Patterson Lakes system and Marina may become damaged as jetties begin to lift and cause moorings to break away Water Over Road Thompson Road, Patterson Lakes near McLeod Road	
1.26m	3 rd February 2005 Tide Level Event		
1.55m	1% AEP (100yr ARI) Flood Level	Community Infrastructure Flooded Access to Patterson Lakes Retirement Village via McLeod Road likely to be restricted with McLeod Road flooded Water Over Road McLeod Road, Patterson Lakes between Snapper Point Drive and Gladesville Boulevard	
2.5m		Maximum level expected to reach should tidal gates fail at Patterson Lakes with excess water beginning to flow south over Eel Race Drain Levees Approximately 1750 properties would be flooded	

Table C7.10 – Breakdown of likely consequences at various Patterson Lakes gauge level heights along Patterson River with operational considerations

FLOOD INTELLIGENCE CARD - WHATLEYS DRAIN, CARRUM (UNGAUGED)

Version 1 - September 2017



Note: flood intelligence records are approximations. This is because no two floods at a location, even if they peak at the same height, will have identical impacts. Flood intelligence cards detail the relationship between flood magnitude and flood consequences. More details about flood intelligence and its use can be found in the Australian Emergency Management Manuals flood series.

This Flood Intelligence Card publication is presented by the Victoria State Emergency Service for the purpose of disseminating emergency management information. The contents of the information have not been independently verified by the Victoria State Emergency Service. No liability is accepted for any damage, loss or injury caused by errors or omissions in this information or for any action taken by any person in reliance upon it.

CLOSEST RAIN GAUGE	Eel Race Drain at Seaford North
LOCATION	Pedestrian Crossing along Riviera Street, Seaford
MELWAY REF:	97 D11

GAUGE NUMBER	228371A
GAUGE TYPE	Stream Level & Rain
TELEMETRIC/MANUAL	Telemetric

Design Rainfall Depths (mm) – Indication of Possible Flooding	Annual Exceedance Probability (% AEP)	Consequence / Impact	Operational Considerations
21mm in 10 mins;	1% AEP (100 year ARI)	Properties at Flood Risk (Properties likely at risk before this Level) 380 Properties in Total	
35mm in 30 mins; 44mm in 1 hour; 57mm in 2 hours; or 82mm in 6 hours;	1,67E. (100 year / 111)	Local Drainage 2-6 Church Road, Carrum 19, 1/21, 2/21, 23, 25, 30, 32, 34, 36 & 38 Dahmen Street, Carrum 3 & 5 Eel Race Road, Carrum	
Note: rainfall depths are a very rough method of estimating flood events and have been used due to the ungagged nature of the catchment. This should be used as a guide only.		 1 & 2 Kipling Street, Carrum 1, 2B & 3 Lewellin Grove, Carrum 18, 20, 22, 43B, 43A, 51, 53, 55, 57, 59, 1/61, 2/61, 3/63, 65, 67, 69, 2/71, 73, 85, 87, 1/89, 2/89, 91 & 93 Mcleod Road, Carrum 22, 1/24, 2/24, 25, 26, 27, 1/28, 2/28, 29 & 30 Riversdale Avenue, Carrum 10 Stanley Street, Carrum 20, 21, 1/22, 1/23, 2/23, 24, 1/25, 2/25, 26, 27, 28 & 29 True Avenue, Carrum 1/1, 3, Units 1-11/8, 12, 13, 14, 16, 20, 1/22, 1/24, 25, 12/26, 27, 1/28, 1/30, 31, 33, 1/34, 35, 37, 45A, 45B, 45C, 47, 49, 51, 53, 55, 57, 59A, 68A, 68B, 70, 72, 74, 74A, 74B, 76, 78, 80, 82, 84, 86, 1/87, 2/87, 91, 92A, 92B, Units 1-3/93, 94, 95, 96, 97, 1/98-100, 2/98- 	

Design Rainfall Depths (mm) – Indication of Possible Flooding	Annual Exceedance Probability (% AEP)	Consequence / Impact	Operational Considerations
		8, 10, 13, 17, 19, 21, 51 & 53 Walkers Road, Carrum	
		• 21, 23, 25, 27, 28, 29, 30, 31, 32, 34 & 36 Westley Street, Carrum	
		 Whatley's Drain 2, 3, 1/4, 2/4, 3/4, 1/5, 2/5, 6-8, 1/7, 2/7, 9, 10A, 10B, 11, 1/12, 2/12, 13, 13A, Units 1-3/14, Units 1-3/15, 16, 16A, Units 1-4/17, Units 1-3/18, 20, 20A, Units 1-6/21-23, Units 1-3/22, 1/24, 2/24, 25B, 26, 27A, 27B, Units 2-5/28-30, 2/29, 30, Units 1-7/31-33, 32, 32A, Units 1-3/34, Units 1-7/35, Units 1-3/36, 37, 38 & Units 1-4/39 Canberra Street, Carrum & Patterson Lakes 	
		5, 9 & 17 Dyson Road, Carrum	
		 16B, 16A, 18, 1/19, 1/21, 2/21, 3/21, 4/21, 24-40 & 24A Graham Road, Carrum 4, 6, 8, 10, 12, Units 1-5/14-16, Units 1-4/18, 20, 22A, 22B, 24, 26, 28, 30, 32, 33, 34 & Units 2-7/36 Melaleuca Drive, Carrum 	
		 4A, 3/10 & 15 Millicent Avenue, Carrum 1/4, 1/5, 2/5, 6, 1/7, 2/7, 3/7, 8, 9, 1/10-12, 6/10-12, 1/11, 2/11, 13A, 13B, 13C, 1/14, 15, 1/17, 2/17, 1/18-20, 7/18-20, 1/19, 2/19, 21, 21A, 3/22, Units 1-3/23, 24, Units 1-3/25, 1/26, 2/26, 27, Units 1-3/28, Units 1-3/29, 3/30, Units 1-7/31-33, Units 1-3/32, 1/34, 2/34, 1/35 & 2/35 Myola Street, Carrum 	
		• 1, 1B, 1A, 2B, 2A, 3, 1/15, 17A, 19, 21, 23, 24B, 25, 26, 27, 29 & 31 Rigby Street, Carrum	
		• 2/1, 2/3, 5, 2/7, 9, 2/11, 3/11, 13, 15, 3/17, 4/17 & 19 Smith Street, Carrum	
		Community Infrastructure Flooded	
		McDougalls Reserve on McLeod Road, Carrum	
		Rene Anderson Kindergarten on Dyson Road, Carrum	
		Water Over Road	
		McLeod Road, Patterson Lakes between Snapper Point Drive and Gladesville Boulevard	
		Whatley's Drain	
		Canberra Street, Patterson Lakes	
		Myola Street, Carrum between McLeod Road and Beachcomber Court Country Country Myola Street, Carrum between McLeod Road and Beachcomber Court Country Country Myola Street, Carrum between McLeod Road and Beachcomber Court Myola Street, Carrum between McLeod Road and Beachcomber Court Myola Street, Carrum between McLeod Road and Beachcomber Court Myola Street, Carrum between McLeod Road and Beachcomber Court Myola Street, Carrum between McLeod Road and Beachcomber Court Myola Street, Carrum between McLeod Road and Beachcomber Court Myola Street, Carrum between McLeod Road and Beachcomber Court Myola Street, Carrum between McLeod Road and Beachcomber Court Myola Street, Carrum between McLeod Road and Beachcomber Court Myola Street, Carrum between McLeod Road and Beachcomber Court Myola Street, Carrum Beachcomber Court	
		Rigby Street, Carrum Rock to Brook Communication	
		Graham Road, Carrum Milliant Avenue Carrum	
		Millicent Avenue, Carrum Dugge Read Carrum	
		Dyson Road, Carrum Launabian Way, Carrum	
		Launching Way, Carrum Valette Street Carrum	
		Valetta Street, Carrum Carrum	
		Kipling Street, Carrum Calona Street, Carrum	
		Colenso Street, Carrum	

Table C7.11 – Breakdown of possible consequences at various rainfall intensities around Patterson Lakes & Carrum with operational considerations

APPENDIX D - FLOOD EVACUATION ARRANGEMENTS

Phase 1 - Decision to Evacuate

The Incident Controller may make the decision to evacuate an at-risk community under the following circumstances:

- · Properties are likely to become inundated;
- Properties are likely to become isolated and occupants are not suitable for isolated conditions;
- Public health is at threat as a consequence of flooding and evacuation is considered the
 most effective risk treatment. This is the role of the Health Commander of the incident to
 assess and manage. Refer to the State Health Emergency Response Plan (SHERP) for
 details);
- Essential services have been damaged and are not available to a community and evacuation is considered the most effective risk treatment.

The following should be considered when planning for evacuation:

- Anticipated flood consequences and their timing and reliability of predictions;
- Size and location of the community to be evacuated;
- · Likely duration of evacuation;
- Forecast weather;
- Flood Models:
- · Predicted timing of flood consequences;
- Time required to conduct the evacuation;
- Time available to conduct the evacuation;
- Evacuation priorities and evacuation planning arrangements;
- · Access and egress routes available and their potential flood liability;
- Current and likely future status of essential infrastructure;
- Resources required to conduct the evacuation;
- Resources available to conduct the evacuation;
- Shelter including Emergency Relief Centres, Assembly Areas etc.;
- Vulnerable people and facilities;
- Transportation;
- Registration
- People of CALD background and transient populations;
- · Safety of emergency service personnel;
- · Different stages of an evacuation process.

The decision to evacuate is to be made in consultation with the MERO, MERC, DHS, Health Commander and other key agencies and expert advice (CMA's and Flood Intelligence specialists).

Phase 2 - Warning

Warnings may include a warning to prepare to evacuate and a warning to evacuate immediately. Once the decision to evacuate has been made, the at-risk community will be warned to evacuate. Evacuation warnings can be disseminated via methods listed in part 3 of this plan.

Evacuation warning messages will be developed and issued by VICSES in consultation with the MERO, MERC, DHS and other key agencies and expert advice (CMA's and Flood Intelligence specialists).

Phase 3 – Withdrawal

Withdrawal will be controlled by VICPOL. VICSES will provide advice regarding most appropriate evacuation routes and locations for at-risk communities to evacuate to, etc.

VICSES, CFA, AV and Local Government will provide resources where available to support VICPOL/VICROADS with route control and may assist VICPOL in arranging evacuation transportation.

VICPOL will control security of evacuated areas.

Evacuees will be encouraged to move using their own transport where possible. Transport for those without vehicles or other means will be arranged in consultation with the MERO.

Phase 4 - Shelter

Relief Centres and/or assembly areas which cater for people's basic needs for floods may be established to meet the immediate needs of people affected by flooding. The flood relief centres and/or Assembly Areas are listed in the Municipal Emergency Management Plan:

VICPOL in consultation with VICSES will liaise with Local Government and DHS (where regional coordination is required) via the relevant control centre to plan for the opening and operation of relief centres. This can best be achieved through the Emergency Management Team (EMT).

Animal Shelter

Animal shelter compounds may be established for domestic pets and companion animals of evacuees. Efforts will be made to accommodate animals at relief centres

Caravans

The following caravan parks are located in the City of Kingston:

Blue Gum Caravan Park – 29 wells Road Chelsea Heights

South East Holiday Village - 45 Wells Road Chelsea Heights

Discovery Holiday Park - 100 Broadway St Chelsea.

Phase 5 - Return

Return will be consistent with the Strategic Plan for the Return of Community

The Incident Controller in consultation with VICPOL will determine when it is safe for evacuees to return to their properties and will arrange for the notification of the community.

VicPol will manage the return of evacuated people with the assistance of other agencies as required.

Considerations for deciding whether to evacuate include:

- Current flood situation;
- · Status of flood mitigation systems;
- Size and location of the community;
- · Access and egress routes available and their status;
- · Resources required to coordinate the return;
- Special needs groups;
- · Forecast weather;
- Transportation particularly for people without access to transport

Disruption to Services

Disruption to a range of services can occur in the event of a flood. This may include road closures affecting school bus routes, water treatment plant affecting potable water supplies etc.

Rescue

The following resources are available within City of Kingston to assist with rescue operations:

No resources identified

Known high-risk areas/communities (i.e. low-lying islands) where rescues might be required include:

No area or communities identified other than flash floods over roadways.

APPENDIX E - FLOOD WARNING SYSTEMS

Flood Warning

Flood Warning products and Flood Class Levels can be found on the BoM website. Flood Warning Products include Severe Thunderstorm Warnings, Severe Weather Warnings, Flood Watches and Flood Warnings.

Flood Bulletins

VICSES distributes flood emergency information to the media through "Flood Bulletins". Flood Bulletins provide BoM Flood Warning information as well as information regarding possible flood consequences and safety advice, not contained in BoM Flood Warning products. VICSES uses the title Flood bulletin to ensure emphasis is placed upon BoM Flood Warning product titles.

The relevant VICSES Region Headquarters or the established ICC will normally be responsible for drafting, authorizing and issuing issue Flood Bulletins, using the One Source, One Message system.

Flood Bulletins should refer to the warning title within the Bulletin header, for example Flood Bulletin for Major Flood Warning on Yarra River.

Flood Bulletins should follow the following structure

- What is the current flood situation;
- What is the predicted flood situation;
- What are the likely flood consequences;
- What should the community do in response to flood warnings;
- · Where to seek further information;
- Who to call if emergency assistance is required.

It is important that the description of the predicted flood situation is consistent with and reflects the relevant BoM Flood Warning.

Flood Bulletins should be focused on specific gauge (or in the absence of gauges, catchment) reference areas, that is the area in which flood consequences specifically relate to the relevant flood gauge.

Flood Bulletins should be prepared and issued after receipt of each Flood Watch and Flood Warning from the BoM, or after Severe Weather or Thunderstorm Warnings indicating potential for severe flash flooding.

To ensure flood bulletins are released in a timely manner, standardised flood bulletins may be drafted based on different scenarios, prior to events occurring. The standardised flood bulletins can then be adapted to the specifics of the event occurring or predicted to occur.

Local Flood Warning System Arrangements

Melbourne Water has two rain gauges; level monitoring and hydraulic monitoring that contribute to the flood warning system in Kingston. Specifically, the warning system includes:

- Rain Gauge, Braeside, Mordialloc Creek Catchment;
- Rain gauge, Mentone, Mordialloc Creek Catchment;

- Hydraulic monitoring of velocity, depth and flows into Clayton Retarding Basin, Clayton South Drain, Mordialloc creek catchment;
- Level monitoring, Dunlops Road Drain at Citrus Street, Braeside, Mordialloc Creek catchment; and
- Level monitoring, Patterson River and Whalers Cove.

Kingston City Council has a new Flood warning System installed along Bowen Parkway in the waterways suburb. The main access road beside the wetlands has been designed so that it is subject to flooding (as part of the subdivision approval process), and has automated boom gates that close and stop traffic when the water level reaches the trigger level.

City of Kingston Flood Emergency Plan – A Sub-Plan of the MEMP Version September 2017

APPENDIX F - MAPS

Overview

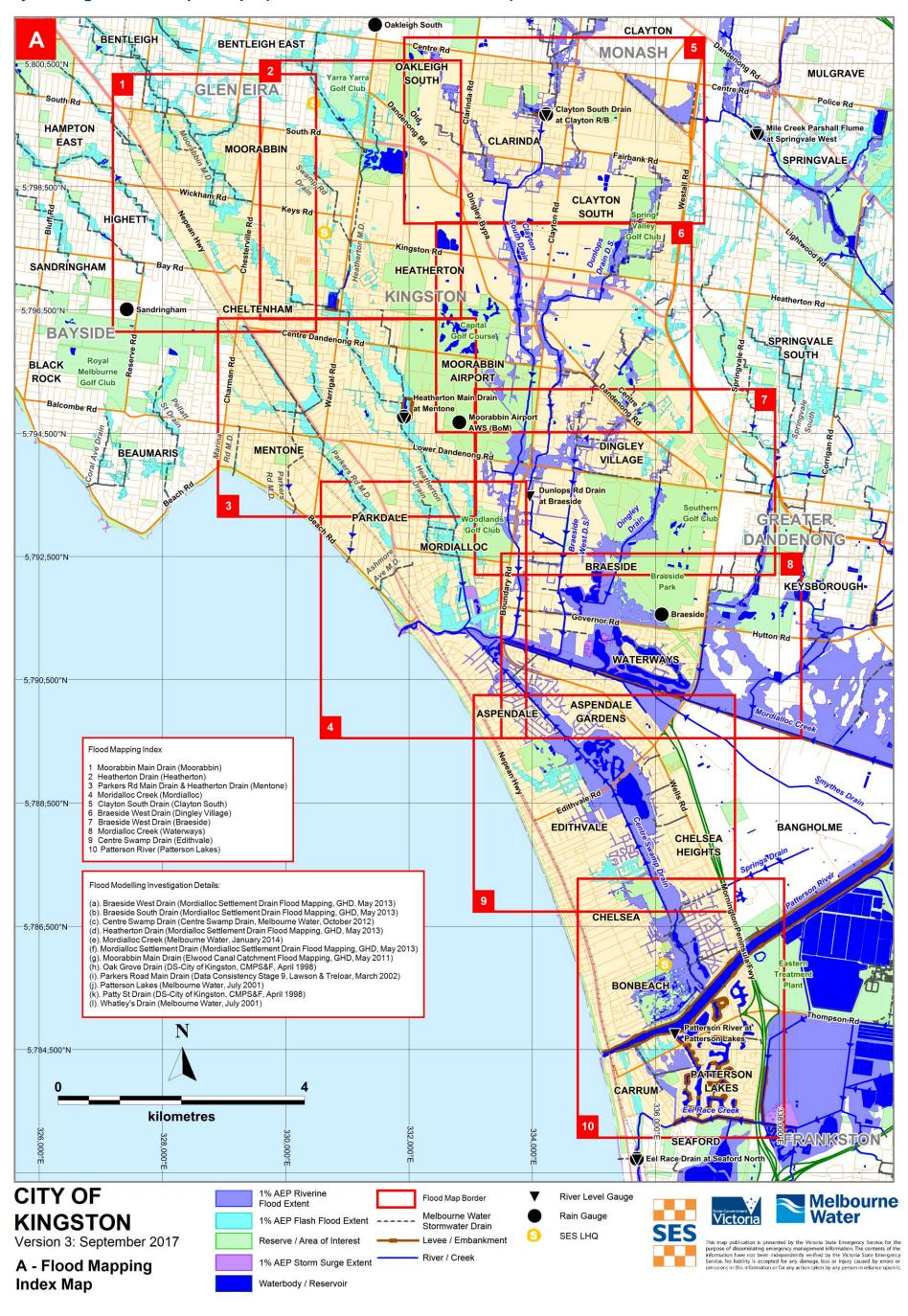
Maps considered useful to flood response are included in this Appendix. They include:

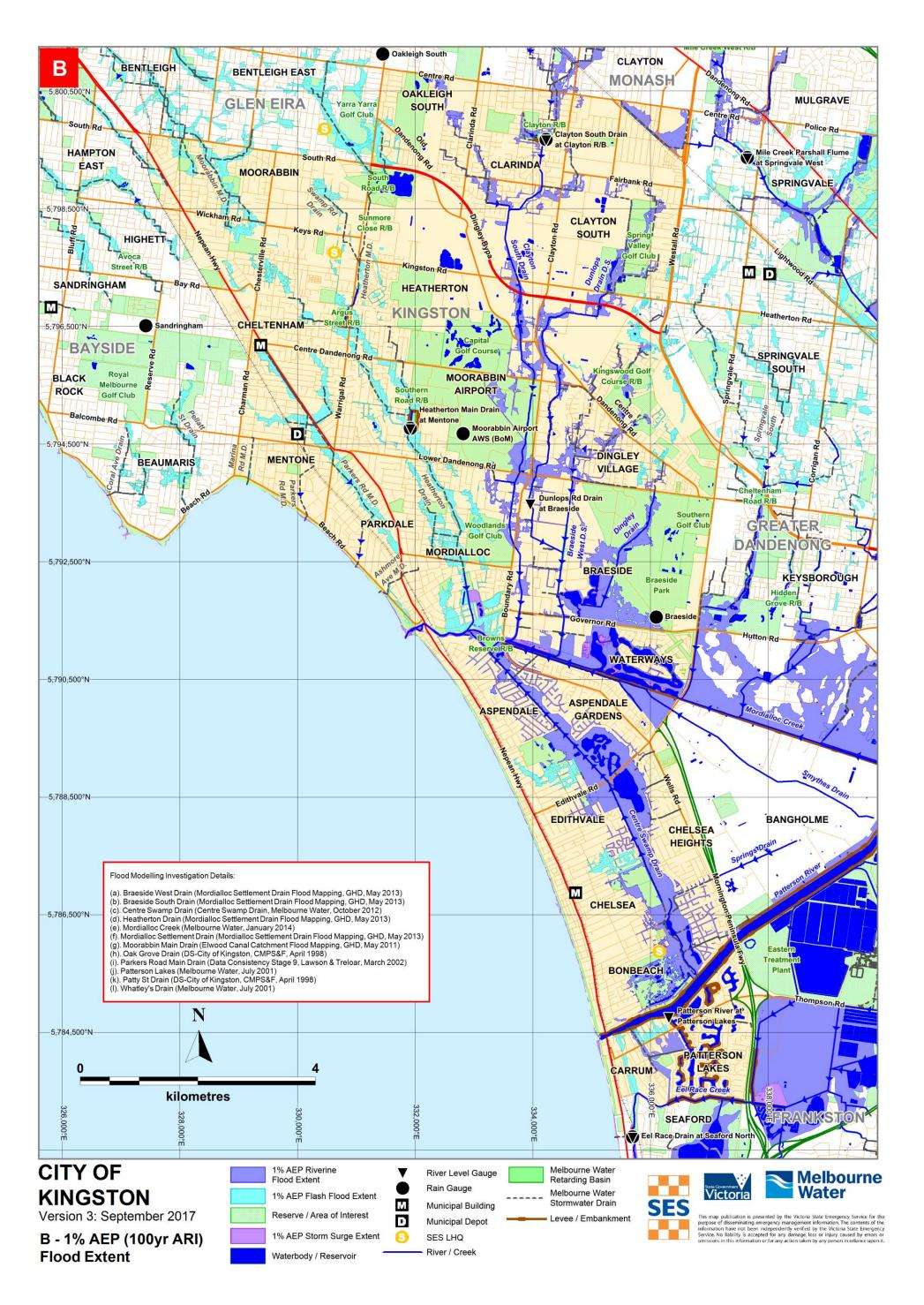
- A map outlining a series of flooding hot spot maps within the City of Kingston.
- A map showing the Municipal boundary together with the open waterways and underground stormwater drainage pipe network within the City of Kingston and the 1% AEP (100-year ARI) flood extents (sourced from Melbourne Water GIS).
- A set of XX maps showing flooding hot spots within the City of Kingston together with the 1% AEP (100-year ARI) flood extents (sourced from the Melbourne Water GIS).

Note that:

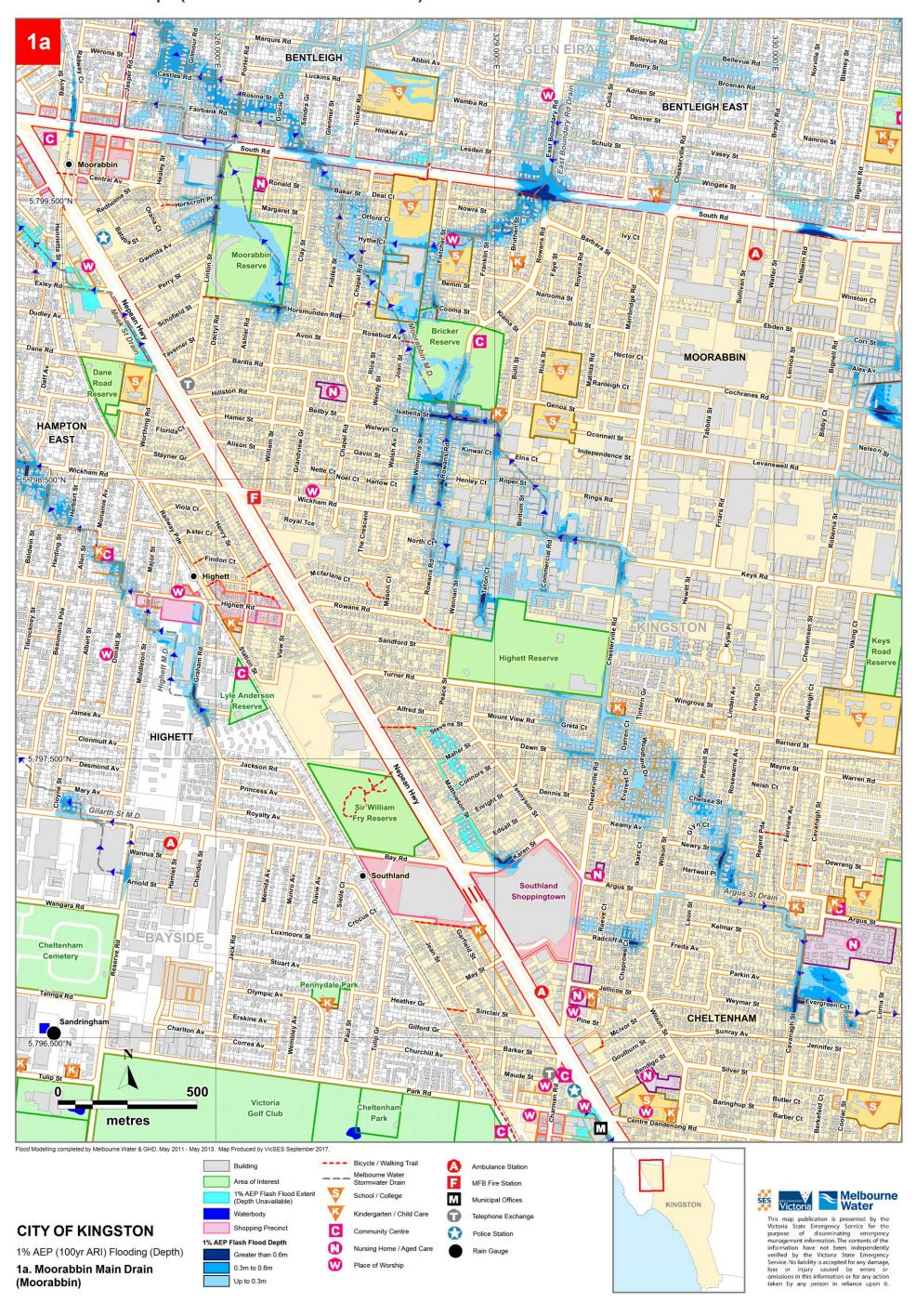
- The mapping/data provided in this Appendix has been developed from Melbourne Water and other sources and taken from historical records and flood modelling. It may not include more recent data or local anecdotal information. It is planned that the mapping/data be updated as further studies or modelling is completed and other Information obtained.
- Maps showing the Special Building Overlay and Land Subject to Inundation Overlay are
 included in the Kingston Planning Scheme can be used as a guide to areas that may flood
 during an event. The maps can be found in hard copy form at the Council's main office or
 online at the Department of Planning and Community Development website
 http://planningschemes.dpcd.vic.gov.au/.
- Maps showing 1 in 100-year ARI (1% AEP) flood extents and floodways (together with volume, height and water quality data) are shown at the Victorian Water Resources website http://mapshare.maps.vic.gov.au/MapShareVic/index.html?viewer=MapShareVic.PublicSite &locale=en-AU.

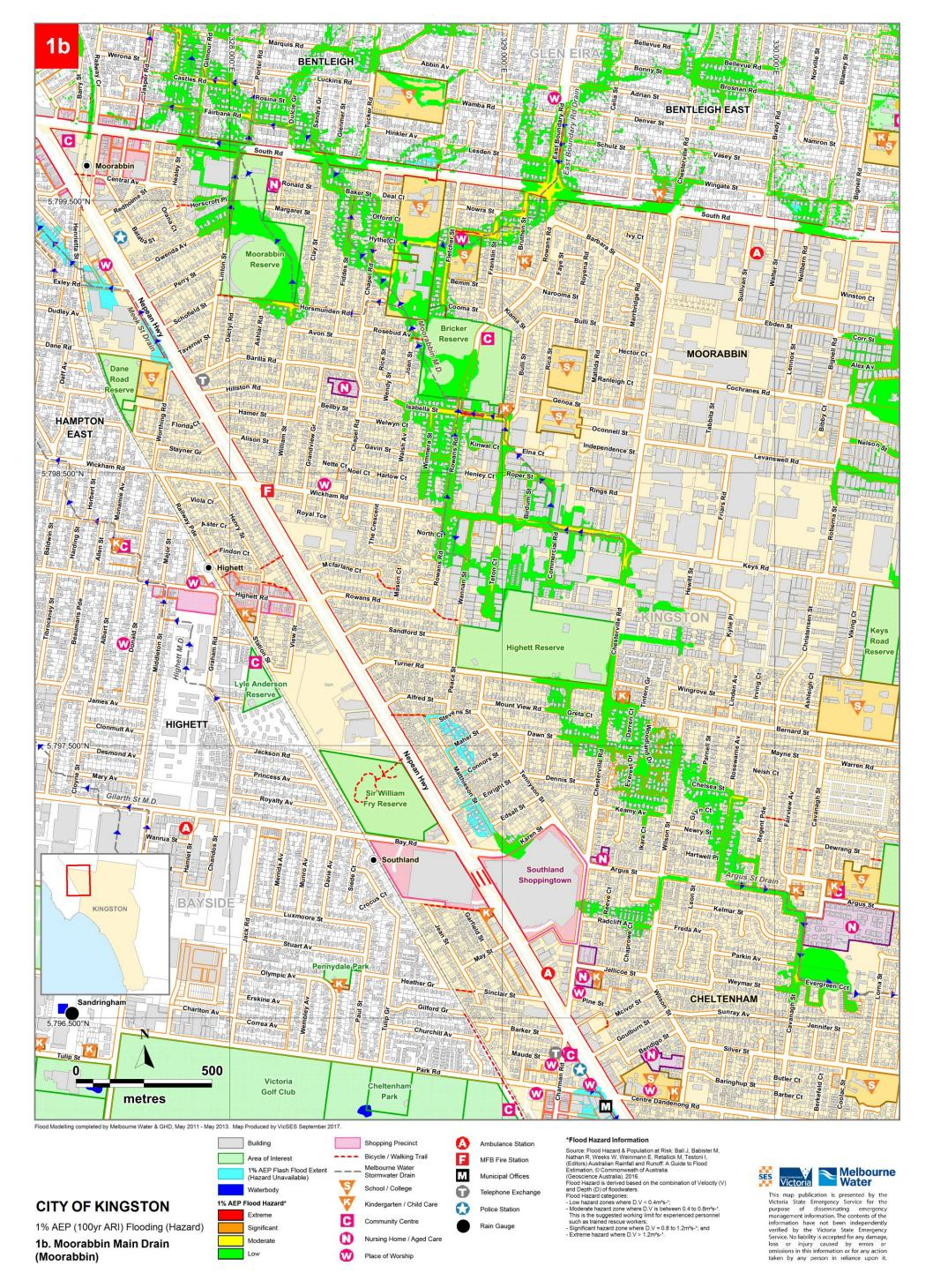
City of Kingston Municipal Maps (sourced Melbourne Water GIS)

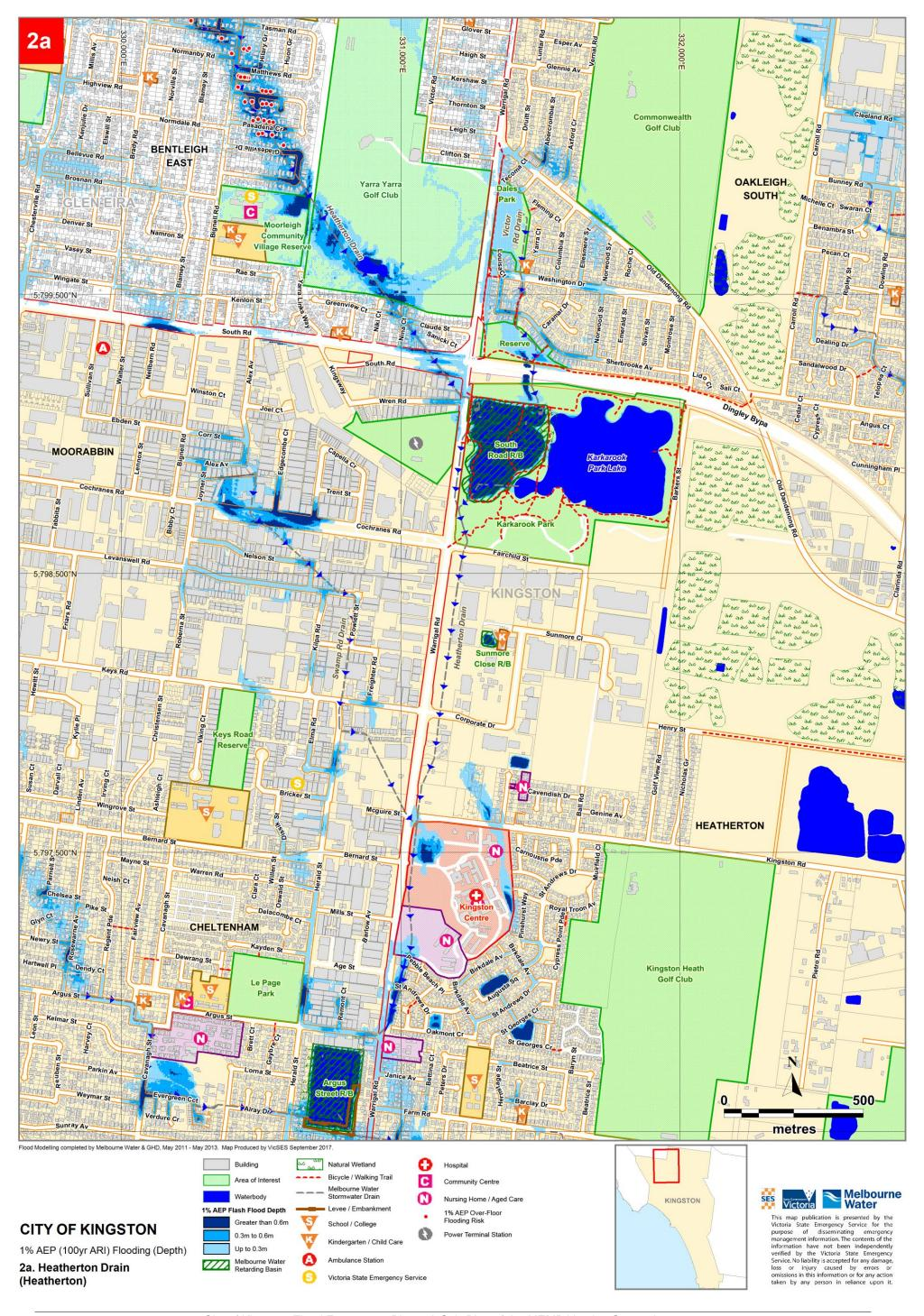


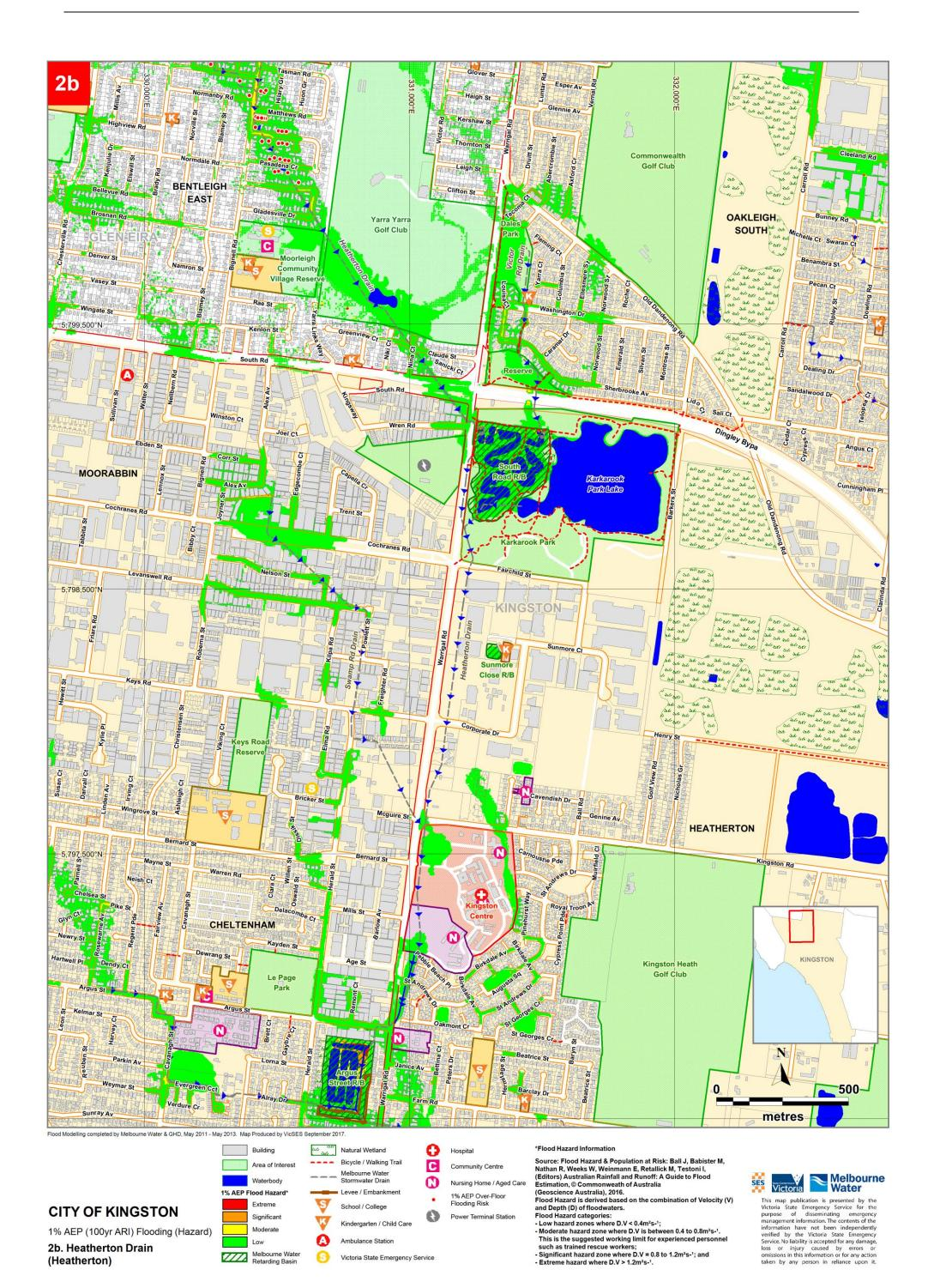


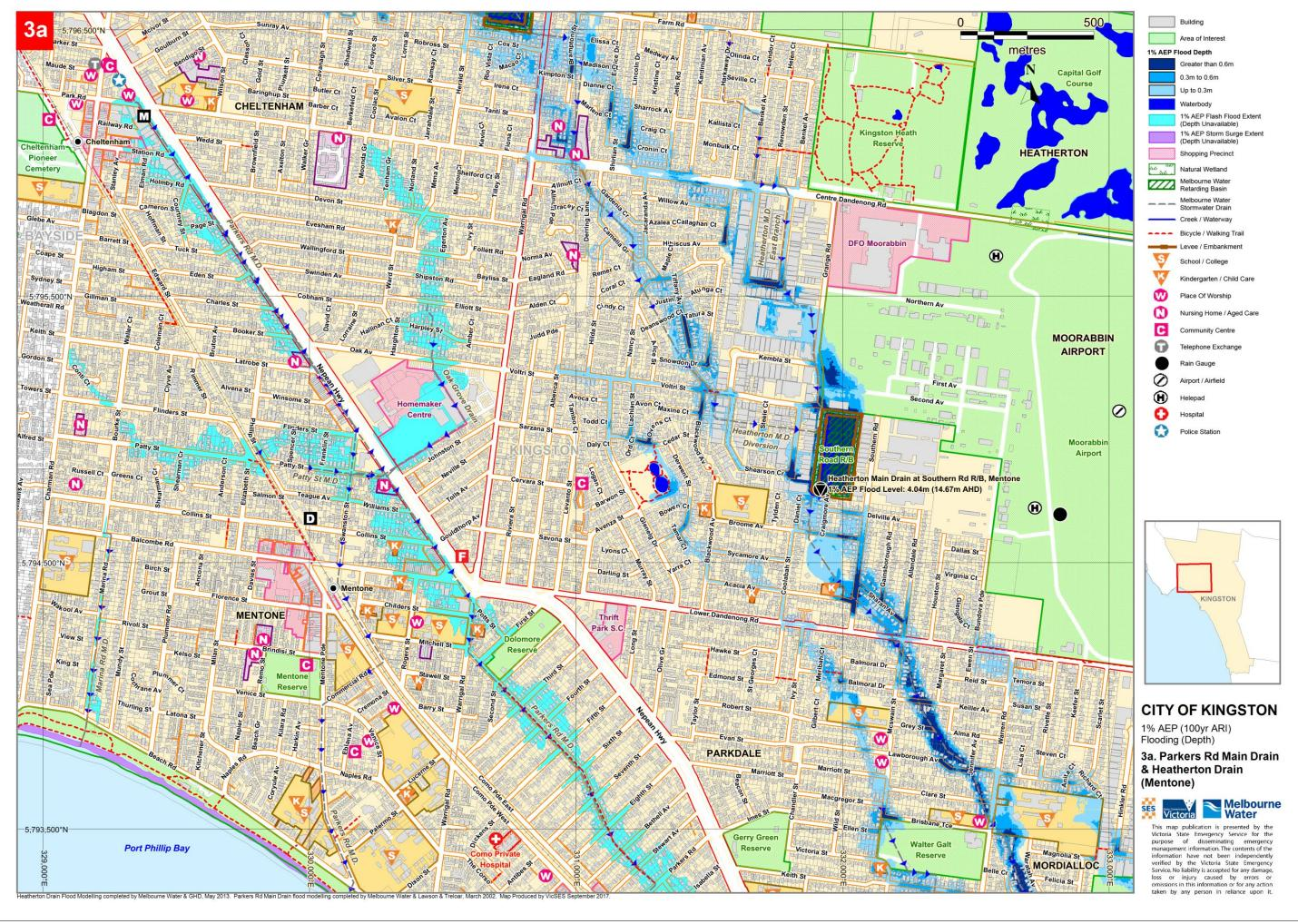
Flood Extent Maps (sourced Melbourne Water GIS)

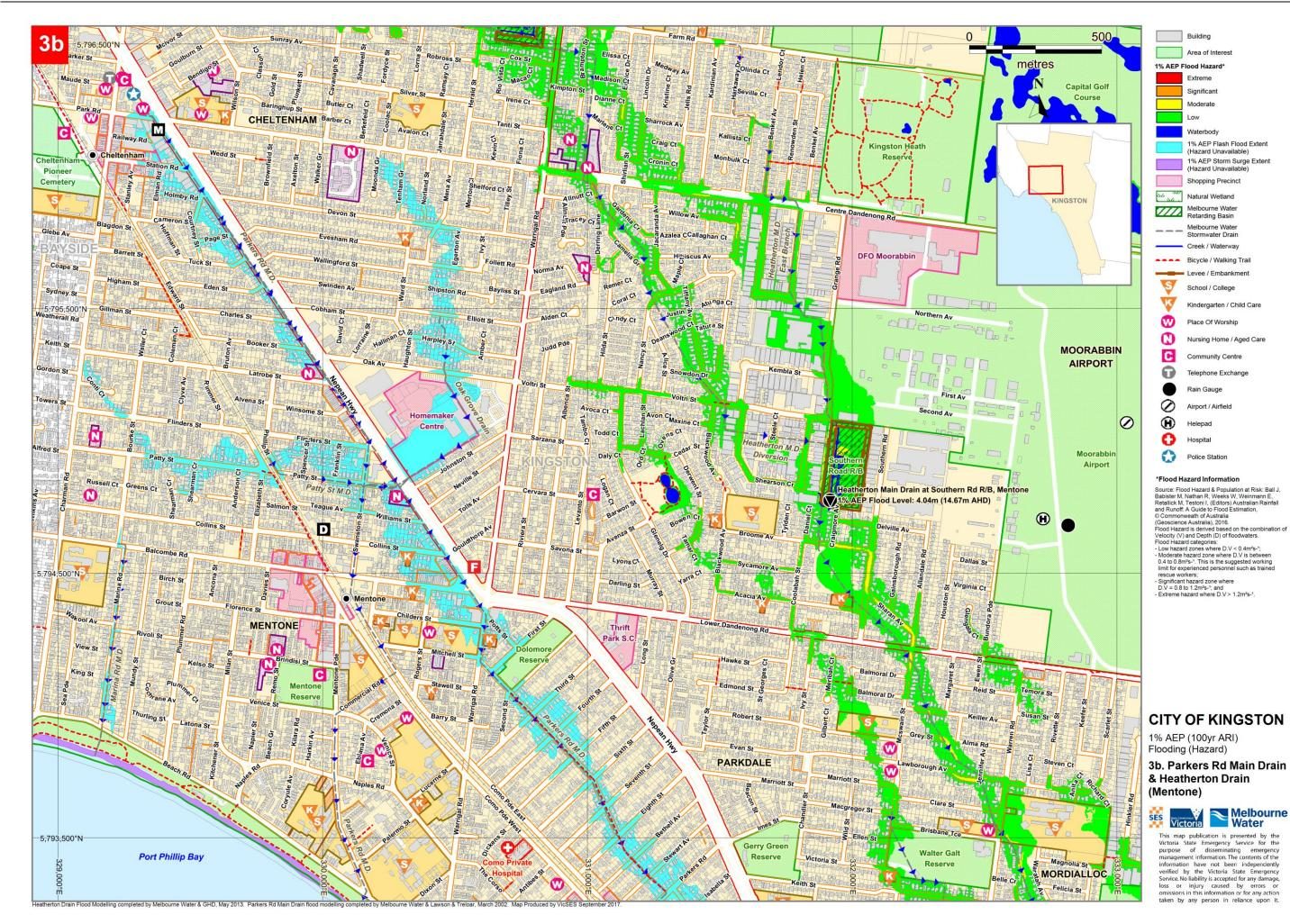






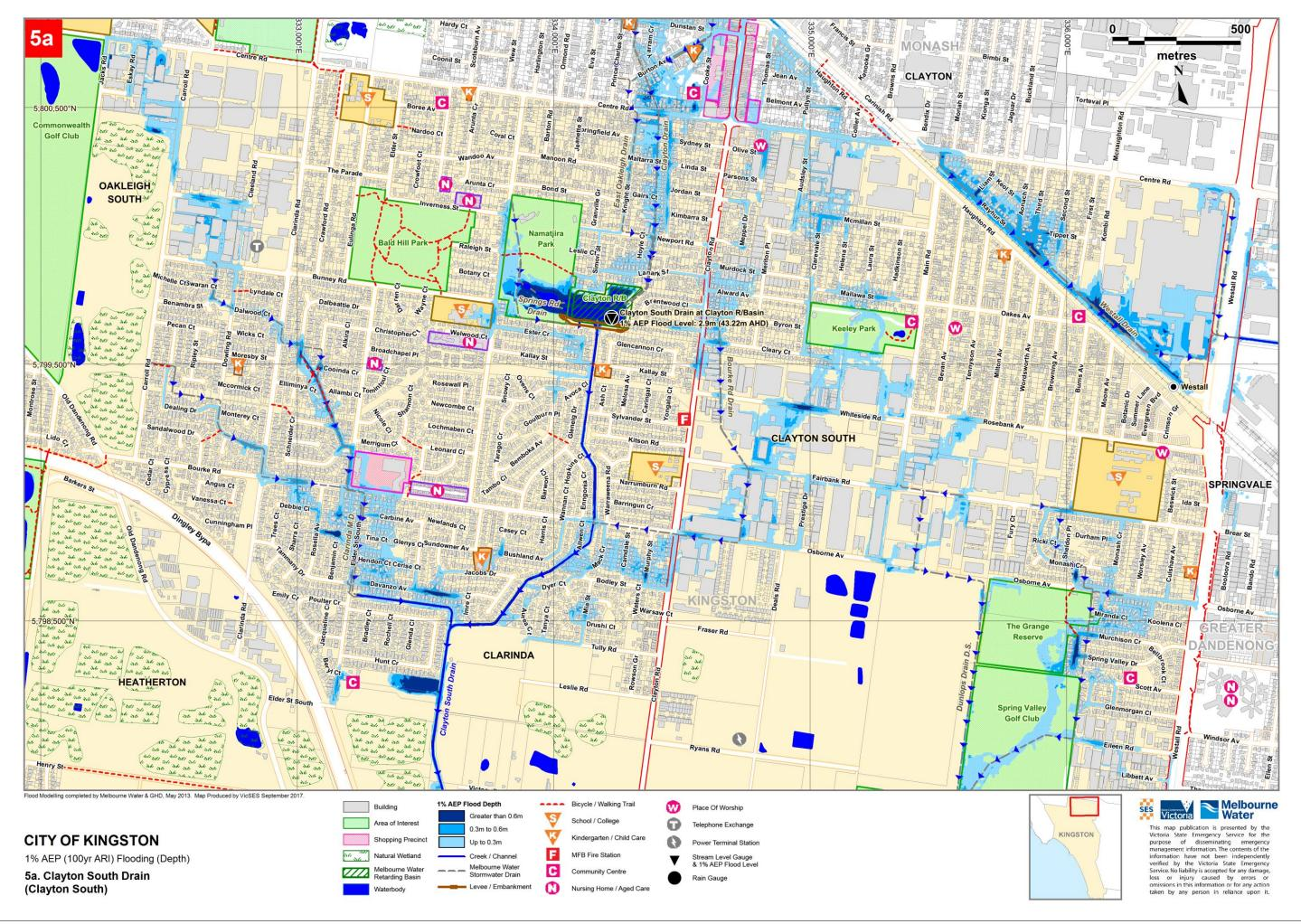


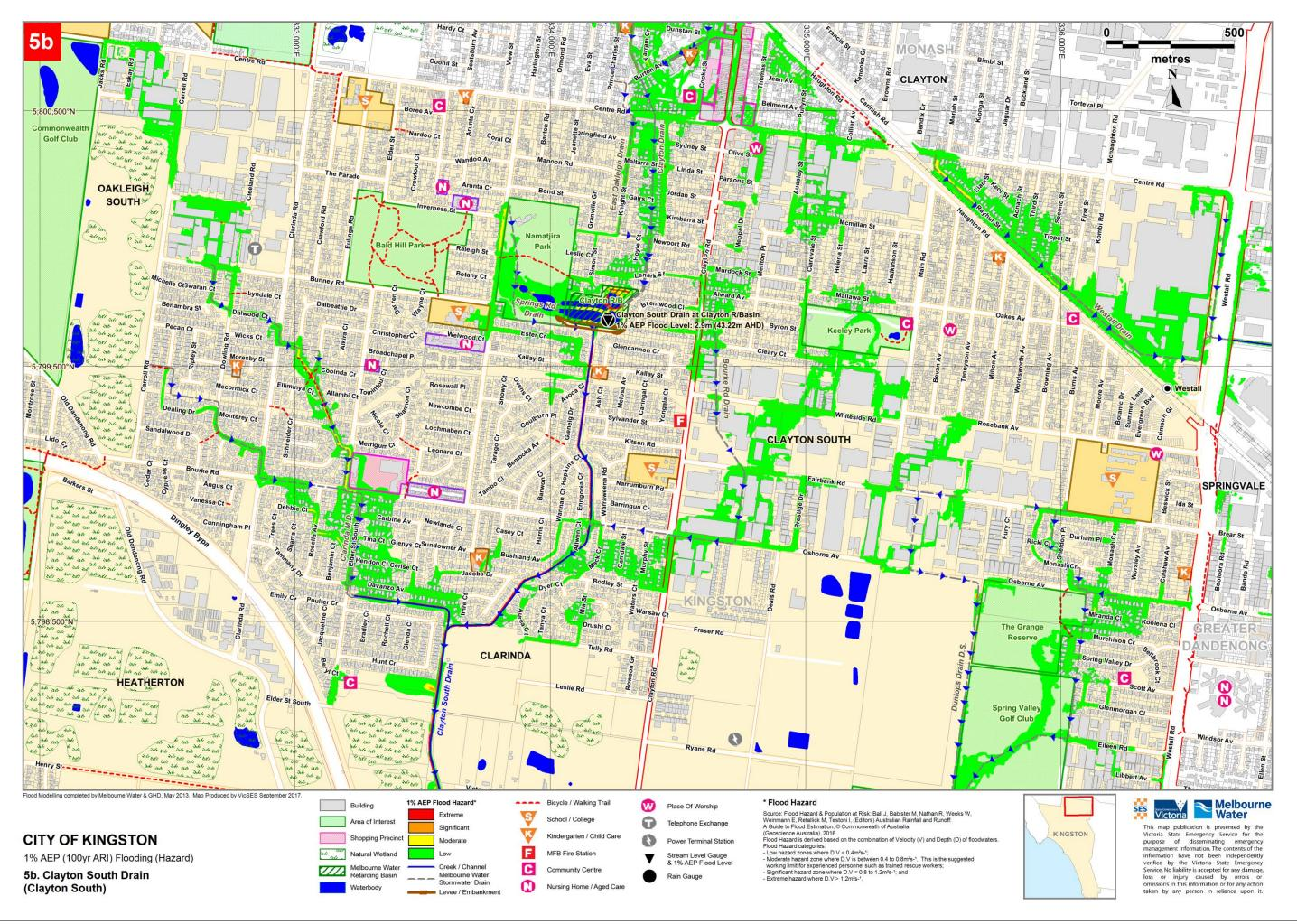


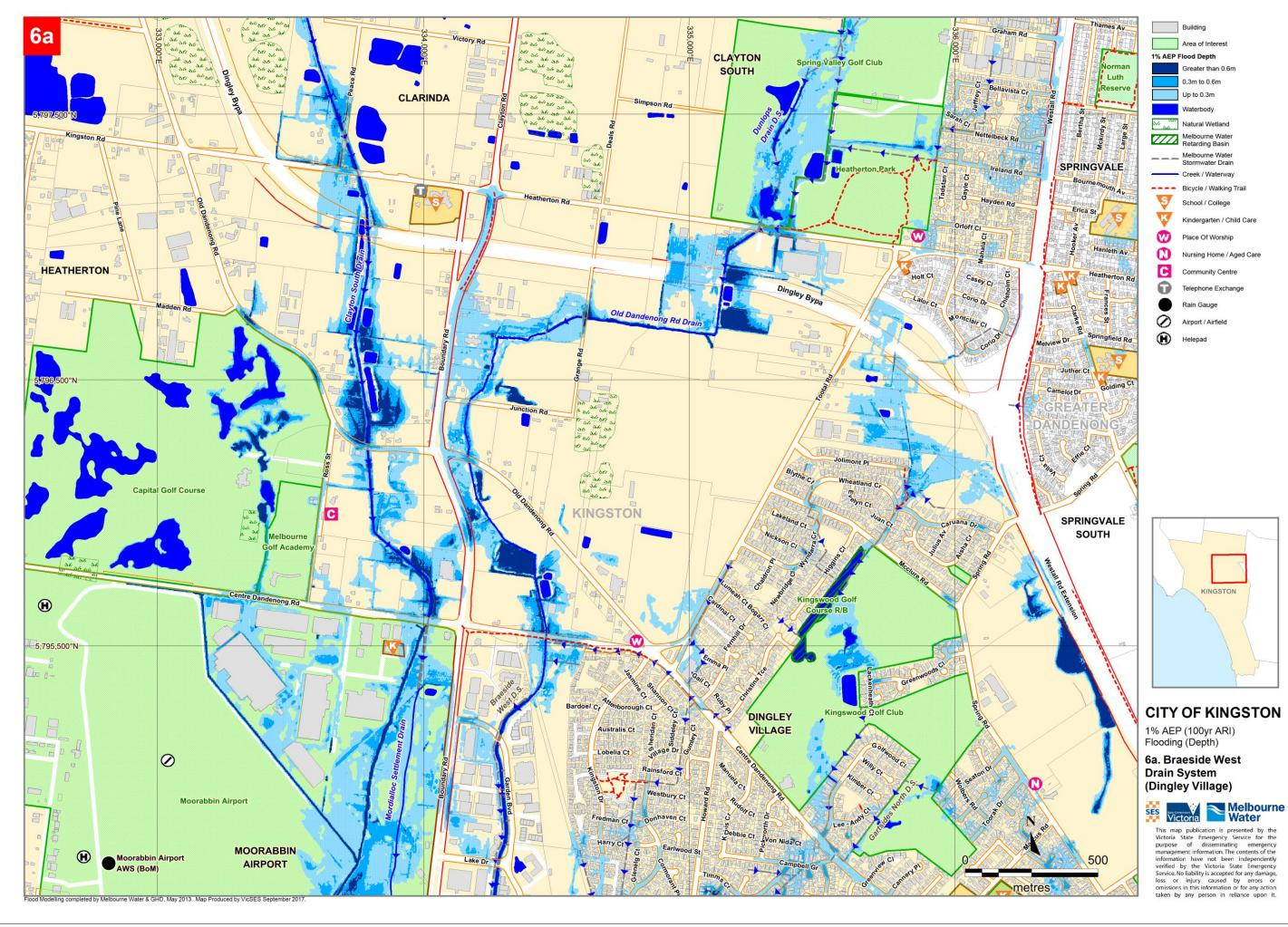


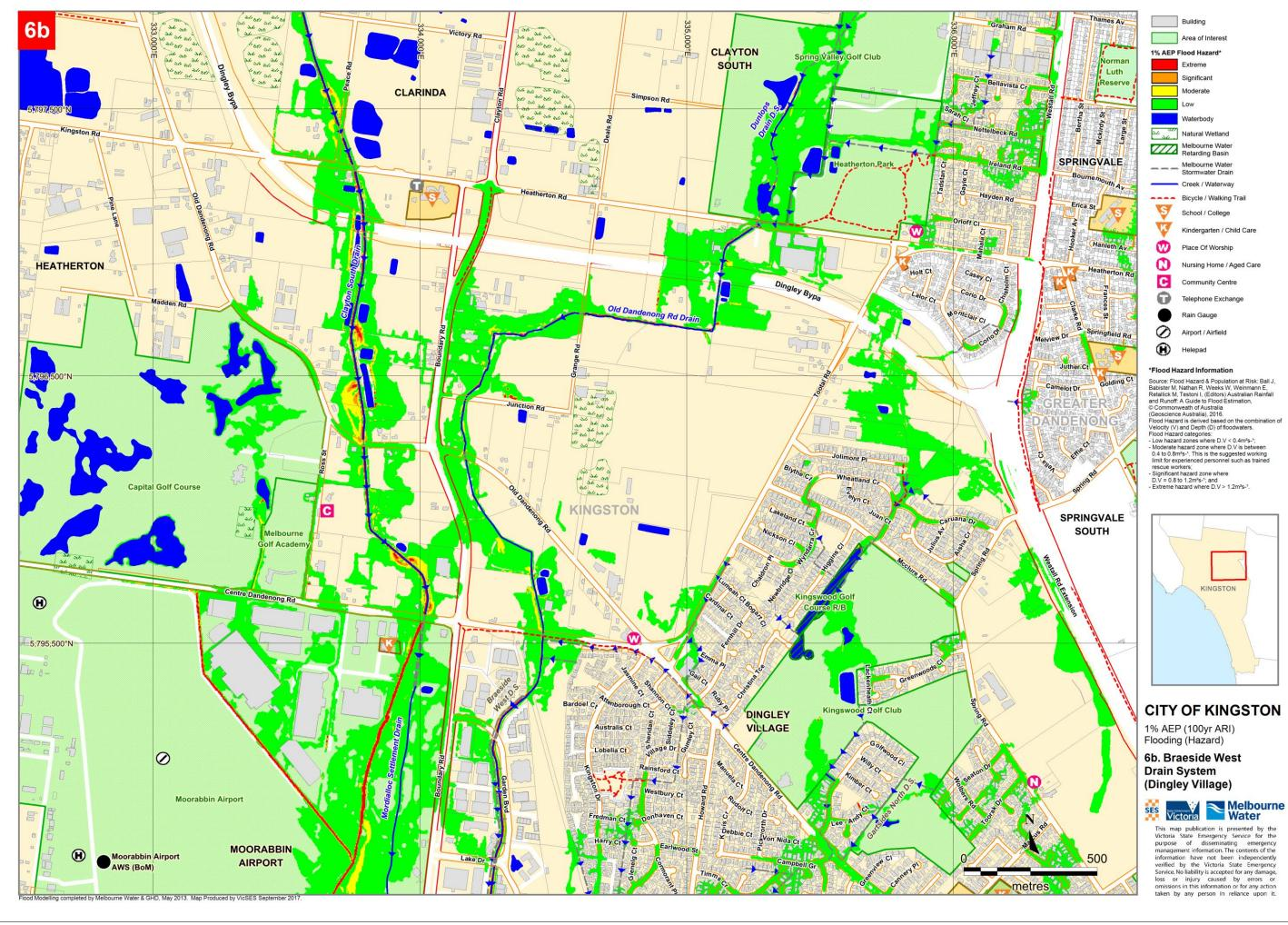


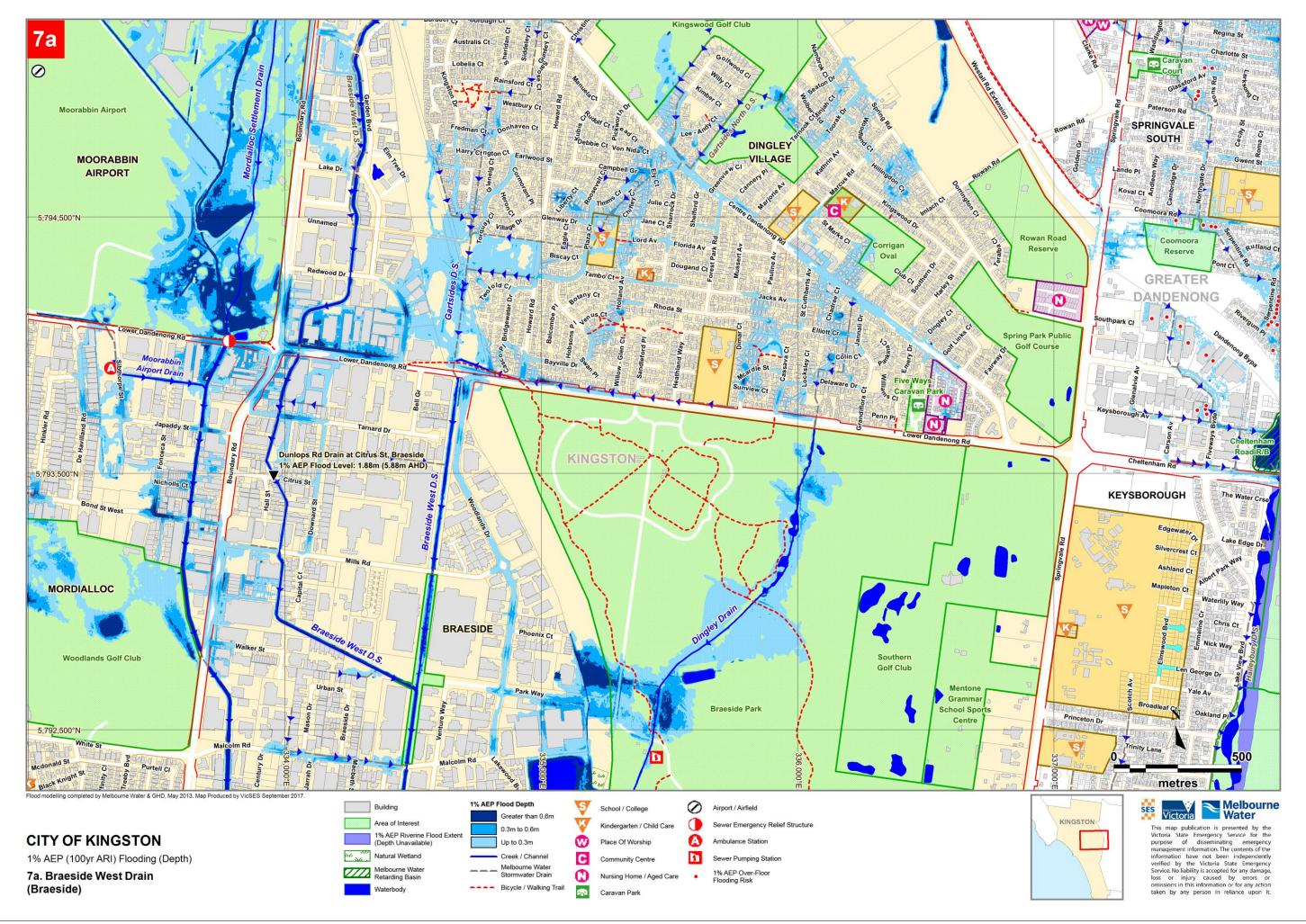


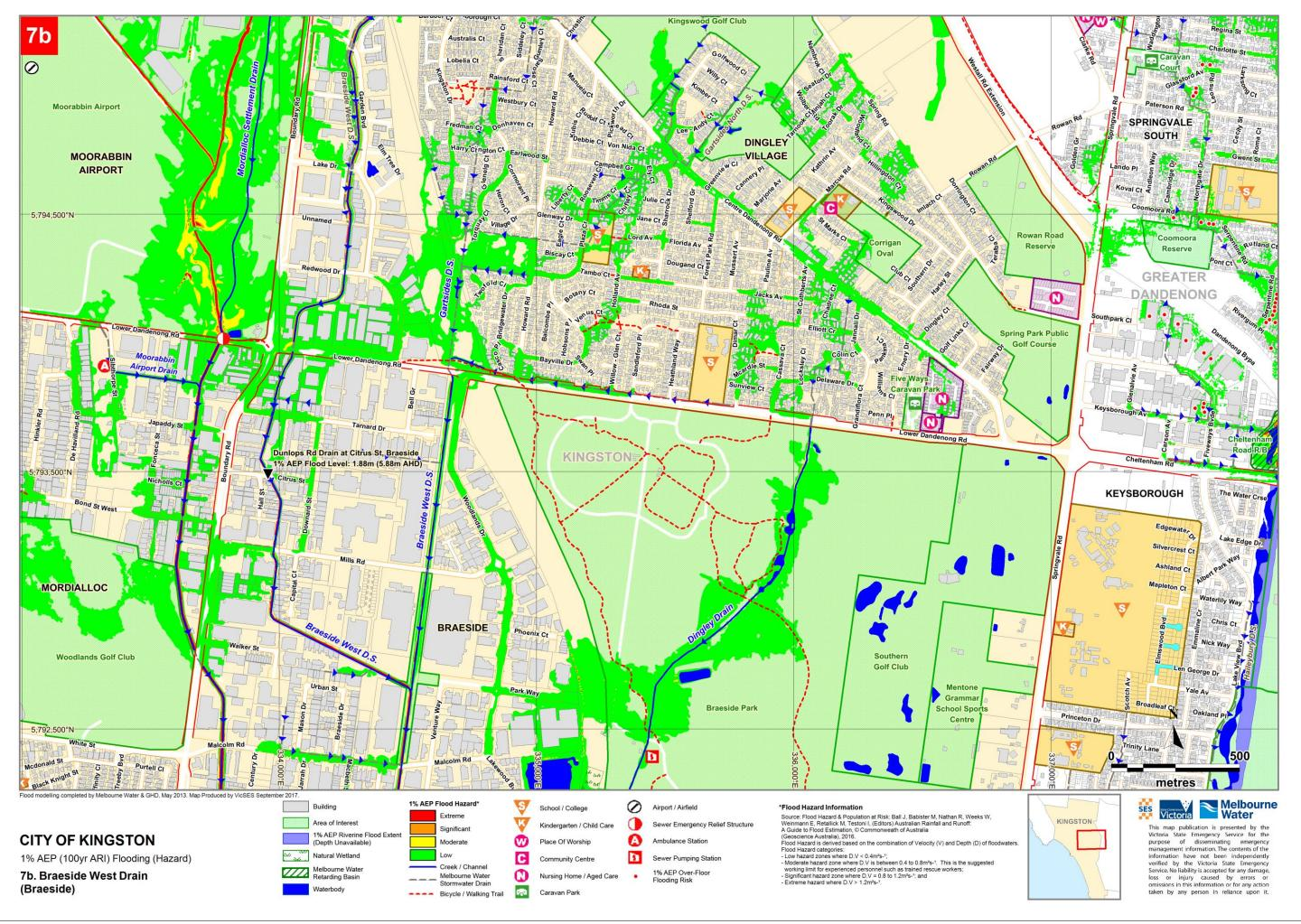


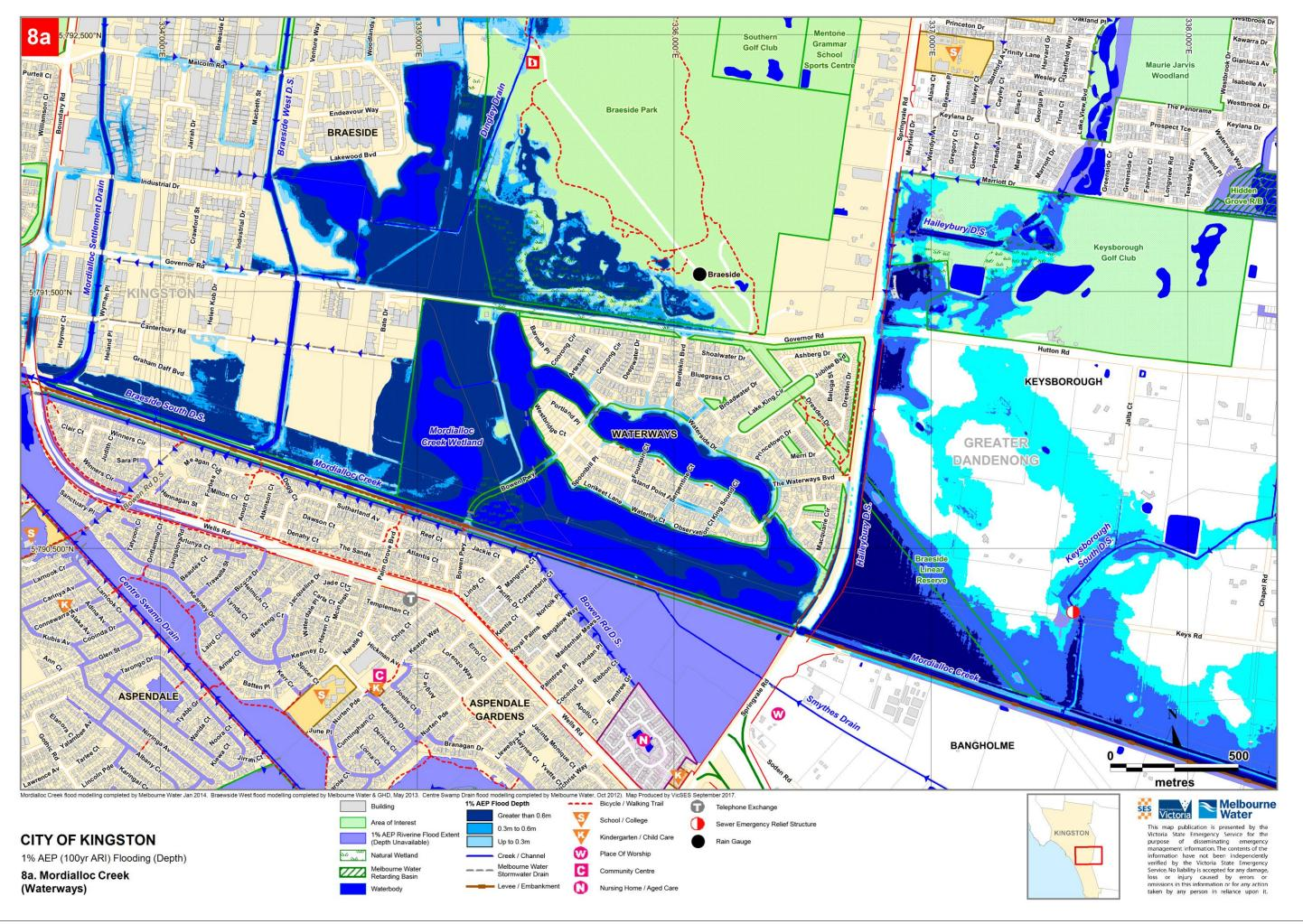


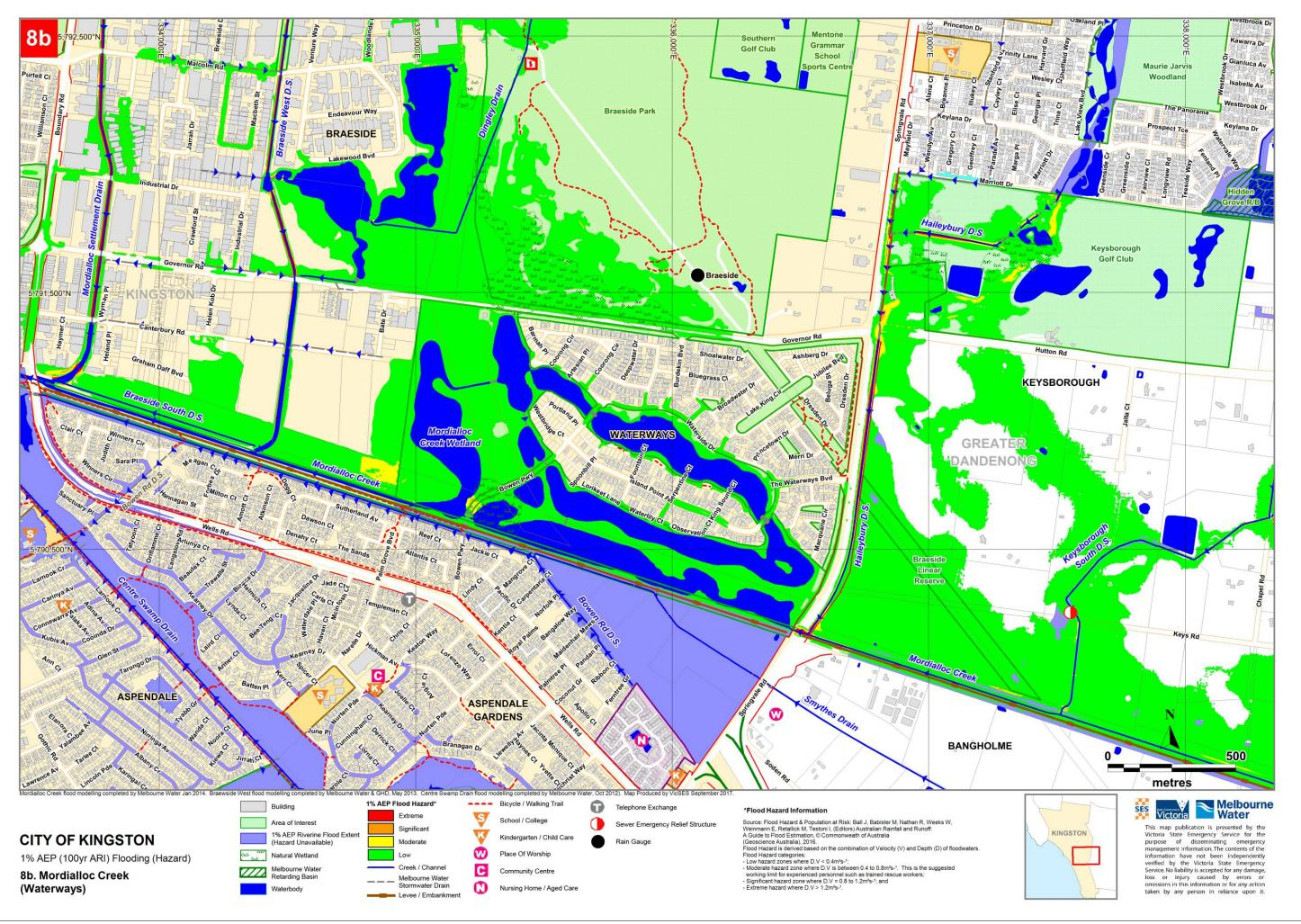


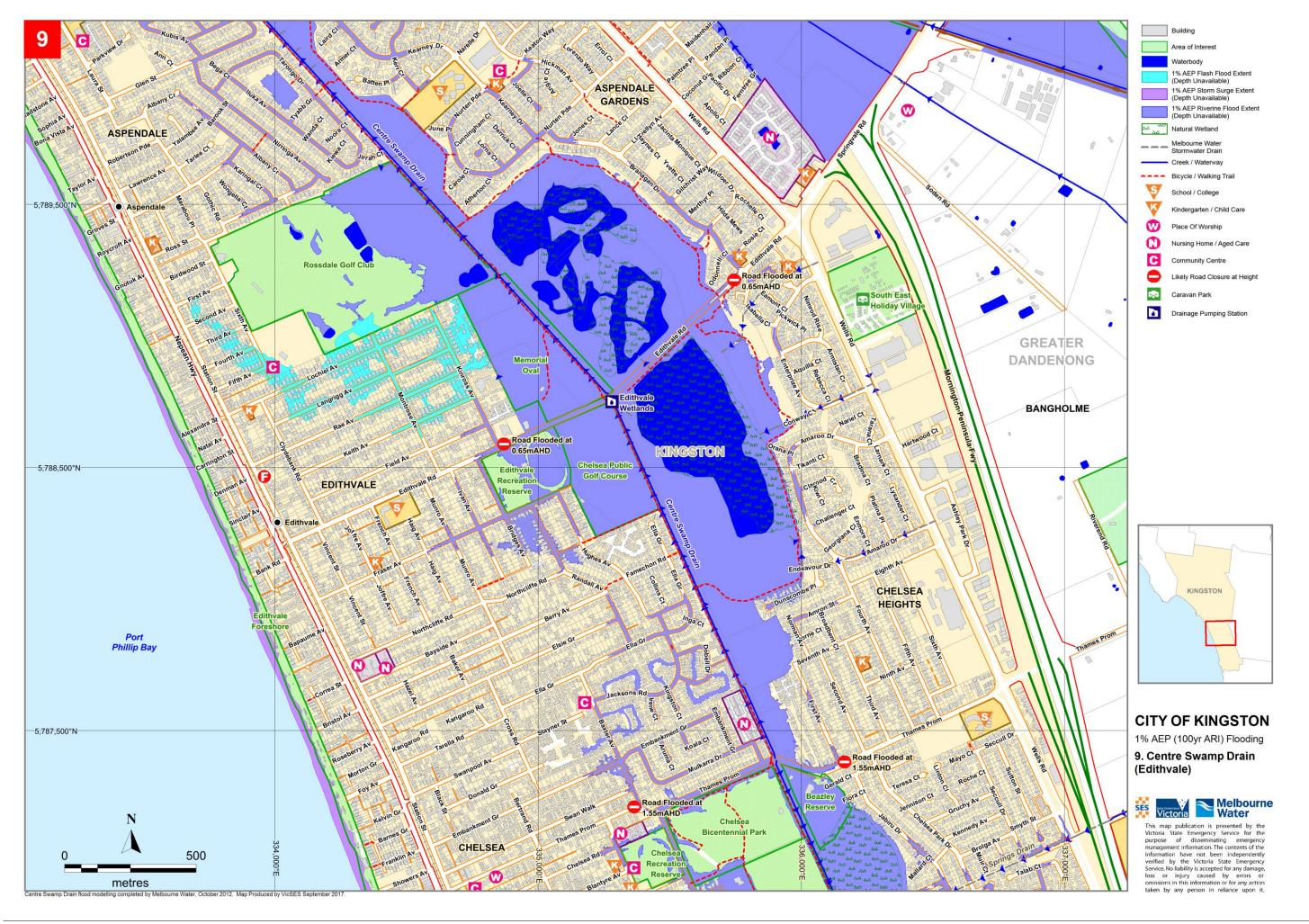


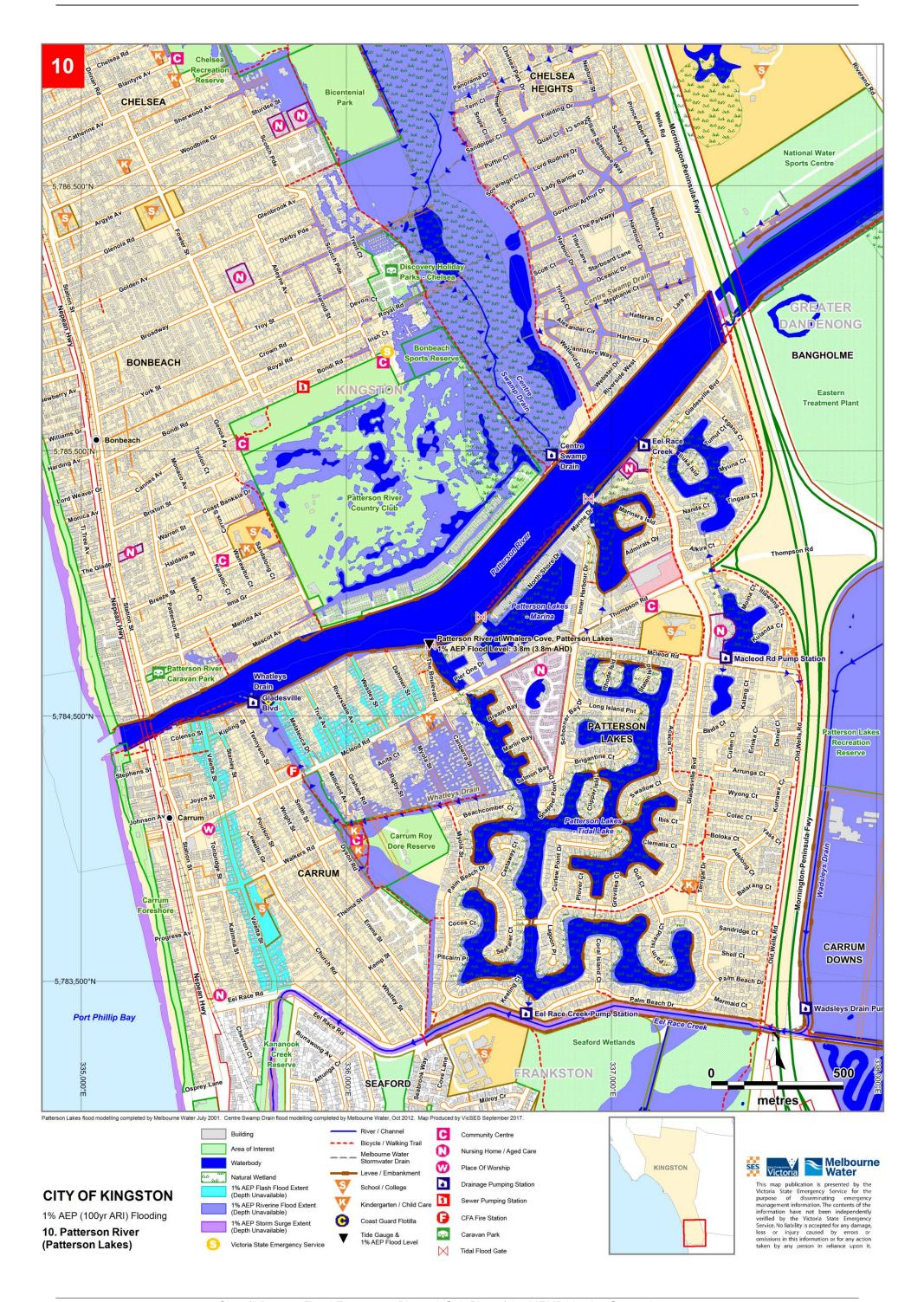












APPENDIX G - CATCHMENT SCHEMATICS

Schematics detailing the drainage catchments relevant for this municipality have been included in this Appendix. Each Schematic outlines the drainage system comprising of rivers, creeks or stormwater drains contained within one of the major catchments in the Port Phillip & Westernport Region.

Within each Schematic, there are details useful to flood response such as those relating to gauges, towns, rivers, creeks, drains and reservoirs. Historical facts and figures may also be shown.

The schematics also detail the response boundaries for SES Units and local government, and provide a reference link to the corresponding Municipal Flood Emergency Plan.

Details within these Catchment Schematics reflect those contained within either other sections of this Municipal Flood Emergency Plan or refer to other Municipal Flood Emergency Plans. These details have been filtered to contain only key facts. For more information on a gauge, drainage system or town consult the corresponding Flood Emergency Plan

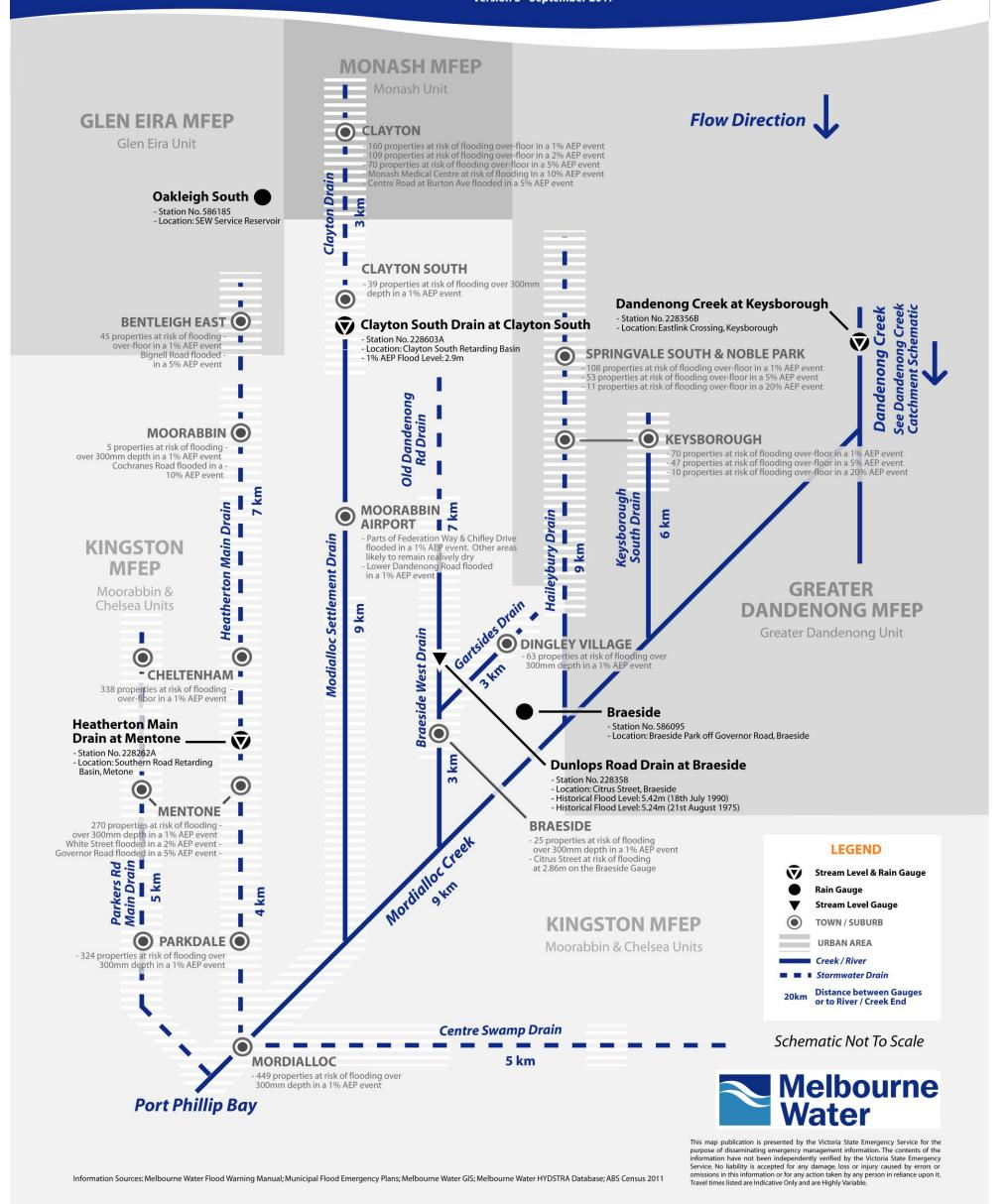
Note that not all waterways or drains are included in the schematics, only those that are likely to contribute to flooding further on along the drainage system. Note also the flow direction; the schematics either flow from the top of the page to the bottom, or vice versa.

City of Kingston Flood Emergency Plan – A Sub-Plan of the MEMP Version September 2017



Mordialloc Creek Catchment Schematic

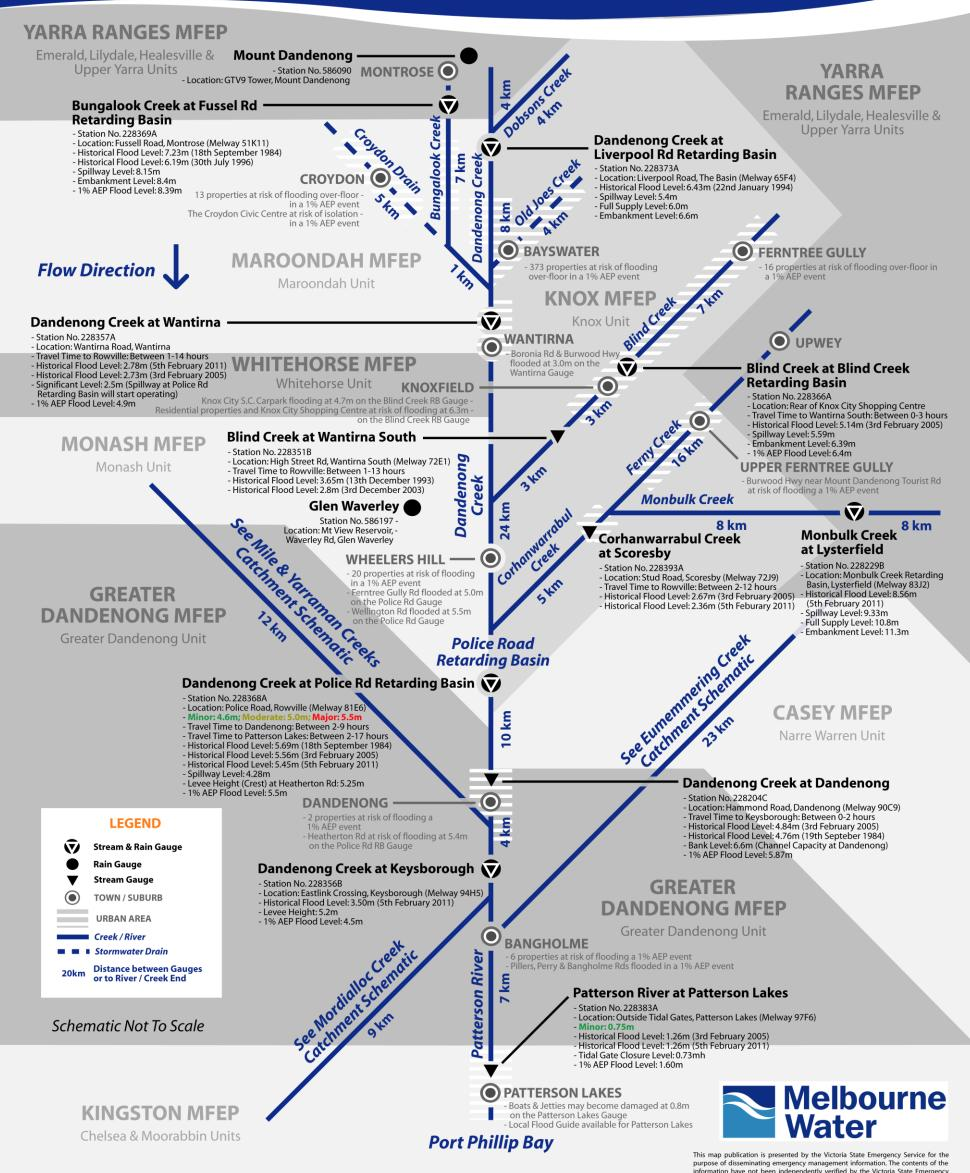
Version 3 - September 2017





Dandenong Creek Catchment Schematic

Version 3 - September 2017



 $Information \, Sources: \, Melbourne \, Water \, Flood \, Warning \, Manual; \, Municipal \, Flood \, Emergency \, Plans; \, Melbourne \, Water \, GIS; \, Melbourne \, Water \, HYDSTRA \, Database; \, ABS \, Census \, 2011 \, Census \, Cen$

This map publication is presented by the Victoria State Emergency Service for the purpose of disseminating emergency management information. The contents of the information have not been independently verified by the Victoria State Emergency Service. No liability is accepted for any damage, loss or injury caused by errors or omissions in this information or for any action taken by any person in reliance upon it. Travel times listed are Indicative Only and are Highly Variable.